FOR SCHOOL DISTRICT REORGANIZATION IN NEW YORK STATE


REVISED



The University of the State of New York

The State Education Department

Albany, 1958



FOR SCHOOL DISTRICT REORGANIZATION IN NEW YORK STATE

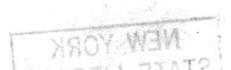
REVISED



The University of the State of New York

The State Education Department

Albany, 1958



THE UNIVERSITY OF THE STATE OF NEW YORK

Regents of the University With years when terms expire

1969	JOHN F. BROSNAN, A. M., LL. B., J. D., LL. D., D. C. L.,	
	D. C. S., Pd. D., Chancellor	New York
1968	EDGAR W. COUPER, A. B., LL. D., Vice Chancellor • • • •	Binghamton
1963	Mrs. Caroline Werner Gannett, LL. D., L. H. D., D. H. $$ -	Rochester
1961	Dominick F. Maurillo, A. B., M. D., LL. D	Brooklyn
1964	Alexander J. Allan, Jr., LL. D., Litt. D	Troy
1967	Thad L. Collum, C. E	Syracuse
1966	George L. Hubbell, Jr., A. B., LL. B., LL. D	Garden City
1971	T. Norman Hurd, B. S., Ph. D	Ithaca
1960	CHARLES W. MILLARD, JR., A. B	Buffalo
1965	Chester H. Lang, A. B., LL. D	Schenectady
1970	EVERETT J. PENNY, B. C. S	White Plains
1959	Carl H. Pforzheimer, Jr., A. B., M. B. A	Purchase
1962	EDWARD M. M. WARBURG, B. S., L. H. D	New York


President of the University and Commissioner of Education JAMES E. ALLEN, JR., Ed. M., Ed. D., LL. D., Litt. D., Pd. D., L. H. D.

Deputy Commissioner of Education EWALD B. NYQUIST, B. S., LL. D., Pd. D.

Associate Commissioner for Elementary, Secondary and Adult Education Walter Crewson, M. S.

Assistant Commissioner for School Finance and Administrative Services ARTHUR W. SCHMIDT, A. M., Ph. D.

Chief, Bureau of Rural Administrative Services Francis E. Griffin, A. M.





ADVISORY COMMITTEE ON THE MASTER PLAN FOR SCHOOL DISTRICT REORGANIZATION

EDWARD A. BURKE, Supervising Principal South Kortright Central School

DONALD V. BUTTENHEIM, President Bedford Central School Board Past President, New York State Citizens Committee for the Public Schools, Inc.

J. C. Corwith, Past President Council on Rural Education President, Cooperative Grange League Federation Exchange, Inc. Water Mill

Jane F. Cobb (Mrs. William H.)
First Vice President
New York State Congress of Parents
and Teachers, Inc.
West Sand Lake

HAROLD W. FORBES Supervising Principal Whitesboro Central School

E. S. FOSTER
Executive Secretary
New York State Farm Bureau
Federation, Inc.
Past President, Council on
Rural Education
Ithaca

JOHN W. HARROLD
District Superintendent of Schools,
District 2, Clinton County
Ellenburg Depot

VERNON M. HYATT
Supervising Principal
Seneca-Gorham-Potter Central
School District
Past President, Central School
Principals Association
Gorham

HAROLD MONSON
Superintendent of Schools
Newburgh

ROBERT E. MURRAY Superintendent of Schools Schenectady

WALTER M. ORMSBY
District Superintendent of Schools,
District 2, Suffolk County
Patchogue

CAROLINE P. PERRY
Retired District Superintendent
of Schools, District 2,
Washington County
Eagle Bridge

MILTON V. PULLEN
District Principal
Greece Central School District
Rochester

EDWIN J. ROGERS
Chairman, Central School Boards
Committee for Educational Research
President, Board of Education
Sidney

LELAND D. SMITH, Master New York State Grange Brasher Falls

LYNDON H. STROUGH Superintendent of Schools Rome

J. B. Ward, Sales Manager Corning Glass Works Member, Board of Education, Corning Immediate Past President, New York State Committee for the Public Schools, Inc. Corning

LAWS OF NEW YORK-By Authority

CHAPTER 723

AN ACT to amend the education law, in relation to the Master Plan For School District Reorganization and making an appropriation therefor

Became a law April 18, 1956, with the approval of the Governor. Passed, by a majority vote, three-fifths being present

The People of the State of New York, represented in Senate and Assembly, do enact as follows:

Section 1. Article seven of the education law is hereby amended by adding thereto a new section, to be section three hundred fourteen, to read as follows:

§ 314. Master Plan For School District Reorganization. The commissioner of education is hereby authorized to continue the investigations, study and review carried on by the joint legislative committee on the state education system in order to bring up to date the Master Plan For School District Reorganization (legislative document number twentyfive of nineteen hundred forty-seven); to make such studies and surveys as are necessary to review periodically and maintain such plan currently; to hold hearings in relation to affected areas for the purpose of eliciting the expression of opinion, cooperation and assistance of the inhabitants of such areas; and to make recommendations for school district reorganization so as to assure the most efficient and economical provision of educational facilities for such areas. Such recommendations shall be principally directed toward the reorganization of areas in and around the city school districts of cities having less than one hundred twenty-five thousand inhabitants, the reorganization of the remaining common and union free school districts not included in such urban and suburban areas and the reorganization of the smaller central school districts. The commissioner of education is hereby authorized, further, to amend such master plan as established by such joint legislative committee on the basis of his investigations, study and review, by orders made by him and entered in his office. Nothing herein contained shall delay, or interfere with, the exercise of the powers of the commissioner of education vested in him by articles thirty-seven or forty or sections fifteen hundred twenty-four, fifteen hundred twenty-five or fifteen hundred twenty-six of the education law.

EXPLANATION—Matter italicized is new; matter in brackets [] is old law to be omitted.

BRIEF HISTORY

Reorganization of school districts has been a continuing process since 1812, at which time the State of New York was divided into school districts. As the State developed and population grew, additional school districts were formed. At the same time, adjustments were made in the existing districts to the end that it was rather hard to determine the exact number of districts existing on any given date. By 1845 it was estimated that there were about 11,000 school districts.

Even at this early date it was recognized that in order to provide better educational opportunities, school districts should be reorganized. The Free School Act of 1851 and the Union Free School Act of 1853 provided impetus for reorganization of districts and enrichment of the school program. From this date on the number of districts gradually decreased.

The Legislature recognized the necessity of providing more rapid reorganization, and as a result the Central Rural School Act was passed in 1914. This act had very little effect on combining school districts.

In 1919 the Legislature went all the way in reorganization of school districts by establishing township school districts in place of the existing common schools. This proved so unpopular that the following year the Township Act was repealed.

Following the repeal of the Township Act, the Committee of 21 was organized. As a result of its studies, the so-called Cole-Rice Act was passed amending the State aid laws. Under the Cole-Rice Act additional State aid was granted to central schools. From that time on the number of central school districts increased very rapidly.

For the first few years the number of districts brought into any centralization were few in number, so as a result many of these early centralizations were small.

In 1938 the Board of Regents made an inquiry into the cost and character of education. Among other things, the Inquiry recommended that no new central district be formed with less than 600 pupils in average daily attendance and proposed a minimum of 1,200 where possible. It did not set up any definite plan of reorganization.

In 1942 the Joint Legislative Committee on the State Education System began the task of creating a Master Plan for School District Reorganization. This plan, completed in 1947, was not compulsory, but it did provide a pattern for laying out central schools and reorganizing the State system generally.

Growth and Development of Central Schools

The first central school was organized in 1914. There was no financial incentive granted to districts desiring to reorganize and nothing more

TABLE I
Central District Trends
1914-1957

-			AVERAG	E PER CENTRAL	DISTRICT		DISTRICTS DISSOLVED	CUMULATIVE GRAND TOTAL
SCHOOL YEAR	CENTRAL FOR DISTRICTS DISTR	NUMBER FORMER DISTRICTS INCLUDED	FORMER DISTRICTS	PUPILS	TRUE VALUATION IN MILLIONS	CUMULATIVE NO. FORMER DISTRICTS	AND TERRI- TORY AN- NEXED TO CENT. DIST.	OF FORMER DISTRICTS INC. IN CENT. DISTS.
1914-15	la.	5	5.0			5	0	5
1924-25	3	11	3.6	335	\$ 2.2	16	0	16
1925-26	20	91	4.5	235	1.8	107	0	107
1926-27	12	79	6.5	217	1.4	186	1	187
1927-28	13	67	5.1	193	.6	253	3	257
1928-29	17	136	8.0	298	1.6	389	4	397
1929-30	20	169	8.4	545	1.7	558	5	571
1930-31	52	659	12.6	422	1.7	1,217	18	1,248
1931-32	3	41	13.6	481	1.9	1,258	29	1,318
1932-33	2	24	12.0	400	2.1	1,282	13	1,355
1933-34	6	81	13.3	379	2.4	1,363	6	1,442
1934-35	11	143	13.0	490	2.9	1,506	13	1,598
1935-36	24	339	14.2	524	1.8	1,845	18	1,955
1936-37	15	261	17.4	633	3.3	2,106	19	2,235
1937-38	27	420	15.5	530	2.7	2,526	38	2,693
1938-39	43	692	16.1	599	3.9	3,218	54	3,439
1939-40 ^b						3,218	41	3,460
1940-41	14	203	14.5	709	3.9	3,421	31	3,714
1941-42	12	191	15.9	534	2.4	3,612	86	3,991
1942-43	3	73	24.3	727	3.7	3,685	49	4,113

6

7	

1943-44	13	284	21.8	776	5.2	3,969	63	4,460
1944-45	10	232	23.2	741	6.7	4,201	54	4,746
1945-46	14	222	15.9	792	7.0	4,423	53	5,021
1946-47	9	147	16.3	750	10.8	4,570	53	5,221
1947-48	14	196	14.0	735	7.3	4,766	74	5,491
1948-49	24	412	17.2	1,036	6.7	5,178	45	5,948
1949-50	29	505	17.4	1,110	8.5	5,683	45	6,498
1950-51	15°	212	14.1	1,279	11.7	5,895	50	6,760
1951-52	5	139	27.8	1,726	14.3	6,034	51	6,950
1952-53	14	238	17.0	1,447	15.9	6,272	40	7,228
1953-54	22°	287	15.7	1,531	13.8	6,559	80	7,595
1954-55	14	229	16.4	1,611	15.5	6,788	71	7,895
1955-56	13º	129	9.9	1,833	41.2d	6,917	41	8,065
1956-57	9	100	11.0	1,889	41.8 ^d	7,017	95	8,260
TOTALS	503°	7,017				7,017	1,243	8,260

^a Youngsville received State aid for the first time January 1931.
^b No central districts organized 1939-1940.
^c Includes New Central School District(s) laid out to include existing central school district(s).

d Based on new full valuations.

^o There are 497 operating Central Districts.

was done for a period of 10 years, or until the Cole-Rice Act was passed in 1925. From that time on centralization has gone forward at a rapid pace, so today (1958) more than 90 percent of the rural area has been centralized. Table I shows the number of districts centralized during the period of 1914 to 1957.

It should be noted that the early centralizations, as a rule, were small but the central school movement represented one of the outstanding accomplishments for better education to the rural children.

The recommendations of the Regents' Inquiry had an effect on the size of the districts laid out, but it was not until the Joint Legislative Committee on the State Education System began its study was there a decided increase in the size of the central districts.

Heald Commission Recommendations

By chapter 143 of the Laws of 1954, amended by chapter 6 of the Laws of 1955, a Temporary Commission on Educational Finances was set up. Known as the Heald Commission since its chairman was Henry T. Heald, chancellor of New York University, this commission gave consideration to school district reorganization. In one of its first pronouncements it said, "The soundest long-range means for overcoming many of the inadequacies of schools and lack of ability to support schools locally is the strengthening of the school district itself." The commission reaffirmed the recommendations of the Regents' Inquiry as follows: "The absolute lower limit of 600 pupils and the minimum goal of 1,200 pupils in average daily attendance, as far as cost efficiency is concerned, continue to be sound."

The Heald Commission made two recommendations:

- 1. "The Legislature continue to encourage the formation of central districts and enlarged city school districts and that it take steps immediately to foster the combination of small-area and small-enrollment central districts."
- 2. "The State Education Department be authorized and directed to bring the 'Master Plan' up to date upon due notice and opportunity for a hearing by any school district affected by proposed changes. It is further recommended that the Legislature appropriate sufficient funds to the Department for this purpose in order to have the revised 'Master Plan' ready as soon as possible. Provisions also should be made for keeping up to date the revised plan."

City Central Schools and Enlarged City School Disricts

Chapter 610 of the Laws of 1950 authorized the formation of central school districts in cities of less than 10,000.

Chapter 810 of the Laws of 1952 authorized cities with less than 125,000 to enlarge their city school district boundaries without affecting

the municipal boundaries. As a result of these two statutes, all the cities of less than 10,000 population, seven in number, have been organized as city central school districts. Of the other cities of less than 125,000 population, 16 have formed enlarged city school districts.

REORGANIZATION OF MASTER PLAN

By chapter 723 of the Laws of 1956 the Commissioner of Education was authorized and directed to bring the 1947 Master Plan for School District Reorganization up to date and keep up to date the revised plan.

The Commissioner of Education appointed an Advisory Committee of 17 to work with Mr. Arvie Eldred and a staff on this project.

The 1,465 districts still in existence are classified as follows:

Cities	55
Villages under superintendent	
Central schools, including city and	
village centrals and central high schools	500
Union free schools	
Common schools	688

Under chapter 723 of the Laws of 1956 it was stated, "Such recommendations shall be principally directed toward the reorganization of areas in and around the city school districts of cities having less than one hundred twenty-five thousand inhabitants, the reorganization of the remaining common and union free school districts not included in such urban and suburban areas and the reorganization of the smaller central school districts."

GUIDE TO SCHOOL DISTRICT REORGANIZATION

The staff and Advisory Committee sought expert advice from many fields in drawing up a Guide for revision of the Master Plan. This Guide has been printed in a separate document and should at all times be used in connection with the Revised Master Plan. The following is a summary of the Guide used in formulating the revision:

DEFINITIONS AND CHARACTERISTICS OF SCHOOL DISTRICTS

A school district is a unit of local government established to carry out the State's constitutional responsibility to provide adequate educational opportunities for the children residing within the district.

A school attendance unit is a locally defined area within which children attend a particular school building. A school district may embrace one or more attendance units.

Contracting districts form a portion of the attendance units of other functioning school districts.

OBJECTIVES OF SCHOOL DISTRICT REORGANIZATION

In effect every school district has the responsibility by law to provide secondary schooling for its children. Therefore, the basic objective of school district reorganization is to secure the formation of school districts in all areas of the State which contain within their respective boundaries one or more elementary attendance units with at least one adequate secondary, grades 7-12, program. Each of these districts must be so constituted as to realize the full potential of the community concerned in providing for the education of its children. In each instance the district machinery should secure the fullest possible equalization of educational opportunity for the youth of the rural community.

FACTORS OF CONSIDERATION IN FORMULATION OF SCHOOL DISTRICTS

The factors which determine the size of a school district are:

- The size of the various attendance units necessary to achieve a minimum foundation program and, if possible, curriculum enrichment programs at reasonable cost
- 2. The ability of a given area to provide an adequate base of financial support
- 3. The community of interest and ability of the area concerned to provide the local lay interest and leadership necessary
- 4. Proper consideration for efficient and economical use of specialized and administrative personnel
- 5. The sparsity of pupil population and the transportation possibilities within a given geographic area

These factors cannot be applied with equal effect and results in all areas of the State.

EFFICIENT UTILIZATION OF STAFF

Enlargement of school attendance units at least up to the optimums suggested makes possible more efficient utilization of teacher time and talents.

BASIC MINIMUMS

Every school district in the State should provide the acceptable minimum foundation program prescribed by the Legislature and Board of Regents, from the kindergarten level through the 12th grade. This means that each district must have at least one elementary (K-6) and one secondary (7-12) attendance unit.

ELEMENTARY MINIMUM AND OPTIMUM

The minimum acceptable elementary attendance unit should be of sufficient size to provide solid units of each grade with an enrollment of from 20 to 30 pupils. This means from 140 to 210 pupils per K-6 elementary school. An optimum of from 420 to 630 pupils in grades K-6 should be sought wherever possible to achieve the economical use of both specialized personnel and specialized building facilities.

SECONDARY MINIMUM

The minimum size of a school district is determined by the secondary enrollment. In areas where both sparsity of population and the difficulty of pupil transportation combine to govern the situation, the minimum combined junior-senior high school enrollment (7-12) should be not less than 500 pupils. Any smaller enrollment must result in a severely limited program or extremely excessive cost.

SECONDARY OPTIMUM

A careful review of the studies and data available indicates that the possibility of providing an adequate secondary educational program, a qualified staff of subject specialists, a suitable physical plant and sufficient financial resources all at a reasonable cost to the taxpayer exists only in a school with a secondary enrollment of more than 500 students. These same studies indicate that separate junior and senior high schools are preferable to a combined high school and that an adequate program and staff can most successfully and economically be provided for a separate junior and senior high school of 700 or more pupils each.

The number of pupils in the high school is of great importance in the selection and utilization of staff members. Since the number and size of classes are directly affected by the size of the school, it is possible in the school with adequate enrollment to schedule classes in particular fields to attract and hold teachers with special abilities. In the larger school, in the field of English, for example, it is possible to employ teachers who are specialists in journalism, dramatics and public speaking. Teachers with special interests in particular branches can be hired to teach specific classes in science, mathematics, business and foreign language.

In the school with limited enrollment, it is necessary for teachers to handle classes in two, three or four areas. A teacher may have a special interest in only one area and may have inadequate preparation to do a good teaching job in some of the classes to which he may be assigned. According to the best judgment of specialists in these areas, it requires a minimum pupil enrollment of at least 700 in grades 10, 11 and 12 to provide a diversified program and staff of competent teachers.

The modern secondary school, which must provide for the instruction of the bright pupil as well as the average and below average in ability, requires a competent staff in both the required and elective subjects. Where there are multiple classes of subjects, it is possible to group the especially bright pupils and provide a program which may be either accelerated in time or broadened greatly in terms of content so that their capabilities may be developed.

VOCATIONAL EDUCATION

There is an increasing demand for secondary vocational and technical education in New York State. Unless this demand is to be met entirely on a State level (which is not recommended) consideration must be given to the formation of school districts having enrollments approaching 1,400 and more in a senior high school attendance unit. These programs are expensive in terms of equipment and personnel and limited in terms of the number of pupils enrolled in a given area of instruction. Experience in New York State has shown that few senior high schools of under 700 enrollment can successfully offer the various types of vocational education. To achieve a reasonable optimum of vocational offerings an enrollment of 1,400 pupils in senior high school attendance unit is required.

TRANSPORTATION—A KEY CONSIDERATION

The transportation of pupils to the school they attend is a key auxiliary service to be considered when reorganizing school districts. It is possible in sufficiently populated areas to locate modern size school buildings within walking distances of the homes of the pupils. However, in order to obtain satisfactory school enrollments in the less populated areas, it is necessary to include pupils who live at greater than walking distances from the school buildings.

BASIC TRANSPORTATION FACTORS

There are four interrelated factors which need to be considered in planning for the transportation of pupils: first, the operating speed of the vehicle used; second, the number of stops required to pick up the pupils; third, the time the pupils reasonably may be expected to spend going to school; fourth, the distance needed to be traveled to bring the pupils to the school.

It is quite generally agreed that the maximum time pupils should be required to spend traveling on a bus is approximately one hour although it is often necessary to exceed this maximum in cases of single families living in isolated parts of the school district. The optimum maximum time range for a pupil to be riding on a bus is between 35 and 45 minutes.

There seems to be no fixed standard for the distance a pupil reasonably should be expected to travel. Instead, a reasonable distance is usually determined from an acceptable time limit. A simple formula for use under average transportation conditions is as follows:

TRANSPORTATION FORMULA

Time in minutes equals twice the number of miles traveled plus one minute for each pupil stop. (Example: A bus trip 12 miles long after the first pupil stop with 15 pupil stops to the end of the route would require 39 minutes.)

When the speed of the vehicle and the number of pupil stops are converted into time, it can be seen that the maximum acceptable distance for a pupil to be transported is determined by the acceptable time limit a pupil should be expected to spend traveling to school.

REDUCING PUPIL TIME ON BUSES

There are various means by which the time a pupil may be required to spend on a bus may be decreased. Among these are the establishment of definite bus stops, the use of various size buses to meet particular situations and consideration of separate secondary and elementary patterns.

SUMMARY

With the use of A Guide to School District Reorganization, each of the three areas recommended for reorganization by the statutes were studied and recommendations made.

Areas around Cities of Less than 125,000

Of the 62 cities, 6 have a population in excess of 125,000 and 7 have a population of less than 10,000. Therefore, 49 cities were subjected to study for enlarged city school districts. Sixteen of these cities had already taken in contiguous territory and therefore had become enlarged city school districts. There are 23 city school districts which have contiguous outlying territory that should be annexed. These 23 districts may become enlarged city school districts under the Revised Master Plan.

Village Superintendencies (Independent Union Free Schools)

There are 112 such districts. Of this number, 42 have already centralized and retained their superintendency status. The study shows that there are still 23 existing union free schools under superintendents that should centralize by taking in contiguous territory.

Central Schools

The 500 central schools are classified as follows:

City central	7
Village central	
Central high school	
High school K-12	
Elementary K-6	
K-9	

The latest study shows that many of these central schools are small as appears on the following table:

TABLE II

AVERACE	NUMBER OF
DAILY ATTENDANCE	DISTRICTS
Less than 200	13
Less than 300	39
Less than 400	78
Less than 500	120
Less than 600	156
Less than 700	190
Less than 800	236
Less than 900	272
Less than 1,000	308

In regard to these districts, population trends were studied, true valuation per pupil was considered, and the problem of sparsity, which involves the matter of transportation, was reviewed. For the present it would not seem feasible to recommend reorganization or combination of all of these districts. However, the Revised Master Plan suggests that 111 of these districts be either combined or consolidated with city districts or union free school districts under a superintendent.

Union Free Schools

Of the 152 union free schools, 70 have grades K-12, 66 have grades K-6, 13 have grades K-9 and 3 are contract. The Revised Master Plan provides that all of these districts, except 30, be annexed to existing districts, or become part of a proposed central school district. Of the 30 districts, 2 are in the Upstate Area and 28 are in the Metropolitan Area. Three of the districts in the Metropolitan Area are isolated island districts in Suffolk County and for the present should retain their status. One district in Clinton County should retain its present status for the time being because it is largely supported by a special foundation. All the other districts are in rapidly growing areas and until more reliable population trends are available, should retain their present status.

Common Schools

There are 688 common school districts, of which 229 operate schools for their elementary children and contract with other districts for their secondary children. There are 459 common districts which do not operate schools and contract with other districts for the education of all of their children.

The Revised Reorganization Plan suggests that all these districts be annexed to the districts which now are receiving their children, or be combined with proposed districts.

Purpose of Reorganization Plan

The Plan outlined herein is designed as a blueprint to guide the State Education Department and the people in the communities in their desire to effect more efficient and more economical schools. It is not compulsory.

The citizens in the 9,000 districts of the State have, by their own choice, desired to have a better school reorganization. It is the belief that as the citizens of these districts study their school problems, this blueprint will be of help to them in reaching a satisfactory solution to the end that the children in their areas will be given the best educational opportunity for the future.

EXPLANATORY NOTES

- 1. Abbreviations used
 - 1CS-Independent Central School District
 - CHS—Central High School District
 - IUF-Independent Union Free School District
 - CS—Central School District
 - UF-Union Free School District
 - C-Common School District
- 2. "School Referred to"—This is the popular or local name for the school district. There is often more than one name. The one selected is that used by the Bureau of Rural Administrative Services and/or the Bureau of Publications in the State Education Department.
- 3. "Date Effective"—Chapter 637 of the Laws of 1944 changed the order of laying out and designating a central school district, such change to become effective April 7, 1944. After that date, for central school districts, the "date effective" is the same date as the "date of meeting."
- 4. Boundary alterations are omitted except where an entire district is involved.

SCHOOL DISTRICTS

OF

ALBANY COUNTY

All boundary lines and school district numbers refer to existing conditions as of July 1, 1957.

Supervisory

District

Towns

- 1 Bethlehem, Colonie, Guilderland
- 2 Berne, Coeymans, Knox, New Scotland, Rensselaerville, Westerlo

CITY SCHOOL DISTRICT

ALBANY, CITY OF

CENTRAL SCHOOL DISTRICT

BERNE SCHOOL DISTRICT No. 1

Address: Berne

Supervisory District No. 2

County: Albany

School Referred to: BERNE-KNOX CENTRAL SCHOOL

Date of Meeting: December 10, 1930 Date of Designation: December 29, 1930 Began Operating: School Year 1931-32

Vote: 260 For-86 Against-0 Blank or Void

Designation: Central School District No. 1 of the Towns of Berne, Knox,

New Scotland, Westerlo, Albany County; Middleburg,

Wright, Schoharie County

The original Central School District embraced the following school districts:

_				Date
Dis	trict	Town	County	Effective
C	1	Berne	Albany	12-29-30
		Knox	Albany	
C	2	Berne	Albany	12-29-30
_		Knox	Albany	
C	4	Berne	Albany	12-29-30
-		Knox	Albany	
Ĉ	6	Berne	Albany	12-29-30
0000000	7	Berne	Albany	12-29-30
Č	8	Berne	Albany	12-29-30
C	10	Berne	Albany	12-29-30
Č	13	Berne	Albany	12-29-30
Č	14	Berne	Albany	12-29-30
Č	17	Berne	Albany	12-29-30
	18	Berne	Albany	12-29-30
C	15	Berne	Albany	12-29-30
		Knox	Albany	
		Middleburg	Schoharie	
C	_	Wright	Schoharie	
C	5	Berne	Albany	12-29-30
		New Scotland	Albany	

				Date
Dis	trict	Town	County	Effective
С	21	Berne	Albany	12-29-30
d	21	Westerlo	Albany	12 25-00
С	1	Knox	Albany	12-29-30
-	_	Berne	Albany	12 27 00
С	3	Knox	Albany	12-29-30
_		Berne	Albany	
C	6	Knox	Albany	12-29-30
C	7	Knox	Albany	12-29-30
C	8	Knox	Albany	12-29-30
			-	
Sch	iool di	stricts have been annexed as follows:		
C	4.	Westerlo	Albany	7-1-44
	6	Westerlo	Albany	7-1-44
C	7	Westerlo	Albany	7-1-44
C	9	Westerlo	Albany	7 - 1 - 44
C	10	Westerlo	Albany	7 - 1 - 44
C	18	Westerlo	Albany	7 - 1 - 44
C	11	Westerlo	Albany	7 - 1 - 44
		Berne	Albany	
C	19	Berne	Albany	9-30 -44
C	3	Berne	Albany	9-30-44
		Rensselaerville	Albany	
C	11	Berne	Albany	9-11-45
C	9	Berne	Albany	11-15-45
		Westerlo	Albany	
C	2	Knox	Albany	8-22-49
C	11	Knox	Albany	9-21-49
		Wright	Schoharie	
C	13	Knox	Albany	12-1-49
C	5	Knox	Albany	11-2-50
		Berne	Albany	
		New Scotland	Albany	
C	12	Knox	Albany	9-24-55

BETHLEHEM SCHOOL DISTRICT No. 6

Address: Delmar Supervisory District No. 1

County: Albany

a to the transfer of the country of

School Referred to: BETHLEHEM CENTRAL SCHOOL

Date of Meeting: April 25, 1930 Date of Designation: April 30, 1930 Began Operating: School Year 1930-31

Vote: 239 For-34 Against-0 Blank or Void

Designation: Central School District No. 6 of the Towns of Bethlehem,

New Scotland, Albany County

The original Central School District embraced the following school districts:

District	Town	County	Date Effective
District	1 Own	County	
UF 10	Bethlehem	Albany	4-30-30
C 6	Bethlehem	Albany	4-30-30
C 7	Bethlehem	Albany	4-30-30
C 8	Bethlehem	Albany	4-30-30
C 15	Bethlehem	Albany	4-30-30
C 9	Bethlehem	Albany	4-30-30
	New Scotland	Albany	

School districts have been annexed as follows:

С	2	New Scotland	Albany	8-3-42
C	6	New Scotland	Albany	8-3-42
C	13	New Scotland	Albany	8-3-42
		Bethlehem	Albany	
C	1	New Scotland	Albany	7 -5 -43
С	9	New Scotland	Albany	10-1-47

The Reorganization Plan provides for the addition of the following school district:

C 13 Bethlehem (Hurstville) Albany

COEYMANS SCHOOL DISTRICT No. 2

Address: Ravena

Supervisory District No. 2 County: Albany School Referred to: RAVENA-COEYMANS-SELKIRK CENTRAL

School Referred to: RAVENA-COEYMANS-SELKIRK CENTRAL SCHOOL

Date of Meeting: June 22, 1955 Date of Designation: May 19, 1955 Began Operating: School Year 1955-56

Vote: 1,134 For-927 Against-71 Blank or Void

Designation: Central School District No. 2 of the Towns of Coeymans,

New Scotland, Bethlehem, Albany County; New Baltimore,

Greene County

The original Central School District embraced the following school districts:

T.	<i>C</i> .	Date
I own	County	$\it Effective$
Coeymans	Albany	6-22-55
New Scotland	Albany	
New Baltimore	Greene	
Bethlehem	Albany	6-22-55
Coeymans	Albany	
New Scotland	Albany	
	New Scotland New Baltimore Bethlehem Coeymans	CoeymansAlbanyNew ScotlandAlbanyNew BaltimoreGreeneBethlehemAlbanyCoeymansAlbany

*Embraced the following school districts:

UF	1	Coeymans	Albany	6-21-49
UF	3	Coeymans	Albany	6-21-49
		New Baltimore	Greene	
UF	1	New Baltimore	Greene	6-21-49
C	4	Coeymans	Albany	6-21-49
C	7	Coeymans	Albany	6-21-49
C	8	Coeymans	Albany	6-21-49
C	10	Coeymans	Albany	6-21-49
C	11	Coeymans	Albany	6-21-49
C	12	Coeymans	Albany	6-21-49
		New Baltimore	Greene	
C	9	Coeymans	Albany	6-21-49
		New Scotland	Albany	
C	9	New Baltimore	Greene	6-21-49
Č	8	New Baltimore	Greene	6-21-49
_	_	Coeymans	Albany	

**Embraced the following school districts:

		Ų		
UF C	1 2	Bethlehem Bethlehem Coeymans	Albany Albany Albany	4-26-47 4-26-47
		Cocymans	11LDuny	

Dis	trict	Town	County	$egin{array}{c} Date \ Effective \end{array}$
C	3	Bethlehem	Albany	4-26-47
		Coeymans	Albany	
C	6	Coeymans	Albany	4-26-47
		Bethlehem	Albany	
		New Scotland	Albany	
C	16	New Scotland	Albany	4-26-47
		Coeymans	Albany	
C	5	New Scotland	Albany	4-26-47
		Bethlehem	Albany	
C	4.	Bethlehem	Albany	4-26-47
C	5	Bethlehem	Albany	4-26-47

spirate foods and

COLONIE SCHOOL DISTRICT No. 1

Address: Albany 5

Supervisory District No. 1

County: Albany

School Referred to: SOUTH COLONIE CENTRAL SCHOOL

Date of Meeting: February 5, 1949

Date of Designation: December 20, 1948
Began Operating: School Year 1949-50

Vote: 1,083 For-680 Against-2 Blank or Void

Designation: Central School District No. 1 of the Town of Colonie,

Albany County

The original Central School District embraced the following school districts.

Dist	rict	Town	County	Date Effective
UF	2	Colonie	Albany	2-5-49
UF	6	Colonie	Albany	2 - 5- 4 9
UF	19	Colonie	Albany	2-5-49
C	1	Colonie	Albany	2-5-49
C	20	Colonie	Albany	2-5-49
C	21	Colonie	Albany	2-5-49

School district has been annexed as follows:

C	3	Colonie	Albany	6-15-51
		Niskayuna	Schenectady	

INDEPENDENT UNION FREE SCHOOL DISTRICT

GREEN ISLAND SCHOOL DISTRICT No. 1 Address: Green Island Independent Village Superintendency County: Albany

GREEN ISLAND, VILLAGE OF

The Reorganization Plan provides for an enlarged city school district to embrace the following school districts:

Distr	ict	Town	County	$egin{array}{c} egin{array}{c} egin{array}{c} egin{array}{c} Effective \end{array} \end{array}$
Wat	ervlie	et, City of	Albany	
IUF	1	Green Island (Green Island	•	
		Village)	Albany	
\mathbf{C}	22	Colonie (Maplewood)	Albany	
\mathbf{C}	23	Colonie (Mansville)	Albany	

COLONIE SCHOOL DISTRICT No., 5

Address: Newtonville

Supervisory District No. 1

County: Albany

School Referred to: NORTH COLONIE CENTRAL SCHOOL

Date of Meeting: June 22, 1950
Date of Designation: June 6, 1950
Began Operating: School Year 1950-51

Vote: 1,486 For-1,318 Against-3 Blank or Void

Designation: Central School District No. 5 of the Town of Colonie,

Albany County

The original Central School District embraced the following school districts:

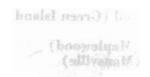
Dist	rict	Town	County	Date Effective
UF	11	Colonie	Albany	6-22-50
C	5	Colonie	Albany	6-22-50
C	7	Colonie	Albany	6-22-50
C	8	Colonie	Albany	6-22-50
C	10	Colonie	Albany	6-22-50
C	12	Colonie	Albany	6-22-50
C	13	Colonie	Albany	6-22-50
C	16	Colonie	Albany	6-22-50
C	17	Colonie	Albany	6-22-50
C	18	Colonie	Albany	6-22-50

School district has been annexed as follows:

C 24 Colonie Albany 11-15-56

The Reorganization Plan provides for the addition of the following school district:

C 15 Colonie (Menands) Albany



GUILDERLAND SCHOOL DISTRICT No. 2

Address: Guilderland Center

Supervisory District No. 1 County: Albany

School Referred to: GUILDERLAND CENTRAL SCHOOL

Date of Meeting: June 20, 1950 Date of Designation: May 24, 1950 Began Operating: School Year 1950-51

Vote: 1,302 For-703 Against-2 Blank or Void

Designation: Central School District No. 2 of the Towns of Guilderland,

Bethlehem, New Scotland, Albany County

The original Central School District embraced the following school districts:

				Date
Dist	trict	Town	County	$\it Effective$
UF	7	Guilderland	Albany	6-20-50
C	2	Guilderland	Albany	6-20-50
C	3	Guilderland	Albany	6-20-50
C	4.	Guilderland	Albany	6-20-50
C	6	Guilderland	Albany	6-20-50
C	9	Guilderland	Albany	6-20-50
C	11	Guilderland	Albany	6-20-50
C	13	Guilderland	Albany	6-20-50
C	14	Guilderland	Albany .	6-20-50
C	14	Bethlehem	Albany	6-20-50
		Guilderland	Albany	
		New Scotland	Albany	

School district has been annexed as follows:

C	4.	Knox	Albany	6-30-57

NEW SCOTLAND SCHOOL DISTRICT No. 3 Address: Voorheesville Supervisory District No. 2 County: Albany

School Referred to: VOORHEESVILLE CENTRAL SCHOOL Date of Meeting: June 27, 1941

Date of Designation: July 11, 1941 Began Operating: School Year 1941-42

Vote: 316 For-3 Against-3 Blank or Void

Designation: Central School District No. 3 of the Towns of New Scot-

land, Guilderland, Berne, Albany County

The original Central School District embraced the following school districts:

				Date
Dist	rict	Town	County	$\it Effective$
UF	10	New Scotland	Albany	7-11-41
C	4	New Scotland	Albany	7 - 11 - 41
C	7	New Scotland	Albany	7-11-41
C	8	New Scotland	Albany	7-11-41
C	12	New Scotland	Albany	7 - 11 - 41
C	11	New Scotland	Albany	7-11-41
		Guilderland	Albany	
C	15	New Scotland	Albany	7 - 11 - 41
		Berne	Albany	
C	5	Guilderland	Albany	7-11-41
C	10	Guilderland	Albany	7-11-41
Sch	ool di	istrict has been annexed as follows:		
C	8	Guilderland	Albany	7-29-57
_	_	New Scotland	Albany	

PROPOSED ENLARGED CITY SCHOOL DISTRICT

WATERVLIET, CITY OF

WATERVLIET, CITY OF

Address: Watervliet

County: Albany

Date

School Referred to:

Date of Meeting:

Date of Designation:

Began Operating:

Vote: For-

For— Against—

Against-- Blank or Void

Designation:

The Reorganization Plan provides for an enlarged city school district to embrace the following school districts:

Effective Town County District Albany Watervliet, City of Green Island (Green Island TUF 1 Village) Albany \mathbf{C} 22 Colonie (Maplewood) Albany 23 Colonie (Mansville) Albany

Note: The following common school districts have been left for inclusion in CS 1 Middleburg (Middleburg), Schoharie County:

11 Rensselaerville (Choese Hill) Albany
9 Rensselaerville (Cooksburg) Albany
Durham Greene
19 Rensselaerville (Potter Hollow) Albany
Durham Greene

SCHOOL DISTRICTS

OF

ALLEGANY COUNTY

All boundary lines and school district numbers refer to existing conditions as of July 1, 1957.

Supervisory District

Towns

- 1 Alma, Bolivar, Clarksville, Cuba, Friendship, Genesee, Independence, New Hudson, Rushford, Scio, Wellsville, Willing, Wirt
- 2 Alfred, Allen, Almond, Amity, Andover, Angelica, Belfast, Birdsall, Burns, Caneadea, Centerville, Granger, Grove, Hume, Ward, West Almond

ALFRED SCHOOL DISTRICT No. 1

Address: Alfred

Supervisory District No. 2

County: Allegany

School Referred to: ALFRED-ALMOND CENTRAL SCHOOL

Date of Meeting: September 12, 1938

Date of Designation: September 15, 1938

Began Operating: School Year 1939-40

Vote: 451 For-142 Against 2 Blank or Void

Designation: Central School District No. 1 of the Towns of Alfred, Al-

mond, West Almond, Ward, Allegany County; Hornells-

ville, Hartsville, Steuben County

The original Central School District embraced the following school districts:

				Date
Dist	rict	Temn	County	Effective
UF	3	Alfred	Allegany	9-15-38
UF	6	Almond	Allegany	9-15-38
		Hornellaville	Steulen	
C	1	Almond	Allegany	9-15-38
		Alfred	Allegany	
C	2	Alfred	Allegany	9.15.38
		Hartsville	Steuben	
(7	Alfred	Allegany	9-15-38
		Hartsville	Steuben	
C	6	Alfred	Allegany	9.15.38
		West Almond	Allegany	
		Ward	Allegany	
\mathbf{c}	2	Almond	Allegany	9-15-38
C	1	Almond	Allegany	9-15-38
		Alfred	Allegany	
		West Almond	Allegany	
C	8	Almond	Allegany	9-15-38
		West Almond	Allegany	
CCCC	1	Ward	Allegany	9-15-38
C	4	Ward	Allegany	9-15-38
C	8	Ward	Allegany	9-15-38
C	2	Ward	Allegany	9-15-38
-		West Almond	Allegany	0.15.00
C	3	Ward	Allegany	9-15-38
6'8		West Almond	Allegany	0.15.00
C	4	West Almond	Allegany	9.15.38
C	7	Ward	Allegany	9-15-38
<i>p</i> •	* *	Alfred	Allegany	9-15-38
C	11	Hornellsville	Steuben	3-12-20

School districts have been annexed as follows:

Dis	trict	Town	County	Date Effective
С	5	West Almond	Allegany	9-16-45
_		Almond	Allegany	
С	8	Hartsville	Steuben	10-21-46
_		Hornellsville	Steuben	
C	10	Hornellsville	Steuben	9-30-48
Ĉ	3	West Almond	Allegany	8-17-56

AMITY SCHOOL DISTRICT No. 1

Supervisory District No. 2

Address: Belmont
County: Allegany

School Referred to: BELMONT CENTRAL SCHOOL

Date of Meeting: June 20, 1944 Date of Designation: May 22, 1944 Began Operating: School Year 1944-45

Vote: 351 For-36 Against-2 Blank or Void

Designation: Central School District No. 1 of the Towns of Amity, Angelica, Belfast, Friendship, Ward, West Almond, Alle-

gany County

The original Central School District embraced the following school districts:

Dist	rict	Town	County	Date Effective
UF	1	Amity	Allegany	6.20-44
C	2	Amity	Allegany	6-20-44
C	5	Amity	Allegany	6.20-44
C	3	Amity	Allegany	6-20-44
		Angelica	Allegany	
		Relian	Allegany	
		Friendship	Allegany	
(:	4	Amity	Allegany	6.20.44
		Angelica	Allegany	
		Ward	Allegany	
(;	7	Angelica	Allegany	6-20-44
C	8	West Almond	Allegany	6.20-44
****		Angelica	Allegany	

The Reorganization Plan provides for the following central school combination:

\mathbf{CS}	1	Amity (Belmont)	Allegany
(3	1	Angelica (Angelica)	Allegany
CS	1	Belfast (Belfast)	Allegany

ANDOVER SCHOOL DISTRICT No. 1

Address: Andover

Supervisory District No. 2

County: Allegany

School Referred to: ANDOVER CENTRAL SCHOOL

Date of Meeting: September 13, 1938 Date of Designation: September 15, 1938 Began Operating: School Year 1939-40

Vote: 527 For-226 Against-0 Blank or Void

Designation: Central School District No. 1 of the Towns of Andover,

Alfred, Wellsville, Independence, Ward, Allegany County;

Greenwood, Steuben County

The original Central School District embraced the following school districts:

			Date
rict	Town	County	Effective 5 4 1
1	Andover	Allegany	9-15-38
3	Andover	Allegany	9-15-38
	Andover	Allegany	9-15-38
	Andover	Allegany	9-15-38
	Andover	Allegany	9-15-38
-	Alfred	Allegany	
2	Andover	Allegany	9-15-38
	Ward	Allegany	
		Allegany	
5	Andover	Allegany	9-15-38
	Greenwood	Steuben	
4		Allegany	9-15-38
5		Allegany	9-15-38
•		Allegany	
7		Allegany	9-15-38
•		Allegany	
5	Independence	Allegany	9-15-38
	rict 1 3 6 9 4 2 5 4 5 7	1 Andover 3 Andover 6 Andover 9 Andover 4 Andover Alfred 2 Andover Ward Wellsville 5 Andover Greenwood 4 Alfred 5 Alfred Andover 7 Wellsville Andover	1 Andover Allegany 3 Andover Allegany 6 Andover Allegany 9 Andover Allegany 4 Andover Allegany Alfred Allegany 2 Andover Allegany Ward Allegany Wellsville Allegany 5 Andover Allegany Greenwood Steuben 4 Alfred Allegany 5 Alfred Allegany 6 Alfred Allegany 7 Wellsville Allegany Andover Allegany 8 Allegany 9 Andover Allegany 9 Allegany 9 Allegany 9 Allegany 9 Allegany 9 Allegany 9 Allegany

ANGELICA SCHOOL DISTRICT No. 1

Address: Angelica

Supervisory District No. 2

County: Allegany

School Referred to: ANGELICA CENTRAL SCHOOL

Date of Meeting: June 9, 1944 Date of Designation: May 8, 1944 Began Operating: School Year 1944-45

Vote: 337 For -31 Against-1 Blank or Void

Designation: Central School District No. 1 of the Towns of Angelica, Allen, Birdsall, West Almond, Belfast, Allegany County

The original Central School District embraced the following school districts:

Dist	rict	Town	County	Date Effective
UF	1	Angelica	Allegany	6.9.44
Č.	6	Angelica	Allegany	6.9.44
Č	8	Angelica	Allegany	6-9-44
C	2	Angelica	Allegany	6.9.44
No.	***	West Almond	Allegany	Cr. J. Tra
C	4	Angelica	Allegany	6.9-14
-	·	Allen	Allegany	
C	5	Angelica	Allegany	6.9.44
469	-,-	Bellast	Allegany	2- W - W
C.	1	West Almond	Allegany	6.9.44
Ċ	2	West Almond	Allegany	6.9.44
\ddot{c}	Č)	West Almond	Allegany	6.9.44
C C C C	7	West Almond	Allegany	6.9.44
Č	7	Allen	Allegany	6.9.44
Ĉ	8	Allen	Allegany	6.9.44
C	1	Allen	Allegany	6.9.44
#10F	-	Angelica	Allegany	
C	5	Allen	Allegany	6-9-44
3. e		Birdsall	Allegany	
C	3	Birdsall	Allegany	6.9.44
Č	2	Birdsell	Allegany	6.9.44
915		West Almond	Allegany	, , , , , , , , , , , , , , , , , , ,
C	6	Birdsall	Allegany	6-9-44
4/5	***	Allen	Allegany	
		West Almond	Allegany	

The Reorganization Plan provides for the following central school combination:

CS	1	Angelica (Angelica)	Allegany
CS	1	Amity (Belmont)	Allegany
CS	1	Belfast (Belfast)	Allegany

BELFAST SCHOOL DISTRICT No. 1

Address: Belfast

Supervisory District No. 2

County: Allegany

School Referred to: BELFAST CENTRAL SCHOOL

Date of Meeting: November 18, 1937 Date of Designation: November 23, 1937 Began Operating: School Year 1938-39

Vote: 361 For-218 Against-0 Blank or Void

Designation: Central School District No. 1 of the Towns of Belfast, Caneadea, Angelica, New Hudson, Allen, Allegany County

The original Central School District embraced the following school districts:

				Date
Dist	rict	Town	County	Effective
UF	1	Belfast	Allegany	11-23-37
		Caneadea	Allegany	
C	3	Belfast	Allegany	11-23-37
C	4	Belfast	Allegany	11-23-37
C	5	Belfast	Allegany	11-23-37
C	6	Belfast	Allegany	11-23-37
Ċ	7	Belfast	Allegany	11-23-37
C	2	Belfast	Allegany	11-23-37
		Angelica	Allegany	
C	1	Caneadea	Allegany	11-23-37
C	2	Caneadea	Allegany	11-23-37
C	$\frac{2}{3}$	Caneadea	Allegany	11-23-37
C	4	Cancadea	Allegany	11-23-37
Ç Ç	7	Canendea	Allegany	11-23-37
\mathbf{G}	10	Cancadea	Allegany	11-23-37
C	5	Cancadca	Allegany	11-23-37
		Belfast	Allegany	
C	6	Allen	Allegany	11-23-37
		Caneadea	Allegany	
C	7	Angelica	Allegany	11-23-37
		Allen	Allegany	
		Belfast	Allegany	
		Caneadea	Allegany	
С	8	New Hudson	Allegany	11-23-37
		Belfast	Allegany	

CS	1	Belfast (Belfast)	Allegany
CS	1	Amity (Belmont)	Allegany
CS	1	Angelica (Angelica)	Allegany

BOLIVAR SCHOOL DISTRICT No. 1

Address: Bolivar

Supervisory District No. 1

County: Allegany

School Referred to: BOLIVAR CENTRAL SCHOOL

Date of Meeting: September 4, 1928 Date of Designation: September 19, 1928 Began Operating: School Year 1929-30

Vote: 113 For-39 Against-0 Blank or Void

Designation: Central School District No. 1 of the Towns of Bolivar,

Genesee, Clarksville, Allegany County

The original Central School District embraced the following school districts:

Dist	riet	Town	County	Date Effective
UF	1	Bolivar	Allegany	9-19-28
C	6	Bolivar	Allegany	9-19-28
C	2	Bolivar	Allegany	9.19.28
		Genesee	Allegany	
C	1	Genesee	Allegany	9-19-28
C.	3	Genesce	Allegany	9.19.28
		Clarksville	Allegany	

School districts have been annexed as follows:

C:	3	Bolivar	Allegany	7-1-38
C:	4	Bolivar	Allegany	7-1-38
C	5	Bolivar	Allegany	7.1.38
C	8	Bolivar	Allegany	9.7.42
C	6	Genesee	Allegany	12.1.43

The Reorganization Plan provides for the addition of the following school districts:

UF	3	Alma (Allentown)	Allegany
		Bolivar	Allegany
		Scio	Allegany
C	7	Bolivar (Vosburg)	Allegany
		Alma	Allegany
C	9	Wirt (Phillips Hill)	Allegany
		Bolivar	Allegany

CS	1	Bolivar (Bolivar)	Allegany
CS	1	Wirt (Richburg)	Allegany

BURNS SCHOOL DISTRICT No. 2

Address: Canascraga

Supervisory District No. 2

County: Allegany

School Referred to: CANASERAGA CENTRAL SCHOOL

Date of Meeting: April 29, 1937

Date of Designation: May 11, 1937

Began Operating: School Year 1937-38

Vote: 289 For-111 Against-1 Blank or Void

Designation: Central School District No. 2 of the Towns of Burns,

Birdsall, Almond, Grove, Allegany County; Ossian, Liv-

ingston County; Dansville, Steuben County

n.		T	Comple	Date
Dist		Town	County	Effective
UF	2	Burns	Allegany	5-11-37
Ċ	3	Burns	Allegany	5-11-37
C	5	Burns	Allegany	5-11-37
0000	6	Burns	Allegany	5-11-37
C	4,	Burns	Allegany	5-11-37
		Birdsall	Allegany	
С	7	Burns	Allegany	5.11.37
		Almond	Allegany	
С	8	Burns	Allegany	5-11-37
		Almond	Allegany	
C	10	Burns	Allegany	5.11.37
		Birdsall	Allegany	
		Almond	Allegany	
C	б	Grove	Allegany	5-11-37
000000	7	Grove	Allegany	5-11-37
C	8	Grove	Allegany	5-11-37
С	9	Grove	Allegany	5-11-37
C	10	Grove	Allegany	5-11-37
C	4	Grove	Allegany	5-11-37
		Birdsall	Allegany	
C	4	${f Almond}$	Allegany	5-11-37
		Burns	Allegany	
C	6	Ossian	Livingston	5-11-37
		Burns	Allegany	
С	16	Dansville	Steuben	5-11-37
		Burns	Allegany	
C	1	Birdsall	Allegany	5-11-37
			7	

The Reorganization Plan provides for the addition of the following school districts:

Dist	rict	Town	County	Date Effective
C	-1	Birdsall (Birdsall Corners)	Allegany	
C	5	Birdsall (Keeneys)	Allegany	
		Grove	Allegany	

CS	2	Burns (Canascraga)	Allegany
CS	1	Hornellsville (Arkport)	Steuben

CUBA SCHOOL DISTRICT No. 1

Supervisory District No. 1

Address: Cuba County: Allegany

School Referred to: CUBA CENTRAL SCHOOL

Date of Meeting: October 14, 1937 Date of Designation: October 21, 1937 Began Operating: School Year 1938-39

Vote: 636 For-86 Against-1 Blank or Void

Designation: Central School District No. 1 of the Towns of Cuba,

Friendship, Clarksville, New Hudson, Belfast, Allegany County; Ischua, Hinsdale, Lyndon, Cattaraugus County

				Date
Dist	rict	Town	County	Effective
UF	1	Cuba	Allegany	10-21-37
\mathbf{C}		Cuba	Allegany	10-21-37
CCC	2 3 5	Cuba	Allegany	10-21-37
C	5	Cuba	Allegany	10-21-37
C	4	Cuba	Allegany	10-21-37
		Friendship	Allegany	
C	б	Cuba	Allegany	10-21-37
		Clarksville	Allegany	
\mathbf{C}	9	Cuba	Allegany	10-21 - 37
		Clarksville	Allegany	
		Hinsdale	Cattaraugus	
\mathbf{C}	б	Clarksville	Allegany	10-21-37
C	4,	New Hudson	Allegany	10-21-37
C C C	7	New Hudson	Allegany	10-21-37
\mathbf{C}	9	New Hudson	Allegany	10-21-37
C	1	New Hudson	Allegany	10-21-37
		Cuba	Allegany	
\mathbf{C}	12	New Hudson	Allegany	10-21-37
		Cuba	Allegany	
C	10	New Hudson	Allegany	10-21-37
		Belfast	Allegany	
\mathbf{C}	3	New Hudson	Allegany	10-21-37
		Belfast	Allegany	
C C	5	Ischua	Cattaraugus	10-21-37
С	5	New Hudson	Allegany	10-21-37
		Cuba	Allegany	
		Lyndon	Cattaraugus	
С	6	Ischua	Cattaraugus	10-21-37
		Lyndon	Cattaraugus	
\mathbf{C}	8	Ischua	Cattaraugus	10-21-37
		Hinsdale	Cattaraugus	
		Cuba	Allegany	

The Reorganization Plan provides for the addition of the following school district:

District Town County Effective
C 6 New Hudson (New Hudson
Center) Allegany

The Reorganization Plan provides for the following central school combination:

CS 1 Cuba (Cuba) Allegany
CS 1 Friendship (Friendship) Allegany

FRIENDSHIP SCHOOL DISTRICT No. 1

**Address: Friendship Supervisory District No. 1

County: Allegany

School Referred to: FRIENDSHIP CENTRAL SCHOOL

Date of Meeting: July 29, 1925

Date of Designation: August 14, 1925 Began Operating: School Year 1925-26

Vote: 115 For-18 Against-0 Blank or Void

Designation: Central School District No. 1 of the Towns of Friendship,

Cuba, Belfast, Wirt, Allegany County

The original Central School District embraced the following school districts:

Dist	rict	Town	County	Date Effective
UF	1	Friendship	Allegany	8-14-25
С	2	Friendship	Allegany	8-14-25
C	3	Friendship	Allegany	8-14-25
C	4	Friendship	Allegany	8-14-25
		Belfast	Allegany	
C	б	Friendship	Allegany	8-14-25
С	7	Friendship	Allegany	8-14-25
\mathbf{C}	8	Friendship	Allegany	8-14-25
С	7	Cuba	Allegany	8-14-25
C	6	Wirt	Allegany	8-14-25

School district has been annexed as follows:

C 5 Friendship Allegany 6-30-57

The Reorganization Plan provides for the following central school combination:

CS 1 Friendship (Friendship) Allegany
CS 1 Cuba (Cuba) Allegany

HUME SCHOOL DISTRICT No. 1

Address: Fillmore

Supervisory District No. 2

County: Allegany

School Referred to: FILLMORE CENTRAL SCHOOL

Date of Meeting: September 9, 1938

Date of Designation: September 14, 1938 Began Operating: School Year 1939-40

Vote: 450 For-162 Against-0 Blank or Void

Designation: Central School District No. 1 of the Towns of Hume, Allen, Centerville, Caneaden, Granger, Birdsall, Rushford, Allegany County; Pike, Genesee Falls, Wyoming County

_			_	Date
	rict	Town	County	Effective
UF	1	Hume	Allegany	9-14-38
\mathbf{C}	4	Hume	Allegany	9-14-38
C.	6	Hume	Allegany	9-14-38
C C C	9	Hume	Allegany	9.14-38
(*	10	Hume	Allegany	9.14-38
C	11	Hume	Allegany	9.14-38
C	2	Hume	Allegany	9-14-38
		Cancadea	Allegany	
C	3	Hume	Allegany	9-14-38
		Pike	Wyoming	
		Genesee Falls	Wyoming	
C	5	Hume	Allegany	9-14-38
		Granger	Allegany	
		Genesce Falls	Wyoming	
C	7	Hume	Allegany	9-14-38
		Centerville	Allegany	
		Pike	Wyoming	
C	8	Hume	Allegany	9-14-38
		Centerville	Allegany	
		Rushford	Allegany	
C	2	Allen	Allegany	9-14-38
(:	3	Allen	Allegany	9-14-38
C	4	Allen	Allegany	9-14-38
		Granger	Allegany	
C	9	Allen"	Allegany	9-14-38
		Birdsall	Allegany	
		Granger	Allegany	
C	6	Cancadea	Allegany	9-14-38
		Hume	Allegany	
C	9	Caneadea	Allegany	9-14-38
	.,,-	Hume	Allegany	
			6	

Dist	trict	Town	County	Dat e Effective
C	2	Centerville	Allegany	9-14-38
C	3	Centerville	Allegany	9-14-38
C	4	Centerville	Allegany	9-14-38
C	5	Centerville	Allegany	9-14-38
C	6	Centerville	Allegany	9-14-38
C	8	Centerville	Allegany	9-14-38
		Hume	Allegany	
С	1	Granger	Allegany	9-14-38
C	5	Granger	Allegany	9-14-38
C	6	Granger	Allegany	9-14-38
C	7	Granger	Allegany	9-14-38

INDEPENDENCE SCHOOL DISTRICT No. 1 Address: Whitesville Supervisory District No. 1 County: Allegany

School Referred to: WHITESVILLE CENTRAL SCHOOL

Date of Meeting: June 23, 1942

Date of Designation: August 24, 1942 Began Operating: School Year 1942-43

Vote: 285 For 40 Against -1 Blank or Void

Designation: Central School District No. 1 of the Towns of Independ-

ence, Willing, Allegany County; West Union, Steuben

County

The original Central School District embraced the following school districts:

District		Town	County	Date Effective
UF	1	Independence	Allegany	8-24-42
		West Union	Steuben	1.00
C.	3	Independence	Allegany	8-24-42
C:	6	Independence	Allegany	8-24-42
C	4	Independence	Allegany	8-24-42
		Willing	Allegany	
C,	4.	Willing	Allegany	8-24-42
		Independence	Allegany	
(;	1	West Union	Steuben	8-24-42
(;	2	West Union	Steuben	8-24-42
(;	3	West Union	Steuben	8-24-42
C	9	West Union	Steuben	8-24-42

CS	1	Independence (Whitesville)	Allegany
CS	1	Scio (Scio)	Allegany
ICS	1	Wellaville (Wellaville Village)	Allegany

RUSHFORD SCHOOL DISTRICT No. 1

Supervisory District No. 1

County: Allegany

Supervisory District No. 1 County: Al

School Referred to: RUSHFORD CENTRAL SCHOOL

Date of Meeting: June 21, 1935
Date of Designation: July 26, 1935
Began Operating: School Year 1935-36

Vote: 347 For-118 Against-1 Blank or Void

Designation: Central School District No. 1 of the Towns of Rushford, New Hudson, Caneadea, Centerville, Allegany County;

Farmersville, Freedom, Lyndon, Cattaraugus

The original Central School District embraced the following school districts:

distr	cicts:			J
(1100)	1000			Date
Dist	rict	Town	County	Effective
UF	1	Rushford	Allegany	7-26-35
Č	5	Rushford	Allegany	7-26-35
Č	6	Rushford	Allegany	7-26-35
č	ğ	Rushford	Allegany	7-26-35
00000	11	Rushford	Allegany	7-26-35
č	2	Rushford	Allegany	7-26-35
~		New Hudson	Allegany	
C	3	Rushford	Allegany	7-26-35
4.5	4,5	Caneadea	Allegany	
C	7	Rushford	Allegany	7-26-35
	•	Caneadea	Allegany	
		New Hudson	Allegany	
C	12	Rushford	Allegany	7-26-35
·w-		Centerville	Allegany	
C	4	Rushford	Allegany	7-26-35
	-	Centerville	Allegany	
		Farmersville	Cattaraugus	
		Freedom	Cattaraugus	
C	10	Rushford	Allegany	7-26-35
***		Farmersville	Cattaraugus	
		Lyndon	Cattaraugus	
C	13	Rushford	Allegany	7-26-35
***		Farmersville	Cattaraugus	
Sch	ool dis	stricts have been annexed as follows:		
С	2	New Hudson	Allegany	9-7-37
C C	11	New Hudson	Allegany	10-16-37
		Lyndon	Cattaraugus	
С	1	Farmersville	Cattaraugus	11-14-38
CCC	9	Centerville	Allegany	11-26-38
С	5	Farmersville	Cattaraugus	11-6-40
			_	1-

7-1-41

Cattaraugus

ŬF 12

Farmersville

SCIO SCHOOL DISTRICT No. 1

Address: Scio

Supervisory District No. 1

County: Allegany

School Referred to: SCIO CENTRAL SCHOOL

Date of Meeting: September 30, 1937 Date of Designation: October 4, 1937 Began Operating: School Year 1938-39

Vote: 355 For -60 Against-0 Blank or Void

Designation: Central School District No. 1 of the Towns of Scio, Amity, Friendship, Wirt, Ward, Andover, Allegany County

The original Central School District embraced the following school districts:

				Date
Dist	rict	Town	County	Effective
UF	1	Scio	Allegany	10-4-37
		Amity	Allegany	
(,	2	Scio	Allegany	10-4-37
C	4	Scio	Allegany	10-4-37
(`,	()	Scio	Allegany	10-4-37
(:	7	Scio	Allegany	10-4-37
C	3	Scio	Allegany	10-4-37
		Amily	Allegany	
		Friendship	Allegany	
		Wirt	Allegany	
C	5	Scio	Allegany	10-4-37
		Wirt	Allegany	
C	5	Ward	Allegany	
		Amity	Allegany	
C	Ó	Ward	Allegany	10-4-37
		Andover	Allegany	
		Scio	Allegany	

CS	1	Selo (Selo)	Allegany
CS	1	Independence (Whitesville)	Allegany
ICS	1	Welfsville (Welfsville Village)	Allegany

INDEPENDENT CENTRAL SCHOOL DISTRICT

WELLSVILLE, VILLAGE OF

WELLSVILLE SCHOOL DISTRICT No. 1

Address: Wellsville

Independent Village Superintendency

County: Allegany

School Referred to: WELLSVILLE CENTRAL SCHOOL

Date of Meeting: June 30, 1948

Date of Designation: June 11, 1948 Began Operating: School Year 1948-49

Vote: 549 For-89 Against-1 Blank or Void

Designation: Central School District No. 1 of the Towns of Wellsville,

Scio, Willing, Alma, Andover, Independence, Allegany

County

				Date
Distri	ct	Town	County	Effective
IUF	1	Wellsville (Wellsville Village)	Allegany	6-30-48
		Scio	Allegany	
С	4	Wellsville	Allegany	6-30-48
0000	6	Wellsville	Allegany	6-30-48
Ċ	8	Wellsville	Allegany	6-30-48
С	5	Wellsville	Allegany	6-30-48
		Scio	Allegany	
С	2	Wellsville	Allegany	6.30-48
		Andover	Allegany	
С	3	Wellsville	Allegany	6-30-48
		Willing	Allegany	
C	8	Scio	Allegany	6-30-48
		Alma	Allegany	
		Wellsville	Allegany	
С	1	Willing	Allegany	6-30-48
CCC	1 3	Willing	Allegany	6-30-48
С	2	Willing	Allegany	6-30-48
		Wellsville	Allegany	
С	5	Willing	Allegany	6-30-48
		Independence	Allegany	
С	6	Willing	Allegany	6-30-48
		Independence	Allegany	
		Wellsville	Allegany	
C	7	Willing	Allegany	6-30-48
		Alma	Allegany	
С	1	Alma	Allegany	6-30-48
CCCC	2	Alma	Allegany	6-30-48
С	4	Alma	Allegany	6-30-48
С	6	Alma	Allegany	6-30-48

District		Токп	County	Date Effective
C	5	Alma Wellsville	Allegany Allegany	6-30-48
C.	×	Alma Willing	Allegany Allegany	6-30-48
С	7	Andover Wellsville	Allegany Allegany	6-30-48
C	2	Independence Andover Wellsville	Allegany Allegany Allegany	6-30-48

ICS	1	Wellsville (Wellsville Village)	Allegany
CS	1	Independence (Whitesville)	Allegany
CS	1	Scio (Scio)	Allegany

WIRT SCHOOL DISTRICT No. 1

Address: Richburg

Supervisory District No. 1

County: Allegany

School Referred to: RICHBURG CENTRAL SCHOOL

Date of Meeting: June 29, 1926

Date of Designation: September 11, 1926 Began Operating: School Year 1926-27

Vote: 109 For-55 Against-0 Blank or Void

Redesignation: Central School District No. 1 of the Towns of Wirt,

(11-17-39) Bolivar, Clarksville, Allegany County

The original Central School District embraced the following school districts:

Dis	trict	Town	County	Date Effective
UF	1	Wirt Bolivar	Allegany Allegany	9-11-26
C	2	Wirt	Allegany	9-11-26
C	5	Wirt	Allegany	9-11-26
C	7	Wirt	Allegany	9-11-26
\mathbf{C}	8	Wirt	Allegany	9-11-26
C	10	Wirt	Allegany	9-11-26

School districts have been annexed as follows:

C	3	Wirt	Allegany	9-8-36
C	3	Clarksville	Allegany	7-1-38
C	4	Clarksville	Allegany	7-1-38
C	11	Wirt	Allegany	7-1-38
\mathbf{C}	1	Clarksville	Allegany	12-7-38
C	4,	Wirt	Allegany	8-20-42
		Clarksville	Allegany	
		Cuba	Allegany	
		Friendship	Allegany	
C	2	Clarksville	Allegany	3-1-43

CS	1	Wirt (Richburg)	Allegany
CS	1	Bolivar (Bolivar)	Allegany

Note: C 7 Birdsall has been left for inclusion in CS 1 Hornellsville (Arkport) in Steuben County.



SCHOOL DISTRICTS

\mathbf{OF}

BROOME COUNTY

All boundary lines and school district numbers refer to existing conditions as of July 1, 1957.

Supervisory District	, Towns
171311161	1 Biblis
1	Colesville, Fenton, Sanford, Windsor
2	Binghamton, Conklin, Dickinson, Kirkwood, Vestal
3	Barker, Chenango, Lisle, Maine, Nanticoke, Triangle, Union

BARKER SCHOOL DISTRICT No. 1 Address: Chenango Forks

Supervisory District No. 3 County: Broome

School Referred to: CHENANGO FORKS CENTRAL SCHOOL

Date of Meeting: December 9, 1938

Date of Designation: December 28, 1938 Began Operating: School Year 1939-40

Lote: 366 For- 30 Against- 0 Blank or Void

Designation: Central School District No. 1 of the Towns of Barker, Chenango, Fenton, Triangle, Broome County; Greene,

Chenango County

				Date
1123	As ved	Termon	County	Effective
LF	1	Barker	Broome	12-28-38
		Chenange	Broome	
		Ferstein	Broome	
		Greene	Chenango	
(.	S	Harker	Broome	12-28-38
(;	7	Barker	Broome	12-28-38
K .	.3	Barker	Broome	12-28-38
		C. Paranger	Chenango	
4:	1 3	Harker	Browne	12.28-38
		Triangle	Broome	
۲.	2	Chenango	Broome	12.28.38
(:	7	Chenango	Broome	12.28-38
€:	18	Chenange	Broome	12-28-38
€:	c ₃	Chenango	Broome	12.28.38
C.	**************************************	Chenango	Broome	12.28.38
		Harker	Broome	
C	C	Chenango	Broome	$12 \cdot 28 \cdot 38$
		Barker	Broome	
(;	3	Fenton	Broome	12-28-38
C	4	Fenton	Broome	12.28-38
		Greene	Chenango	

School districts have been annexed as follows:

Dis	trict	Town	County	Effective
C	5	Fenton	Broome	7-1-39
\mathbf{C}	2	Barker	Broome	8-8-41
		Greene	Chenango	
		Triangle	Broome	
Ç	12	Chenango	Broome	8-8 -4 1
		Maine	Broome	
С	б	Fenton	Broome	7-31-46

CITY SCHOOL DISTRICT BINGHAMTON, CITY OF

COLESVILLE SCHOOL DISTRICT No. 1 Address: Harpursville

Supervisory District No. 1 County: Broome

School Referred to: HARPURSVILLE CENTRAL SCHOOL

Date of Meeting: June 14, 1932

Date of Designation: June 21, 1932

Began Operating: School Year 1932-33

Vote: 214 For -121 Against-0 Blank or Void

Designation: Central School District No. 1 of the Towns of Colesville,

Fenton, Sanford, Windsor, Broome County; Greene,

Date

Afton, Coventry, Chenango County

*		***	A .	171146
	trict	Town	County	Effective
UF	4	Colesville	Broome	6.21.32
C	2	Colesville	Broome	6.21.32
C	7	Colesville	Broome	6.21.32
C	8	Colesville	Broome	6.21.32
C	10	Colesville	Broome	6.21.32
\mathbf{c}	12	Colesville	Broome	6-21-32
C	16	Colesville	Broome	6-21-32
C	18	Colesville	Broome	6-21-32
C	20	Colesville	Broome	6-21-32
C	22	Colesville	Broome	6-21-32
C	27	Colesville	Broome	6-21-32
C	28	Colesville	Broome	6.21.32
C	29	Colesville	Broome	6.21.32
C	21	Colesville	Broome	6-21-32
		Fenton	Broome	
		Greene	Chenango	
C	25	Colesville	Broome	6.21.32
		Fenton	Broome	
\mathbf{C}	26	Colesville	Broome	6-21-32
		Sanford	Broome	
		Windsor	Broome	
C	1	Coventry	Chenango	6-21-32
		Afton	Chenango	
		Colesville	Broome	
C	13	Afton	Chenango	6-21-32
		Colesville	Broome	
C	5	Coventry	Chenango	6-21-32
		Colesville	Broome	

School districts have been annexed as follows:

Dis	trict	Town	County	Date Effective
C	9	Coventry	Chenango	7-1-38
		Colesville	Broome	7-1-38
C	6	Coventry	Chenango	7-1-39
С	19	Colesville	Broome	7-1-39
С	3	Colesville	Broome	9-10-40
C	17	Colesville	Broome	8-20-41
С	б	Kirkwood	Broome	10-1-45
		Fenton	Broome	
		Colesville	Broome	
С	23	Colesville	Broome	9-30-47
		Fenton	Broome	

The Reorganization Plan provides for the addition of the following school districts:

C	11	Colesville (Sanitaria Springs)	Broome
		Fenton	Broome
\mathbf{C}	24	Colesville (Dyes Bridge)	Broome
		Fenton	Broome

CONKLIN SCHOOL DISTRICT No. 1 Address: Binghamton

Supervisory District No. 2 County: Broome

School Referred to: SUSQUEHANNA VALLEY CENTRAL SCHOOL

Date of Meeting: June 28, 1950 Date of Designation: June 5, 1950 Began Operating: School Year 1950-51

Vote: 781 For-654 Against-6 Blank or Void

Designation: Central School District No. 1 of the Towns of Conklin,

Binghamton, Kirkwood, Vestal, Broome County

The original Central School District embraced the following school districts:

			-	Date
Dist	rict	Town	County	Effective
UF	4	Conklin	Broome	6-28-50
		Binghamton	Broome	
C	1	Conklin	Broome	6-28-50
\mathbf{c}	3	Conklin	Broome	6-28-50
C	3 5	Conklin	Broome	6-28-50
C	6	Conklin	Broome	6-28-50
		Binghamton	Broome	
C	7	Conklin	Broome	6-28-50
		Binghamton	Broome	
C	8	Conklin	Broome	6-28-50
		Binghamton	Broome	
C	1	Binghamton	Broome	6.28.50
C	3	Binghamton	Broome	6-28-50
C	4	Binghamton	Broome	6.28.50
C	4 5	Binghamton	Broome	6.28.50
C	7	Binghamton	Broome	6 - 28 - 50
C	2	Binghamton	Broome	6 - 28 - 50
		Vestal	Broome	
С	6	Binghamton	Broome	6.28.50
		Vestal	Broome	
C	1	Kirkwood	Broome	6-28-50
C	2	Kirkwood	Broome	6.28.50

The Reorganization Plan provides for the addition of the following school district:

		,	- · ·		
C	10	Kirkwood	(Sullivan)	Broome	6-30-58
		Windsor			

DICKINSON SCHOOL DISTRICT No. 1 Address: Binghamton

Supervisory District No. 2 County: Broome

School Referred to: CHENANGO VALLEY CENTRAL SCHOOL

Date of Meeting: June 26, 1950
Date of Designation: June 5, 1950
Began Operating: School Year 1950-51

Vote: 1,216 For-695 Against-2 Blank or Void

Designation: Central School District No. 1 of the towns of Dickinson,

Fenton, Chenango, Kirkwood, Broome County

The original Central School District embraced the following school districts:

				Date
Dis	trict	Town	County	Effective
UF	1	Dickinson	Broome	წ -26-50
		Fenton	Broome	
С	3	Dickinson	Broome	6-26-50
C	10	Chenango	Broome	6-26-50
		Fenton	Broome	
C	11	Chenango	Broome	6-26-50
		Dickinson	Broome	
С	2	Fenton	Broome	6-26-50
С	7	Fenton	Broome	6-26-50
		Kirkwood	Broome	
C	7	Kirkwood	Broome	6-26-50
		Fenton	Broome	
C	8	Kirkwood	Broome	6.26-50
		Dickinson	Broome	

The Reorganization Plan provides for the addition of the following school districts:

\mathbf{c}	2	Dickinson	(Sunrise Terrace)	Broome
C	4		(Acre Place)	Broome

PROPOSED CENTRAL SCHOOL DISTRICT

JOHNSON CITY, VILLAGE OF

UNION SCHOOL DISTRICT No.

Address:

Supervisory District No.

County: Broome

School Referred to:

Date of Meeting:

Date of Designation:

Began Operating:

Vote:

Designation:

The Reorganization Plan provides for a central school district to embrace the following school districts:

				Date
Dist	rict	Town	County	Effective
IUF	5	Union (Johnson City Village)	Broome	
\mathbf{UF}	11	Union (Westover)	Broome	
C	10	Union (East Oak Hill)	Broome	
C	13	Union (Barnum Hill)	Broome	
		Maine	Broome	
C	17	Union (Oakdale)	Broome	
C	18	Union (Choconut Center)	Broome	
		Dickinson	Broome	
		Chenango	Broome	
C	13	Chenango (Wilson Hill)	Broome	
C	4	Dickinson (Stella)	Broome	
		Union	Broome	
C	13	Maine (New Ireland)	Broome	
		Chenango	Broome	

MAINE SCHOOL DISTRICT No. 1

Supervisory District No. 3

Address: Maine County: Broome

School Referred to: MAINE CENTRAL SCHOOL

Date of Meeting: September 6, 1938 Date of Designation: September 13, 1938 Began Operating: School Year 1939-40

Vote: 291 For-52 Against-1 Blank or Void

Designation: Central School District No. 1 of the Towns of Maine, Union, Nanticoke, Broome County; Newark Valley, Owego, Tioga County

The original Central School District embraced the following school districts:

				Date	
Dis	trict	Town	County	${\it Effective}$	
UF	12	Union	Broome	9-13-38	
		Maine	\mathbf{Broome}		
C	3	Maine	${f Broome}$	9-13-38	
CCCCCC	6	Maine	${f Broome}$	9-13-38	
C	9	Maine	${f Broome}$	9-13-38	
C	11	Maine	${f Broome}$	9-13-38	
C	12	Maine	${f Broome}$	9-13-38	
C	14	Maine	${f Broome}$	9-13-38	
C	1	Maine	${f Broome}$	9-13-38	
		Newark Valley	Tioga		
C	2	Maine	Broome	9-13-38	
		Nanticoke	${f Broome}$		
		Newark Valley	Tioga		
C	4,	Maine	Broome	9-13-38	
		Nanticoke	${f Broome}$		
C	10	Maine	${f Broome}$	9-13-38	
		Owego	Tioga		
		Newark Valley	Tioga		
Sch	School district has been annexed as follows:				

 \mathbf{UF} Union (Endwell Hooper) Broome 3-22-57

The Reorganization Plan provides for the addition of the following school district:

Maine (Finch Hollow) 14Broome Union \mathbf{Broome}

SANFORD SCHOOL DISTRICT No. 1

Supervisory District No. 1

County: Broome

Address: Deposit

School Rejerred to: DEPOSIT CENTRAL SCHOOL

Date of Meeting: June 29, 1938
Date of Designation: July 13, 1938
Began Operating: School Year 1938-39

Vote: 598 For-66 Against-1 Blank or Void

Designation: Central School District No. 1 of the Towns of Sanford,

Broome County; Deposit, Tompkins, Masonville, Delaware

County

				Date
Dist	rict	Town	County	Effective
UF	3	Sanford	Broome	7-13-38
		Deposit	Delaware	
С	1	Sanford	Broome	7-13-38
С	6	Sanford	Broome	7-13-38
00000000000000	8	Sanford	Broome	7-13-38
C	11	Sanford	Broome	7-13-38
C	12	Sanford	Broome	7-13-38
C	13	Sanford	Broome	7-13-38
C	14	Sanford	Broome	7-13-38
C	15	Sanford	Broome	7-13-38
C	16	Sanford	Broome	7-13-38
C	20	Sanford	Broome	7-13-38
C	21	Sanford	Broome	7-13-38
С	22	Sanford	Broome	7-13-38
C	24	Sanford	Broome	7-13-38
С	9	Sanford	Broome	7-13-38
		Deposit	Delaware	
CCCCCC	4,	Deposit	Delaware	7-13-38
C	5	Deposit	Delaware	7-13-38
C	б	Deposit	Delaware	7-13-38
C	8	Deposit	Delaware	7-13 - 38
C	10	Deposit	Delaware	7-13-38
C	2	Deposit	Delaware	7-13 - 38
_		Sanford	Broome	
C	7	Deposit	Delaware	7-13-38
_		Tompkins	Delaware	
С	11	Deposit	Delaware	7-13-38
		Tompkins	Delaware	
С	12	Deposit	Delaware	7-13-38
		Masonville	Delaware	
		Tompkins	Delaw are	

Dist	trict	Town	County	Date Effective
С	13	Deposit Masonville Sanford	Delaware Delaware Broome	7-13-38
Sch	ool d	istrict has been annexed as follows:		
C	1	Tompkins	Delaware	7-1-39

The Reorganization Plan provides for the addition of the following school districts:

C	3	Tompkins (Close)	Delaware
\mathbf{C}	4	Tompkins (Rockroyal)	Delaware
		Masonville	Delaware
C	20	Tompkins (Johnny Brook)	Delaware
\mathbf{C}	22	Tompkins (Dry Brook)	Delaware

TRIANGLE SCHOOL DISTRICT No. 1 Address: Whitney Point

Supervisory District No. 3 County: Broome

School Referred to: WHITNEY POINT CENTRAL SCHOOL

Date of Meeting: December 14, 1934 Date of Designation: December 27, 1934 Began Operating: School Year 1935-36

Vote: 600 For-289 Against-0 Blank or Void

Designation: Central School District No. 1 of the Towns of Triangle, Lisle, Barker, Chenango, Nanticoke, Maine, Broome County; Marathon, Willett, Cortland County; Greene.

Smithville, Chenango County

	rices:		-	Date
Dist	rict	Town	County	Effective
UF	10	Triangle	Broome	12-27-34
		Barker	Broome	
		Lisle	Broome	
UF	1	Lisle	Broome	12-27-34
C	4	Lisle	Broome	12-27-34
CCC	5	Liele	Broome	12-27-34
C	4	Barker	Broome	12-27-34
		Nanticoke	Broome	
C	б	Barker	Broome	12-27-34
C	8	Barker	Broome	12-27-34
C	9	Barker	Broome	12-27-34
C	10	Barker	Broome	12-27-34
000000	12	Barker	Broome	12-27-34
C	1	Chenango	Broome	12-27-34
		Barker	Broome	
		Maine	Broome	
C	4	Chenango	Broome	12-27-34
		Barker	Broome	
C	1	Nanticoke	Broome	12-27-34
CCC	1 3 4	Nanticoke	Broome	12-27-34
С	4	Nanticoke	Broome	12-27-34
		Lisle	Broome	
С	2	Nanticoke	Broome	12-27-34
		Barker	Broome	
		Maine	Broome	
C	5	Nanticoke	Broome	12-27-34
		Maine	Broome	
С	6	Nanticoke	Broome	12-27-34
		Barker	Broome	
C	7	Nanticoke	Broome	12-27-34
		Lisle	Broome	

י.		T	Country	Date
	trict	Town	County	Effective
000000	2	Triangle	Broome	12-27-34
Č	3 5	Triangle	Broome	12-27-34
Č	5	Triangle	Broome	12-27-34
Č	7	Triangle	Broome	12-27-34
C	11	Triangle	Broome	12-27-34
C	1	Triangle	Broome	12-27-34
		Marathon	Cortland	
		Willett	Cortland	
C	4	Triangle	Broome	12-27-34
		Greene	Chenango	
C	6	Triangle	Broome	12-27-34
		Lisle	Broome	
C	8	Triangle	Broome	12-27-34
		Willett	Cortland	
C	9	Triangle	Broome	12-27-34
		Willett	Cortland	
		Smithville	Chenango	
		Greene	Chenango	
Sal	ool d	istricts have been annexed as follows:		
			_	
C	3	Lisle	Broome	7-5-41
_		Nanticoke	Broome	
C	10	Lisle	Broome	10-9-43
C	11	Lisle	Broome	10-9-43
CCCC	3	Chenango	Broome	10-9-43
C	11	Barker	Broome	10-9-43
		Triangle	Broome	
C	8	Lisle	Broome	10-11-43
C	7	Lisle	Broome	10-13-43
		Richford	Tioga	
C	9	Lisle	Broome	8-22-5 3
		Richford	Tioga	

PROPOSED CENTRAL SCHOOL DISTRICT

UNION-ENDICOTT, VILLAGE OF

UNION SCHOOL DISTRICT No.

Address:

Supervisory District No.

County: Broome

School Referred to:

Date of Meeting:

Date of Designation:

Began Operating:

Vote:

Designation:

The Reorganization Plan provides for a central school district to embrace the following school districts:

District	Town	County	Date Effective
IUF 1	Union (Union-Endicott Village)	Broome	~
C 4 C 6 C 28	Owego (Riverdale) Owego (Whittemore Hill) Owego (Foster)	Tioga Tioga Tioga	

County: Broome

VESTAL SCHOOL DISTRICT No. 1 Address: Vestal

Supervisory District No. 2
School Referred to: VESTAL CENTRAL SCHOOL

School Referred to: VESTAL CENTRAL SCHOOL Date of Meeting: May 19, 1936

Date of Designation: June 6, 1936
Began Operating: School Year 1936-37

Vote: 811 For-474 Against-3 Blank or Void

Designation: Central School District No. 1 of the Town of Vestal,
Broome County

The original Central School District embraced the following school districts:

				Date
Dis	tric t	Town	County	${\it Effective}$
\mathbf{UF}	12	Vestal	Broome	6-6-36
С	1	Vestal	Broome	6-6-36
C	2	Vestal	Broome	6-6-36
C	3	Vestal	Broome	6-6-36
C	4,	Vestal	Broome	6-6-36
C	5	Vestal	\mathbf{Broome}	6-6-36
C	6	Vestal	Broome	6-6-36
C	7	Vestal	Broome	6- 6-36
C	8	Vestal	Broome	6-6 - 36
C	9	Vestal	${f Broome}$	6-6 - 36
C	10	Vestal	Broome	6-6 - 36
C	11	Vestal	Broome	6-6 -36
C	13	Vestal	Broome	6-6 -36
C	14	Vestal	Broome	6-6-36

School district has been annexed as follows:

C 13 Owego Tioga 6-30-54

The Reorganization Plan provides for the addition of the following school district:

C 15 Vestal (Powder House) Broome Binghamton Broome

WINDSOR SCHOOL DISTRICT No. 1

Address: Windsor

Supervisory District No. 2

County: Broome

School Referred to: ALICE FREEMAN PALMER CENTRAL SCHOOL

Date of Merting: June 30, 1931 Date of Designation: July 7, 1931

Began Operating: School Year 1931-32

Vote: 219 For- 54 Against-0 Blank or Void

Redesignation: Central School District No. 1 of the Towns of Windsor,

(9-9-53) Colesville, Sanford, Kirkwood, Broome County

The original Central School District embraced the following school districts:

rict	Town	County	Date Effective
1	Windsor	Broome	7-7-31
2	Windsor	Broome	7-7 <i>-</i> 31
3	Windsor	Broome	7-7-31
6	Windsor	Broome	7.7-31
7	Windsor	Broome	7-7-31
9	Windsor	Broome	7-7-31
12	Windsor	Broome	7-7-31
13	Windsor	Broome	7-7-31
30	Coleaville	Broome	7-7-31
		Broome	
11		Broome	7-7-31
	Colesville	Broome	
16	Windsor	Broome	7-7-31
	Colesville	Broome	
	1 2 3 6 7 9 12 13 30	1 Windsor 2 Windsor 3 Windsor 6 Windsor 7 Windsor 9 Windsor 12 Windsor 13 Windsor 30 Colesville Windsor 11 Windsor Colesville 16 Windsor	1 Windsor Broome 2 Windsor Broome 3 Windsor Broome 6 Windsor Broome 7 Windsor Broome 9 Windsor Broome 12 Windsor Broome 13 Windsor Broome 13 Windsor Broome 14 Windsor Broome 15 Windsor Broome 16 Windsor Broome 17 Windsor Broome 18 Broome 19 Broome 10 Broome 10 Broome 11 Windsor Broome 11 Windsor Broome 12 Broome 13 Broome

School districts have been annexed as follows:

C	17	Windsor	Broome	11-4-37
C	21	Windsor	Broome	8-21-38
C	18	Windsor	Broome	9-1-38
		Colesville	Broome	
\mathbf{C}	22	Windsor	Broome	7-1-40
C	23	Sanford	Broome	9-14-40
		Windsor	Broome	
C	8	Windsor	Broome	9-20-40
C	23	Windsor	Broome	9-23-40
С	10	Windsor	Broome	7-21-41
Č	4	Windsor	Broome	8-8-41
С	15	Windsor	Broome	10-1 4-4 1
С	9	Kirkwood	Broome	12-18-41
		Windsor	Broome	
С	5	Windsor	Broome	7-1-42
С	5	Kirkwood	Broome	8-20-42
С	14	Windsor	Broome	8-21-42

Dis	trict	Town	County	Date Effective
C	24	Windsor	Broome	11-1-43
		Sanford	Broome	
C	19	Windsor	${f Broome}$	8-28-47
		Sanford	Broome	
C	3	Kirkwood	Broome	9-21-49
C	11	Kirkwood	Broome	9-21-49
\mathbf{C}	20	Windsor	Broome	7-21-56

SCHOOL DISTRICTS

OF

CATTARAUGUS COUNTY

All boundary lines and school district numbers refer to existing conditions as of July 1, 1957.

Supervisory District	Towns
1	Farmersville, Franklinville, Freedom, Hinsdale, Ischua, Lyndon, Machias, Olean, Portville, Yorkshire
2	Allegany, Ashford, Carrollton, East Otto, Ellicottville, Great Valley, Humphrey, Little Valley, Salamanca
3	Cold Spring, Conewango, Dayton, Elko, Leon, Mansfield, Napoli, New Albion, Otto, Perrysburg, Persia, Randolph, Red House, South Valley

ALLEGANY SCHOOL DISTRICT No. 1

Address: Allegany

Supervisory District No. 2

County: Cattaraugus

School Referred to: ALLEGANY CENTRAL SCHOOL

Date of Meeting: June 30, 1947 Date of Designation: June 9, 1947 Began Operating: School Year 1947-48

Vote: 477 For-233 Against-0 Blank or Void

Designation: Central School District No. 1 of the Towns of Allegany, Carrollton, Humphrey, Olean, Cattaraugus County

The original Central School District embraced the following school districts:

				Date
District		Town	County	Effective
UF	3	Allegany	Cattaraugus	6-30-47
\mathbf{C}	2	Allegany	Cattaraugus	6-30-47
\mathbf{C}	4	Allegany	Cattaraugus	6-30-47
\mathbf{C}	G	Allegany	Cattaraugus	6-30-47
C	7	Allegany	Cattaraugus	6-30-47
\mathbf{C}	9	Allegany	Cattoraugus	6-30-47
C	10	Allegany	Cattaraugus	6-30-47
C	11	Allegany	Cattaraugus	6-30-47
C	12	Allegany	Cattaraugus	6-30-47
C	14	Allegany	Cattaraugus	6-30-47
C	5	Allegany	Cattaraugus	6-30-47
		Humphrey	Cattaraugus	
C	8	Allegany	Cattaraugus	6-30-47
		Olean	Cattaraugus	
C	13	Allegany	Cattaraugus	6-30-47
		Olean	Cattaraugus	
C	3	Humphrey	Cattaraugus	6-30- 4 7
C	4	Carrollton	Cattaraugus	6-30-47
		Allegany	Cattaraugus	
\mathbf{C}	G	Carrollton	Cattaraugus	6-30-47
		Allegany	Cattaraugus	

The Reorganization Plan provides for the addition of the following school district:

Carrollton (Limestone) UF 1 Cattaraugus

ASHFORD SCHOOL DISTRICT No. 4 Address: West Valley Supervisory District No. 2 County: Cattaraugus

School Referred to: WEST VALLEY CENTRAL SCHOOL

Date of Meeting: May 7, 1935
Date of Designation: June 25, 1935
Began Operating: School Year 1935-36

Vote: 271 For-118 Against-0 Blank or Void

Designation: Central School District No. 4 of the Towns of Ashford,

Machias, Yorkshire, Ellicottville, East Otto, Franklin-

ville, Cattaraugus County

The original Central School District embraced the following school districts:

				Date
Dis	trict	Town	County	Effective
UF	4	Ashford	Cattaraugus	6-25-35
C	5	Ashford	Cattaraugus	6-25-35
C	8	Ashford	Cattaraugus	6-25-35
C	9	${f Ashford}$	Cattaraugus	6-25-35
C	11	Ashford	Cattaraugus	6-25-35
C	14	Ashford	Cattaraugus	6-25-35
C	12	Ashford	Cattaraugus	6-25-35
		Machias	Cattaraugus	
C	10	Ellicottville	Cattaraugus	6-25-35
C	5	Ellicottville	Cattaraugus	6-25-35
		Ashford	Cattaraugus	
C	б	Ellicottville	Cattaraugus	6-25-35
		Ashford	Cattaraugus	
C	9	Ellicottville	Cattaraugus	6-25-35
		East Otto	Cattaraugus	
C	12	Ellicottville	Cattaraugus	6-25-35
		Machias	Cattaraugus	
		Franklinville	Cattaraugus	
C	10	Machias	Cattaraugus	6-25-35
		Yorkshire	Cattaraugus	
		Ashford	Cattaraugus	
C	1	Machias	Cattaraugus	6-25-35
		Ellicottville	Cattaraugus	

School district has been annexed as follows:

C	3	Ashford	Cattaraugus	8-9-54
		East Otto	Cattaraugus	

The Reorganization Plan provides for the addition of the following school district:

Date
District Town
C 7 Ashford (Franktown)
East Otto
County
Cattaraugus
Cattaraugus

The Reorganization Plan provides for the following combination:

CS 4 Ashford (West Valley) Cattaraugus CS 1 Yorkshire (Delevan Machias) Cattaraugus

ELLICOTTVILLE SCHOOL DISTRICT No. 1

Supervisory District No. 2

Address: Ellicottville
County: Cattaraugus

School Rejerred to: ELLICOTTVILLE-GREAT VALLEY CENTRAL SCHOOL

Date of Meeting: December 3, 1946

Date of Designation: October 30, 1946

Began Operating: School Year 1946-47

Vote: 412 For-50 Against-1 Blank or Void

Designation: Central School District No. 1 of the Towns of Ellicottville, Great Valley, Mansfield, Humphrey, East Otto, Franklin-

ville, Cattaraugus County

				Date
Dist	rict	Town	County	Effective
UF	1	Ellicottville	Cattaraugus	12-3-46
UF	3	Great Valley	Cattaraugus	12-3-46
		Ellicottville	Cattaraugus	
C	3	Ellicottville	Cattaraugus	12-3-46
C	8	Ellicottville	Cattaraugus	12-3-46
Ĉ	11	Ellicottville	Cattaraugus	12-3-46
Ĉ	2	Ellicottville	Cattaraugus	12-3-46
-		Franklinville	Cattaraugus	
C	4	Ellicottville	Cattaraugus	12-3-46
	-	Mansfield	Cattaraugus	
C	7	Ellicottville	Cattaraugus	12-3-46
•-		Franklinville	Cattaraugus	
C	2	Great Valley	Cattaraugus	12-3-46
Ĉ	4	Great Valley	Cattaraugus	12-3-46
4,5	-	Ellicottville	Cattaraugus	
		Humphrey	Cattaraugus	
		Franklinville	Cattaraugus	
С	5	Great Valley	Cattaraugus	12-3-46
		Humphrey	Cattaraugus	
С	7	Great Valley	Cattaraugus	12-3-46
		Ellicottville	Cattaraugus	
С	10	Great Valley	Cattaraugus	12 - 3-46
		Humphrey	Cattaraugus	
С	1	Humphrey	Cattaraugus	12-3-46
C	1 5	Humphrey	Cattaraugus	12-3-46
C	5	Mansfield	Cattaraugus	12-3-46
Ċ	8	Mansfield	Cattaraugus	12-3-46
000000	9	Mansfield	Cattaraugus	12-3-46
C	ĺ	Mansfield	Cattaraugus	12-3-46
		East Otto	Cattaraugus	

Dis	trict	Town	County	Date Effective
C	4	Enst Otto Mansfield	Cattaraugus Cattaraugus	12-3-46
C	5	East Otto Ellicottville Mansfield	Cattaraugus Cattaraugus Cattaraugus	12-3-46

FRANKLINVILLE SCHOOL DISTRICT No. 1 Address: Franklinville Supervisory District No. 1 County: Cattaraugus

School Referred to: FRANKLINVILLE CENTRAL SCHOOL

Date of Meeting: June 6, 1944 Date of Designation: May 2, 1944 Began Operating: School Year 1944-45

Vote: 349 For-48 Against-1 Blank or Void

Designation: Central School District No. 1, of the Towns of Franklinville, Farmersville, Lyndon, Humphrey, Ischua, Machias,

Cattaraugus County

				Date
Dist	rict	Town	County	Effective
UF	1	Franklinville	Cattaraugus	6-6 -44
C	2	Franklinville	Cattaraugus	6-6-44
Ċ	3	Franklinville	Cattaraugus	6-6-44
С	5	Franklinville	Cattaraugus	6-6-44
С	7	Franklinville	Cattaraugus	6-6-44
0000000	9	Franklinville	Cattaraugus	6-6 -44
C	10	Franklinville	Cattaraugus	6-6-44
C	12	Franklinville	Cattaraugus	6-6-44
C	б	Franklinville	Cattaraugus	6-6-44
		Ischua	Cattaraugus	
		Lyndon	Cattaraugus	
C	8	Franklinville	Cattaraugus	6-6-44
		Machias	Cattaraugus	
С	11	Franklinville	Cattaraugus	6-6-44
		Lyndon	Cattaraugus	
С	4,	Franklinville	Cattaraugus	6-6-44
		Humphrey	Cattaraugus	
С	1	Lyndon	Cattaraugus	6-6-4 4
CCC	1 2 3	Lyndon	Cattaraugus	6-6-44
C	3	Lyndon	Cattaraugus	6-6-44
		Ischua	Cattaraugus	
С	4,	Lyndon	Cattaraugus	6-6-44
		Farmersville	Cattaraugus	
С	7	Lyndon	Cattaraugus	6-6-44
	,	Franklinville	Cattaraugus	
С	4	Humphrey	Cattaraugus	6-6-44
		Ischua	Cattaraugus	
С	7	Humphrey	Cattaraugus	6-6-44
		Franklinville	Cattaraugus	
CCC	2	Farmersville	Cattaraugus	6-6-44
C	3	Farmersville	Cattaraugus	6-6-44
С	8	Farmersville	Cattaraugus	6-6-44

Dist	rict	Town	County	Date Effective
С	9	Farmersville	Cattaraugus	6-6-44
C	7	Farmersville	Cattaraugus	6-6-44
_	_	Machias	Cattaraugus	
C	1	Ischua	Cattaraugus	6-6-44
Sch	ool di	stricts have been annexed as follows:		
С	12	Machias Franklinville	Cattaraugus Cattaraugus	12-10-49
С	2	Machias	Cattaraugus	9-20-50

HINSDALE SCHOOL DISTRICT No. 1 Address: Hinsdale

Supervisory District No. 1 County: Cattaraugus

School Referred to: HINSDALE CENTRAL SCHOOL

Date of Meeting: June 18, 1934 Date of Designation: June 29, 1934 Began Operating: School Year 1934-35

Vote: 117 For-101 Against-0 Blank or Void

Designation: Central School District No. 1 of the Towns of Hinsdale,

Ischua, Cattaraugus County; Clarksville, Allegany County

The original Central School District embraced the following school districts:

Dist	rict	Town	County	Date Effective
UF	2	Hinsdale	Cattaraugus	6-29-34
UF	10	Hinsdale	Cattaraugus	6-29-34
		Ischua	Cattaraugus	
С	1	Hinsdale	Cattaraugus	6-29-34
		Ischua	Cattaraugus	
С	4	Hinsdale	Cattaraugus	6-29-34
		Clarksville	Allegany	
C	5	Hinsdale	Cattaraugus	6-29-34
С	б	Hinsdale	Cattaraugus	6-29-34
C	7	Hinsdale	Cattaraugus	6-29-34
C	3	Ischua	Cattaraugus	6-29-34
С	7	Ischua	Cattaraugus	6-29-34
		Hinsdale	Cattaraugus	

School districts have been annexed as follows:

С	3	Hinsdale Humphrey	Cattaraugus Cattaraugus	7-1-38
		Ischua	Cattaraugus	
С	4	Ischua	Cattaraugus	9-1-38
C	2	Ischua	Cattaraugus	7-16-45
С	2	Olean	Cattaraugus	10-3-52

The Reorganization Plan provides for an enlarged city school district to embrace the following school districts:

Ole	an, C	City of	Cattaraugus
CS	1	Hinsdale (Hinsdale)	Cattaraugus
C	3	Olean (South Olean)	Cattaraugus
		Portville	Cattaraugus
\mathbf{C}	4	Olean (Windfall Rd.)	Cattaraugus

LITTLE VALLEY SCHOOL DISTRICT No. 1 Address: Little Valley Supervisory District No. 2 County: Cattaraugus

School Referred to: LITTLE VALLEY CENTRAL SCHOOL

Date of Meeting: June 6, 1946
Date of Designation: May 11, 1946
Began Operating: School Year 1946-47

Vote: 281 For-45 Against-0 Blank or Void

Designation: Central School District No. 1 of the Towns of Little Valley, Mansfield, Napoli, New Albion, Cattaraugus County

The original Central School District embraced the following school districts:

				Date
Dist	rict	Town	County	Effective
UF	3	Little Valley	Cattaraugus	6-6-45
		Mansfield	Cattaraugus	
C	1	Little Valley	Cattaraugus	6-6-45
C	2	Little Valley	Cattaraugus	6.6.45
C C C	2 5	Little Valley	Cattaraugus	6-6-45
	6	Little Valley	Cattaraugus	6-6-45
0000	5	Napoli	Cattaraugus	6.6.45
C	6	Napoli	Cattaraugus	6-6-45
	7	Napoli	Cattaraugus	6-6-45
C	4	New Albion	Cattaraugus	6-6-45
		Napoli	Cattaraugus	
		Mansfield	Cattaraugus	
		Little Valley	Cattaraugus	
C	6	Mansfield	Cattaraugus	6-6-45
C	7	Mansfield	Cattaraugus	6-6-45
C	4	Mansfield	Cattaraugus	6-6-45
		New Albion	Cattaraugus	

School districts have been annexed as follows:

C 2	Mansfield	Cattaraugus	5-8-48
(Part of)	East Otto	Cattaraugus	
Č 3	Mansfield	Cattaraugus	5-8-48
(Part of)	Otto	Cattaraugus	
Č 10	Mansfield	Cattaraugus	5-8-48
(Part of)	New Albion	Cattarangus	

CS	1	Little Valley	(Little Valley)	Cattaraugus
CS	1	New Albion	(Cattaraugus)	Cattaraugus

NEW ALBION SCHOOL DISTRICT No. 1 Address: Cattaraugus

Supervisory District No. 3 County: Cattaraugus

School Referred to: CATTARAUGUS CENTRAL SCHOOL

Date of Meeting: June 25, 1946 Date of Designation: June 6, 1946 Began Operating: School Year 1946-47

Vote: 437 For-242 Against-5 Blank or Void

Designation: Central School District No. 1 of the Towns of New Albion,

Dayton, East Otto, Mansfield, Otto, Persia, Leon, Napoli,

Cattaraugus County

				Date
Disti	rict	Town	County	Effective
UF	1	New Albion	Cattaraugus	6-25-46
UF	1	East Otto	Cattaraugus	6-25 -4 6
		Otto	Cattaraugus	
С	2	New Albion	Cattaraugus	6-25-46
С	3	New Albion	Cattaraugus	6-25-46
C C C	5	New Albion	Cattaraugus	6-25- 4 6
\mathbf{C}	6	New Albion	Cattaraugus	6-25-46
		Napoli	Cattaraugus	
С	7	Dayton	Cattaraugus	6-25-46
		Persia	Cattaraugus	
С	8	Dayton	Cattaraugus	6-25-46
		Leon	Cattaraugus	
		New Albion	Cattaraugus	
		Persia	Cattaraugus	
C	3	East Otto	Cattaraugus	6-25-46
CCCC	8	East Otto	Cattaraugus	6-25-46
С	9	East Otto	Cattaraugus	6.25 .4 6
C	6	East Otto	Cattaraugus	6-25-46
		Otto	Cattaraugus	
С	4.	Otto	Cattaraugus	6-2 5-4 6
С	5	Otto	Cattaraugus	6-25-46
C	7	Otto	Cattaraugus	6-25- 4 6
С	2	Otto	Cattaraugus	6-25-46
		East Otto	Cattaraugus	
C	б	Otto	Cattaraugus	6 - 25- 4 6
		East Otto	Cattaraugus	
С	8	Otto	Cattaraugus	6-25-46
		New Albion	Cattaraugus	
		Mansfield	Cattaraugus	
C C	5	Persia	Cattaraugus	6 -25-4 6
С	7	Leon	Cattaraugus	6-25-46
		New Albion	Cattaraugus	

School districts have been annexed as follows:

Gondan			Date
District	Town	County	Effective
C 2	Mansfield	Cattaraugus	5-8-48
(Part of)	East Otto Mansfield	Cattaraugus Cattaraugus Cattaraugus	5-8-48
(Part of) C 10 (Part of)	Mansfield	Cattaraugus Cattaraugus	5-8-48

CS I Little Valley (Little Valley) Cattaraug	CS	1	New Albion	(Cattaraugus)	Cattaraugus
	CS	1	Little Valley	(Little Valley)	Cattaraugus

PROPOSED ENLARGED CITY SCHOOL DISTRICT

OLEAN, CITY OF

OLEAN, CITY OF

Address: Olean

County: Cattaraugus

School Referred to:

Date of Meeting:

Date of Designation:

Began Operating:

Vote:

Designation:

The Reorganization Plan provides for an enlarged city school district to embrace the following school districts:

Date

District Town County Effective
Olean, City of Cattaraugus
C 3 Olean, (South Olean) Cattaraugus
Portville Cattaraugus
C 4 Olean (Windfall Rd.) Cattaraugus
CS 1 Hinsdale (Hinsdale) Cattaraugus

PERSIA SCHOOL DISTRICT No. 1

Address: Gowanda

Supervisory District No. 3

County: Cattaraugus

School Referred to: GOWANDA CENTRAL SCHOOL

Date of Meeting: June 24, 1953 Date of Designation: June 4, 1953

Began Operating: School Year 1953-54

Pote: 662 For-369 Against-14 Blank or Void

Designation: Central School District No. 1 of the Towns of Persia, Dayton, Perrysburg, Otto, Cattaraugus County; Collins, North Collins, Concord, Erie County; Hanover, Chau-

tauqua County

				Date
Dist	rici	Town	County	Effective
UF	1	Persia	Cattaraugus	6-24-53
		Perrysburg	Cattaraugus	
		Collins	Erie	
UF	13	Dayton	Cattaraugus	6-24-53
UF	3	Collins	Erie	
	2	Persia	Cattaraugus	6-24-53
C	4	Persia	Cattaraugus	6 - 24 - 53
C	()	Persia	Cattaraugus	6-24-53
CCCC	3	Persia	Cattaraugus	6-24-53
		Otto	Cattaraugus	
C	1	Perrysburg	Cattaraugus	6-24-53
C	2	Perryaburg	Cattaraugus	6-24-53
(,	3	Perrysburg	Cattaraugus	6-24-53
C	4	Perrysburg	Cattaraugus	6-24-53
ť,	ť,	Perrysburg	Cattaraugus	6-24-53
C	1	Perrysburg	Cattaraugus	6-24-53
	8	Perrysburg	Cattaraugus	6-24-53
C	3	Dayton	Cattaraugus	6-24-53
		Perrysburg	Cattaraugus	
C,	4	Dayton	Cattaraugus	6-24-53
		Persia	Cattaraugus	
C	7	Collins	Erie	
COCC	83	Collins	Erie	6 - 24 - 53
C	9	Collins	Erie	6 - 24 - 53
C	4	Collins	Erie	6-24-53
		Concord	Erie	
C	10	Collins	Erie	6-24-53
		North Collins	Erie	
C	1	Dayton	Cattaraugus	6-24-53
		Perrysburg	Cattaraugus	
		Hanover	Chautauqua	

Dist	ric t	Town	County	Effective
С	9	Perrysburg Dayton	Cattaraugus Cattaraugus	6-24-53

PORTVILLE SCHOOL DISTRICT No. 1

Address: Portville

Supervisory District No. 1

County: Cattaraugus

School Referred to: PORTVILLE CENTRAL SCHOOL

Date of Meeting: June 29, 1945 Date of Designation: June 13, 1945

Began Operating: School Year 1945-46

Vote: 434 For-342 Against 0 Blank or Void

Designation: Central School District No. 1, of the Towns of Portville,

Olean, Cattaraugus County; Genesee, Clarksville, Allegany

County

Die	trict	Town	County	Date Effective
UF	5	Portville	Cattaraugus	6-29-45
C	l	Portville	Cattaraugus	6-29-45
C	4	Portville	Cattaraugus	6-29-45
CCC	6	Portville	Cattaraugus	6-29-45
C	10	Portville	Cattaraugus	6-29-45
C	3	Portville	Cattaraugus	6-29-45
C	2	Portville	Cattaraugus	6-29-45
		Genesee	Allegany	
C	7	Portville	Cattaraugus	6-29-45
		Genesee	Allegany	
C	8	Portvill e	Cattaraugus	6-29-45
		Olean	Cattaraugus	
\mathbf{C}	9	Portville	Cattaraugus	6-29-45
		Clarksville	Allegany	
C	5	Olean	Cattaraugus	6-29-45
C	4. 5	Genesee	Allegany	6-29-45
C	5	Genesee	Allegany	6-29-45
C	5	Clarksville	A Harrana	
.,	J		Allegany	6-29-45
0	~	Genesce	Allegany	
C	7	Clarksville	Allegany	6-29-45
		Genesee	Allegany	

RANDOLPH SCHOOL DISTRICT No. 1 Address: Randolph

Supervisory District No. 3 County: Cattaraugus

School Referred to: RANDOLPH CENTRAL SCHOOL

Date of Meeting: February 11, 1931 Date of Designation: March 6, 1931 Began Operating: School Year 1931-32

Vote: 538 For-372 Against-0 Blank or Void

Designation: Central School District No. 1 of the Towns of Randolph,

Cold Spring, Conewango, Napoli, Cattaraugus County;

Poland, Chautauqua County

The original Central School District embraced the following school districts:

				Date
Dist	rict	Town	County	Effective
UF	1	Randolph	Cattaraugus	3-6-31
UF	3	Randolph	Cattaraugus	3-6-31
		Conewango	Cattaraugus	
		Cold Spring	Cattaraugus	
		Napoli	Cattaraugus	
C	1	Cold Spring	Cattaraugus	3-6-31
C	2	Cold Spring	Cattaraugus	3-6-31
C	4	Cold Spring	Cattaraugus	3-6-31
\mathbf{C}	4	Conewango	Cattaraugus	3-6-31
C	12	Conewango	Cattaraugus	3-6-31
C	5	Conewango	Cattaraugus	3-6-31
		Napoli	Cattaraugus	
C	11	Conewango	Cattaraugus	3-6-31
		Napoli	Cattaraugus	
C	1	Napoli	Cattaraugus	3 . 6.31
C	3	Randolpli	Cattaraugus	3-6-31
C	6	Randolph	Cattaraugus	3-6-31
C	10	Randolph	Cattaraugus	3-6-31
C	2	Randolph	Cattaraugus	3-6-31
		Poland	Chautauqua	
C	7	Randolph	Cattaraugus	3-6-31
		Poland	Chautauqua	

School districts have been annexed as follows:

С	б	Conewango	Cattaraugus	7-1-42
C	8	Randolph	Cattaraugus	10-1-42
С	9	Randolph	Cattaraugus	8-15-47
C	2	Napoli	Cattaraugus	7-1-48
		Cold Spring	Cattaraugus	
C	4	Napoli	Cattarangus	7-20-48

Dis	trict	Town	County	Date Effective
(:	-1.	Randolph	Cattaraugus	10-13-52
		Poland	Chautauqua	
€,	5	Randolph	Cattaraugus	7-1-53
		South Valley	Cattaraugus	
(;	7	Conewango	Cattaraugus	7-30-53
		Leon	Cattaraugus	
		Napoli	Cattaraugus	
C :	8	Conewango	Cattaraugus	6-30 -54
		Ellington	Chautauqua	
C	3	Ellington	Chautauqua	6-30-54
		Poland	Chautauqua	
		Conewango	Cattaraugus	
\mathbf{C}	1	Red House	Cattaraugus	6-30-54
C	ĺ	South Valley	Cattaraugus	6-30-54
\boldsymbol{C}	2	South Valley	Cattaraugus	6-30-54
C	2 3	South Valley	Cattaraugus	6-30-54
Ĝ	1	Conewango	Cattaraugus	9-4-56
C	2	Conewango	Cattaraugus	9-4-56
C.	10	Conewango	Cattaraugus	9-4-56
	•	Leon	Cattaraugus	
C:	3	Elko	Cattaraugus	10.4.57

The Reorganization Plan provides for the addition of the following school districts:

C	3	Cold Spring (Steamburg)	Cattaraugus
		Elko	Cattaraugus
		Red House	Cattaraugus
C	1	Elko (Hotchkiss Run)	Cattaraugus
C	2	Elko (Quaker Run)	Cattaraugus
C	10	South Valley (Pierce)	Cattaraugus
		Elko	Cattaraugus

SALAMANCA, CITY OF

SALAMANCA CITY SCHOOL DISTRICT Address: Salamanca

City Superintendency County: Cattaraugus

School Referred to: SALAMANCA CENTRAL SCHOOL

Date of Meeting: February 25, 1954 Date of Designation: January 20, 1954 Began Operating: School Year 1954-55

Vote: 1,844 For-318 Against-20 Blank or Void

Designation: City School District of the City of Salamanca

				Date
Disti	rict	Town	County	Effective
Salar	manc	a, City of	Cattaraugus	2.25.54
C	3	Salamanca	Cattaraugus	2.25.54
\mathbf{C}	4	Salamanca	Cattaraugus	2-25-54
\mathbf{C}	5	Salamanca	Cattaraugus	2-25-54
\mathbf{C}	1	Salamanca	Cattaraugus	2-25-54
		Little Valley	Cattaraugus	
C	2	Salamanca	Cattaraugus	2.25-54
		Little Valley	Cattaraugus	
		Napoli	Cattaraugus	
C	1	Great Valley	Cattaraugus	2 . 25 .54
		Little Valley	Cattaraugus	
		Salamanca	Cattaraugus	
C	5	Carrollton	Cattaraugus	2-25-54

YORKSHIRE SCHOOL DISTRICT No. 1 Address: Machins Supervisory District No. 1 County: Cattarangm

School Referred to: DELEVAN-MACHIAS CENTRAL SCHOOL

Date of Meeting: June 25, 1941 Date of Designation: June 30, 1941 Regan Operating: School Year 1941-42

Pote: 397 For 36 Against -2 Blank or Void

Redesignation: Central School District No. 1 of the Towns of Yorkshire, 17-27-501 Freedom, Farmersville, Machias, Cattaraugus County:

Arcade, Wyoming County

The original Central School District embraced the following school districts:

and and	第14 章神:			#1
Dan	traca	Town	County	Date Effective
F	4	Yorkshire	Cattaraugus	6-30-41
C .	1	Yorkshire	Cattaraugus	6-30-41
()	**************************************	Yarkahir	Cattaraugus	6-30-41
ľ,		Yorkshire	Cattaraugus	6.3041
1 (5	Y and Madour	Cattaraugus	6-30-41
(*)	24	Youkakier	Cattarangus	6-3041
()	()	Yorkalaire	Callaraugus	6-30-41
(.	4	Yorkshire	Cattoraugus	6-30-41
		Arrach	Wyoming	
		Fredom	(Callaraugua	
("	12	Personal ann	Cattaraugus	6-30-41
(,	11	Farmers ille	Cattaraugus	0-30-41
		fredom	Catteraugus	
100 P	d less	stude have been annexed as	(allows:	
€	(3	Farmers ille	Collaraugus	5.6.49
€,		Vachias	Cattaraugua	5-6-49

K .	€3	stricts have been annexed as follows: Farmersville Cattaraug	us 5.6.49
€,	3	Vachius Cattaraug	
		**	
6 .	4	Machias Caltaraug	
€.	re ii	Machine Catteraug	us 5-6-49
C	10	Machins Cattoraug	us 5-6-49
		Yorkshire Cattaraug	us.
€.	12	Machiae Cattaraug	us 5-6-49
		Farmersville Cattaraug	us.
		Yorkshire Cattaraug	us
1.1	F.	Machiae Cattaraug	us 8-20-49
		Farmersville Cattaraug	us
C ,	C)	Machiaa Cattaraug	us 6-12-50

("Si	Ì	Yorkshire (Delevan Machias)	Catteraugus
(.5	1	Ashford (West Valley)	Caltaraugus

SCHOOL DISTRICTS

OF

CAYUGA COUNTY

All boundary lines and school district numbers refer to existing conditions as of July 1, 1957.

Supervisory

District

Towns

- Aurelius, Cato, Conquest, Genoa, Ira, Locke, Montezuma, Moravia, Niles, Owasco, Sempronius, Springport, Sterling, Summerhill, Venice, Victory
- 2 Brutus, Fleming, Ledyard, Mentz, Scipio, Sennett, Throop

ENLARGED CITY SCHOOL DISTRICT

AUBURN, CITY OF

AUBURN, CITY OF

Address: Aubum

County: Cayuga

School Referred to: ENLARGED CITY SCHOOL DISTRICT OF THE CITY OF AUBURN

Date of Meeting: December 19, 1955

Date of Designation: November 22, 1955 Began Operating: School Year 1956-57

Vote: 440 For-98 Against-3 Blank or Void

Designation: City School District of the City of Auburn

The original Central School District embraced the following school

districts:

Dis	trict	Town	County	Date Effective
Aul	urn,	City of	Cayuga	7-1-56
C	3	Sennett	Cayuga	7-1-56
C	4	Sennett	Cayuga	7-1-56
C	3	Owasco	Cayuga	7-1-56
C	4	Owasco	Cayuga	7-1-56
C	7	Owasco	Cayuga	7-1-56
C,	В	Owasco	Cayuga	7-1-56
C	5	Owasco	Cayuga	7-1-56
		Fleming	Cayuga	
C	4	Fleming	Cayuga	7-1-56
Ç	б	Fleming	Cayuga	7-1-56

The Reorganization Plan provides for the addition of the following school district:

Springport (Union Springs) CS Cayuga

BRUTUS SCHOOL DISTRICT No. 1

Supervisory District No. 2

Address: Weedsport County: Cayuga

School Referred to: WEEDSPORT CENTRAL SCHOOL

Date of Meeting: September 21, 1938
Date of Designation: September 22, 1938
Began Operating: School Year 1939-40

Vote: 767 For-304 Against-2 Blank or Void

Designation: Central School District No. 1 of the Towns of Brutus,

Cato, Conquest, Sennett, Throop, Cayuga County

The original Central School District embraced the following school districts:

				$\it Date$
Dis	trict	Town	County	Effectiv e
UF	2	Brutus	Cayuga	9-22-36
С	4	Brutus	Cayuga	9-22-38
C	5	Brutus	Cayuga	9-22-38
C C	Q	Brutus	Cayuga	9-22-38
С	3	Cato	Cayuga	9-22-38
C	10	Cato	Cayuga	9-22-38
C	5	Conquest	Cayuga	9-22-38
		Cato	Cayuga	
С	2	Sennett ·	Cayuga	9-22-38
		Throop	Cayuga	
С	б	Sennett	Cayuga	9-22-38
		Throop	Cayuga	
C	7	Sennett	Cayuga	9-22-38
		Brutus	Cayuga	
C	б	Throop	Cayuga	9-22-38
		Sennett	Cayuga	
		Brutus	Cayuga	
			• –	

\mathbf{cs}	1	Brutus (Weedsport)	Cayuga
\mathbf{CS}	1	Mentz (Port Byron)	Cayuga

CATO SCHOOL DISTRICT No. 1

Supervisory District No. 1 County: Cayuga

School Referred to: CATO-MERIDIAN CENTRAL SCHOOL

Date of Meeting: June 16, 1938

Date of Designation: July 6, 1938

Began Operating: School Year 1938-39

Vote: 486 For-88 Against-1 Blank or Void

Designation: Central School District No. 1 of the Towns of Cato,

Ira, Conquest, Victory, Sterling, Cayuga County; Lysander, Onondaga County; Butler, Wayne County;

Address: Cato

Hannibal, Oswego County

				Date
Dis	trict	Town	County	Effective
UF	1	Cato	Cayuga	7-6-38
		Ira	Cayuga	
UF	5	Cato	Cayuga	7-6-38
		Ira	Cayuga	
С	2	Cato	Cayuga	7-6-38
CCCCC	2 6 7 9	Cato	Cayuga	7-6-38
C	7	Cato	Cayuga	7-6-38
C	9	Cato	Cayuga	7-6-38
С	4	Cato	Cayuga	7-6-38
		Ira	Cayuga	
С	8	Cato	Cayuga	7-6-38
_		Conquest	Cayuga	
000000000000	2 3 4 5 6	Ira	Cayuga	7-6-38
Č	3	Ira	Cayuga	7-6-38
Č	4	Ira	Cayuga	7-6-38
Č	5	Ira	Cayuga	7-6-38
Č	6	Ira	Cayuga	7-6-38
Č	7	Ira	Cayuga	7-6-38
Č	8	Įra	Cayuga	7-6-38
č	10	Ira	Cayuga	7-6-38
Č	11	<u>I</u> ra	Cayuga	7-6-38
Č	12	Įra	Cayuga	7-6-38
Č	13	Ţra	Cayuga	7-6-3 8
C	14	Ira	Cayuga	7-6-38
		Cato	Cayuga	
^	14	Lysander	Onondaga	
C	14	Conquest	Cayuga	7-6-38
C	1	Conquest	Cayuga	7-6-38
0	0	Victory	Cayuga	
С	8	Conquest	Cayuga	7-6-38
		Victory	Cayuga	

Die	trict	Town	County	Date Effective
C	12	Conquest	Cayuga	7-6-38
С	2	Victory Conquest	Cayuga Cayuga	7-6-38
u	2	Victory	Cayuga	1-0-00
С	4	Ira Conquest	Cayuga Cayuga	7-6-38
_	_	Butler	Wayne	
C	10	Conquest Cato	Cayuga Cayuga	7-6-38
С	3	Victory	Cayuga	7-6-38
С	2	Victory	Cayuga	7-6-38
С	1	Ira Victory	Cayuga Cayuga	7-6-38
	_	Ira	Cayuga	
		Sterling	Cayuga	
		Hannibal	Oswego	
Sch	ool d	istricts have been annexed as follows:		
C	9	Ira	Cayuga	10-31-46
С	4,	Granby Lysander	Oswego Onondaga	9-21-49

GENOA SCHOOL DISTRICT No. 1

Address: Genoa

Supervisory District No. 1

County: Cayuga

School Referred to: GENOA CENTRAL SCHOOL

Date of Meeting: October 5, 1938 Date of Designation: October 8, 1938

Began Operating: School Year 1939-40

Vote: 371 For-151 Against-1 Blank or Void

Designation: Central School District No. 1 of the Towns of Genoa, Venice. Locke, Scipio, Cayuga County; Lansing,

Tompkins County

The original Central School District embraced the following school districts:

UF 6 Genoa Cayuga 10-8-38 Venice Cayuga 10-8-38 C 5 Genoa Cayuga 10-8-38 C 8 Genoa Cayuga 10-8-38 Locke Cayuga 10-8-38 Locke Cayuga 10-8-38 C 13 Genoa Cayuga 10-8-38 Lansing Tompkins Cayuga 10-8-38 C 2 Venice Cayuga 10-8-38 C 3 Venice Cayuga 10-8-38 C 12 Venice Cayuga 10-8-38 C 5 Venice Cayuga 10-8-38					Date
Venice Cayuga C 5 Genoa Cayuga 10-8-38 C 8 Genoa Cayuga 10-8-38 Locke Cayuga 10-8-38 Locke Cayuga 10-8-38 Locke Cayuga 10-8-38 C 13 Genoa Cayuga 10-8-38 Lansing Tompkins Cayuga 10-8-38 C 1 Venice Cayuga 10-8-38 C 2 Venice Cayuga 10-8-38 C 3 Venice Cayuga 10-8-38 C 12 Venice Cayuga 10-8-38 C 5 Venice Cayuga 10-8-38	Dis	trict	Town	County	Effective
Venice Cayuga C 5 Genoa Cayuga 10-8-38 C 8 Genoa Cayuga 10-8-38 Locke Cayuga 10-8-38 Locke Cayuga 10-8-38 Locke Cayuga 10-8-38 C 13 Genoa Cayuga 10-8-38 Lansing Tompkins Cayuga 10-8-38 C 1 Venice Cayuga 10-8-38 C 2 Venice Cayuga 10-8-38 C 3 Venice Cayuga 10-8-38 C 12 Venice Cayuga 10-8-38 C 5 Venice Cayuga 10-8-38	UF	6	Genoa	Cavuga	10-8-38
C 5 Genoa Cayuga 10-8-38 C 8 Genoa Cayuga 10-8-38 Locke Cayuga 10-8-38 Locke Cayuga 10-8-38 Locke Cayuga 10-8-38 Lansing Tompkins Cayuga 10-8-38 C 1 Venice Cayuga 10-8-38 C 2 Venice Cayuga 10-8-38 C 8 Venice Cayuga 10-8-38 C 12 Venice Cayuga 10-8-38 C 5 Venice Cayuga 10-8-38				Cayuga	
Locke Cayuga Cayuga 10-8-38 Locke Cayuga Ca	C	5	Genoa	Cayuga	10-8-38
C P Genoa Cayuga 10-8-38 Locke Cayuga 10-8-38 Locke Cayuga 10-8-38 Lansing Tompkins C 1 Venice Cayuga 10-8-38 C 2 Venice Cayuga 10-8-38 C 8 Venice Cayuga 10-8-38 C 12 Venice Cayuga 10-8-38 C 12 Venice Cayuga 10-8-38 C 5 Venice Cayuga 10-8-38 C 5 Venice Cayuga 10-8-38 Cayuga	C	8	Genoa	Cayuga	
C 9 Genoa Locke Cayuga Cayuga 10-8-38 C 13 Genoa Cayuga Cayuga Cayuga 10-8-38 Lansing Compkins Tompkins C 2 Venice Cayuga				Cayuga	
C 13 Genoa Cayuga 10-8-38 Cayuga Cayuga	C	9	Genoa	Cayuga	10-8-38
C 13 Genoa Lansing Cayuga Tompkins 10-8-38 Tompkins C 1 Venice Cayuga 10-8-38 Cayug				Cayuga	
Lansing Tompkins C 1 Venice Cayuga 10-8-38 C 2 Venice Cayuga 10-8-38 C 8 Venice Cayuga 10-8-38 C 12 Venice Cayuga 10-8-38 C 5 Venice Cayuga 10-8-38	С	13		Cayuga	10-8-38
C 1 Venice Cayuga 10.8-38 C 2 Venice Cayuga 10.8-38 C 8 Venice Cayuga 10.8-38 C 12 Venice Cayuga 10.8-38 C 5 Venice Cayuga 10.8-38			Lansing	Tompkins	
)	C	1		Cayuga	10-8-38
)	Ç	2		Cayuga	10-8-38
)	Ç			Cayuga	10-8-38
)	C	12		Cayuga	10-8-38
Genos	C	5		Cayuga	10-8-38
	_		Genoa	Cayuga	
C 7 Venice Cayuga 10.8.38	C	7		Caynga	10-8-38
Genoa Cayuga	_			Cayuga	
C 10 Venice Cayuga 10-8-38	C	10		Cayuga	10-8-38
Scipio Cayuga			Scipio	Cayuga	

CS	1	Genoa (Genoa)	Cayuga
CS	2	Genoa (King Ferry)	Cayuga
CS	4	Scipio (Sherwood)	Cayuga

GENOA SCHOOL DISTRICT No. 2

Address: King Ferry

Supervisory District No. 1

County: Cayuga

School Referred to: KING FERRY CENTRAL SCHOOL

Date of Meeting: June 3, 1931 Date of Designation: June 22, 1931 Began Operating: School Year 1931-32

Vote: 248 For-86 Against-0 Blank or Void

Designation: Central School District No. 2 of the Towns of Genoa, Venice, Ledyard, Cayuga County; Lansing, Tompkins

County

The original Central School District embraced the following school districts:

n .		m	a .	Date
Dis	trict	Town	County	Effective
UF	2	Genoa	Cayuga	6-22-31
		Venice	Cayuga	
C	10	Genoa	Cayuga	6-22-31
С	11	Genoa	Cayuga	6-22-31
		Lansing	Tompkins	
C	12	Genoa	Cayuga	6-22-31
		Lansing	Tompkins	
C	12	Ledyard	Cayuga	6-22-31
		Genoa	Cayuga	
C	11	Ledyard	Cayuga	6-22-31
		Venice	Cayuga	
C	11	Venice	Cayuga	6-22-31
Č	10	Ledyard	Cayuga	

CS	2	Genoa (King Ferry)	Cayuga
CS	1	Genoa (Genoa)	Cayuga
CS	4	Scipio (Sherwood)	Cayuga

MENTZ SCHOOL DISTRICT No. 1

Address: Port Byron

Supervisory District No. 2

County: Cayuga

School Referred to: PORT BYRON CENTRAL SCHOOL

Date of Meeting: October 16, 1936

Date of Designation: October 22, 1936

Began Operating: School Year 1937.38

Vote: 856 For-368 Against-28 Blank or Void

Designation: Central School District No. 1 of the Towns of Mentz, Montezuma, Brutus, Conquest, Cato, Aurelius, Throop,

Cayuga County

n.	. . .	m	a .	Date
Dist	• -	Town	County	Effective
\mathbf{UF}	1	Mentz	Cayuga	10-22-36
C	2	Mentz	Cayuga	10-22-36
CCC	2 5 3	Mentz	Cayuga	10-22-36
С	3	Mentz	Cayuga	10-22-36
		Montezuma	Cayuga	
Ç	4	Mentz	Cayuga	10-22-36
		Brutus	Cayuga	
С	1	Brutus	Cayuga	10-22-36
		Mentz	Cayuga	
C	6	Conquest	Cayuga	10-22-36
CCC	7	Conquest	Cayuga	10-22-36
С	13	Conquest	Cayuga	10-22-36
_	_	Cato	Cayuga	
CCCCC	1	Montezuma	Cayuga	10-22-36
Č	2 4 7	Montezuma	Cayuga	10-22-36
Č	4,	Montezuma	Cayuga	10-22-36
Č	7	Montezuma	Cayuga	10-22-36
C	3	Montezuma	Cayuga	10-22-36
_	_	Aurelius	Cayuga	
C	5	<u>M</u> ontezuma	Cayuga	10-22-36
_	_	Throop	Cayuga	
С	б	Montezuma	Cayuga	10-22-36
_	_	Mentz	Cayuga	
Č	1	Throop	Cayuga	10-22-36
C	1 5 3	Throop	Cayuga	10-22-36
C	3	Throop	Cayuga	10-22-36
		Brutus	Cayuga	
_		Mentz	Cayuga	
C	4,	Throop	Cayuga	10-22- 36
		Mentz	Cayuga	

School districts have been annexed as follows:

Dis	trict	Town	County	Date Effective
C	3	Conquest	Cayuga	1-2-39
С	2	Throop	Cayuga	7-16-45
С	9	Sayannah	Wayne	7-1-47
		Conquest	Cayuga	

CS	1	Mentz (Port Byron)	Cayuga
CS	1	Brutus (Weedsport)	Cayuga

MORAVIA SCHOOL DISTRICT No. 1

Address: Moravia

Supervisory District No. 1

County: Cayuga

School Referred to: MORAVIA CENTRAL SCHOOL

Date of Meeting: June 27, 1945
Date of Designation: June 8, 1945

Began Operating: School Year 1945-46

Vote: 689 For-333 Against-1 Blank or Void

Redesignation: Central School District No. 1 of the Towns of Moravia, (9-25-53)

Locke, Niles, Sempronius, Venice, Summerhill, Cayuga

County, Skaneateles, Onondaga County

District Town County E	
•	fective
	5-27-45
Locke Cayuga	
C 3 Moravia Cayuga 6 C 4 Moravia Cayuga 6 C 7 Moravia Cayuga 6 C 5 Moravia Cayuga 6	5-27-45
C 4 Moravia Cayuga	5-27-45
C 7 Moravia Cayuga C	5-27-45
	5-27-45
Sempronius Cayuga	
C 2 Moravia Cayuga C	5-27-45
Niles Cayuga	
Sempronius Cayuga	
	5-27-45
Venice Cayuga	
Locke Cayuga 6	5-27-45
C 2 Niles Cayuga 6	5-27-45
	5-27-45
Moravia Cayuga	
C 6 Niles Cayuga 6	5-27-45
C 8 Niles Cayuga 6	5-27-45
C 9 Niles Cayuga	5-27-45
C 10 Niles Cayuga 6	5-27-45
C 12 Niles Cayuga 6	5-27-45
	5-27-45
Sempronius Cayuga	
C 2 Locke Cayuga 6	5-27-45
Summerhill Cayuga	
C 5 Locke Cayuga 6	5-27-45
C 3 Sempronius Cayuga 6	5-27-45
C 5 Sempronius Cayuga 6	5-27-45
	5-27-45
Niles Cayuga	

Dis	trict	Town	County	Date Effective
С	1	Sempronius Summerhill *Homer	Cayuga Cayuga Cortland	6-27-45
С	6	Sempronius Summerhill Moravia Locke	Cayuga Cayuga Cayuga Cayuga	6-27-45
С	8	Sempronius Moravia	Cayuga Cayuga	6-27-45
С	9	Venice Moravia	Cayuga Cayuga	6-27-45
Sch	nool d	istricts have been annexed as follows:		
C	1	Locke	Cayuga	1-15-46
С	3	Niles Skaneateles	Cayuga Onondaga	7-17-47
\sim	7.7	B.7+3	^	~

C	1	Locke	Cayuga	1-15-46
C	3	Niles	Cayuga	7-17-47
		Skaneateles	Onondaga	
C	11	Niles	Cayuga	8-15-47
C	8	Locke	Cayuga	11-25-47
UF	4	Locke	Cayuga	9-30-48
C	1	Niles	Cayuga	4-24-50

The Reorganization Plan provides for the addition of the following school district:

C 4 Niles (Chamberlain)

Cayuga

^{*} No part of Town of Homer in Moravia Central School District. See order dated November 9, 1950, on file in Division of School Financial Aid.

SCIPIO SCHOOL DISTRICT No. 4

Address: Aurora

Supervisory District No. 2

C

6

Scipio

County: Cayuga

School Referred to: SHERWOOD CENTRAL SCHOOL

Date of Meeting: January 9, 1926

Date of Designation: January 29, 1926
Began Operating: School Year 1926-27

Vote: 105 For-28 Against-0 Blank or Void

Designation: Central School District No. 4 of the Towns of Scipio, Venice, Ledyard, Cayuga County

The original Central School District embraced the following school districts:

Dis	trict	Town	County	Date Effective
C	5	Scipio	Cayuga	Ĩ-29 -2 6
C	4	Scipio	Cayuga	1-29-26
		Venice	Cayuga	
C	11	Scipio	Cayuga	1-29-26
		Ledyard	Cayuga	
C	12	Scipio	Cayuga	1-29-26
		Ledyard	Cayuga	
		Venice	Cayuga	
С	3	Venice	Cayuga	1-29-26
		Ledyard	Cayuga	
C	4	Venice	Cayuga	1-29-26
		Ledyard	Cayuga	

		Ledyard	Cayuga	
Sch	ool d	istricts have been annexed as follows:		
С	3	Ledyard	Cayuga	8-21-36
		Scipio Scipio	Cayuga	
С	1	Scipio	Cayuga	5-1-37
Ç	10	Scipio	Cayuga	5-13-37
occccc	6	Venice	Cayuga	7-1-39
С		Scipio	Cayuga	1-20-41
C	8 3 7	Scipio	Cayuga	2-18-4 3
С	7	Scipio	Cayuga	10-28-46
UF	6	Ledyard	Cayuga	9-25-47
С	4	Ledyard	Cayuga	9-25-47
CCCC	4, 5	Ledyard	Cayuga	9-25-47
C	7	Ledyard	Cayuga	9-25-47
C	13	Scipio	Cayuga	11-26-48
		Venice	Cayuga	
C	14	Scipio	Cayuga	10-20-50
		Venice	Cayuga	

Cayuga

6-30-55

The Reorganization Plan provides for the addition of the following school districts:

Dist	rict	Town	County	Date Effective
C	5	Ledyard (Barbers Corners)	Cayuga	
\mathbf{C}	8	Ledyard (Chapel Corner)	Cayuga	
\mathbf{C}	2	Scipio (Wyckoff)	Cayuga	

\mathbf{CS}	4.	Scipio (Sherwood)	Cayuga
\mathbf{cs}	1	Genoa (Genoa)	Cayuga
\mathbf{CS}	2	Genoa (King Ferry)	Cayuga

SPRINGPORT SCHOOL DISTRICT No. 1 Address: Union Springs

Supervisory District No. 1

County: Cayuga

School Referred to: UNION SPRINGS CENTRAL SCHOOL

Date of Meeting: November 22, 1935 Date of Designation: December 12, 1935 Began Operating: School Year 1936-37

Vote: 597 For-195 Against -- 0 Blank or Void

Designation: Central School District No. 1 of the Towns of Springport, Fleming, Aurelius, Ledyard, Scipio, Cayuga County

				Date
District		Town	County	Effective
UF	2	Springport	Cayuga	12-12-35
0000	1	Fleming	Cayuga	12-12-35
С	2	Fleming	Cayuga	12-12-35
C	2 5 5	Fleming	Cayuga	12-12-35
С	5	Aurelius	Cayuga	12-12-35
		Fleming	Cayuga	
00000	1	Springport	Cayuga	12-12-35
C	4 5 7 3	Springport	Cayuga	12-12-35
\mathbf{C}	5	Springport	Cayuga	12-12-35
C	7	Springport	Cayuga	12-12-35
C	3	Springport	Cayuga	12-12-35
		Fleming	Cayuga	
С	6	Springport	Cayuga	12-12-35
		Ledyard	Cayuga	
C	8	Springport	Cayuga	12-12-35
		Aurelius	Cayuga	
C	2	Ledyard	Cayuga	12-12-35
3 :	9	Scipio	Cayuga	12-12-35
		Springport	Cayuga	
		Fleming	Cayuga	
Scho	ol di	stricts have been annexed as follows:		
UF	4	Aurelius	Cayuga	5-12-50
č	ĩ	Aurelius	Cayuga	5-12-50
00000	$\hat{\mathfrak{z}}$	Aurelius	Cayuga	5-12-50
č	6	Aurelius	Cayuga	5-12-50
č	7	Aurelius	Cayuga	5-12-50
č	8	Aurelius	Cayuga	5-12-50
J	Ü	Throop	Cayuga	0-12-00
		Montezuma	Cayuga	
С	9	Aurelius	Cayuga	5-12-50
~		Springport	Cayuga	J-12-00
		Fleming	Cayuga	
		v www.riD	Jajuga	

Dist	rict	Town	County	Date Effective
C	2	Aurelius	Cayuga	5-12-50
С	3	Throop Fleming Scipio	Cayuga Cayuga Cayuga	6-2-50
С	1	Ledyard	Cayuga	8-30-52

The Reorganization Plan provides for the annexation of—CS 1 Springport (Union Springs) Cayuga to Auburn Enlarged City School District, Cayuga County.

SCHOOL DISTRICTS

OF

CHAUTAUQUA COUNTY

All boundary lines and school district numbers refer to existing conditions as of July 1, 1957.

Supervisory

District	1 owns			
1	Chautauqua, Mina, Portland, Ripley, Sherman, Westfield			
2	Busti, Carroll, Clymer, Ellicott, Ellington, French Creek Harmony, Kiantone, North Harmony, Poland			
3	Arkwright, Charlotte, Cherry Creek, Ellery, Gerry, Hanover, Pomfret, Sheridan, Stockton, Villenova			

BUSTI SCHOOL DISTRICT No. 1

Address: Jamestown

Supervisory District No. 2

County: Chautauqua

School Referred to: SOUTHWESTERN CENTRAL SCHOOL

Date of Meeting: June 28, 1947 Date of Designation: June 7, 1946 Began Operating: School Year 1947-48

Vote: 241 For-192 Against-3 Blank or Void

Designation: Central School District No. 1 of the Towns of Busti, Elli.

cott, Harmony, Chautauqua County

Dist	rict	Town	County	Date Effective
	_			
UF	1	Busti	Chautauqua	6-28-47
UF	3	Ellicott	Chautauqua	6-28-47
		Busti	Chautauqua	·
C	- 3	Busti	Chautauqua	6-28-47
\mathbf{C}	4.	Busti	Chautauqua	6-28-47
C	5	Busti	Chautauqua	6-28-47
C	G	Busti	Chautauqua	6-28-47
C	8	Busti	Chautauqua	6-28-47
\mathbf{C}	9	Busti	Chautauqua	6-28-47
C	10	Busti	Chautauqua	6 - 28 - 47
\mathbf{c}	11	Busti	Chautauqua	6-28-47
C	12	Busti	Chautauqua	6-28-47
C	2	Busti	Chautauqua	6-28-47
		Harmony	Chantauqua	4,
C	8	Ellicott	Chautauqua	6-28-47
		Busti	Chautauqua	

CARROLL SCHOOL DISTRICT No. 1

Address: Frewsburg
Supervisory District No. 2

County: Chautaugua

School Referred to: FREWSBURG CENTRAL SCHOOL

Date of Meeting: April 24, 1948

Date of Designation: December 15, 1947 Began Operating: School Year 1948-49

Vote: 507 For-207 Against-1 Blank or Void

Designation: Central School District No. 1 of the Towns of Carroll,

Kiantone, Poland, Busti, Chautauqua County; South

Valley, Cattaraugus County

The original Central School District embraced the following school districts:

			Date
rict	Town	County	Effective
2	Carroll	Chautauqua	4-24-48
1	Carroll	Chautauqua	4-24-48
3	Carroll	Chautauqua	4.24.48
4	Carroll	Chautauqua	4-24-48
5	Carroll	Chautauqua	4-24-48
	South Valley	Cattaraugus	
б	Carroll	Chautauqua	4 - 24 - 48
	South Valley	Cattaraugus	
7	Carroll	Chautauqua	4-24-48
	South Valley	Cattaraugus	
8	Carroll	Chautauqua	4-24-48
	South Valley	Cattaraugus	
1	Kiantone	Chautauqua	4-24-48
2	Kiantone	Chautauqua	4-24-48
4	Kiantone	Chautauqua	4-24-48
	Busti	Chautauqua	
5	Kiantone	Chautauqua	4-24-48
	Busti	Chautauqua	
2	Poland	Chautauqua	4-24-48
	Carroll	Chautauqua	
3	Poland	Chautauqua	4-24-48
	Carroll	Chautauqua	
	2 1 3 4 5 6 7 8 1 2 4 5	2 Carroll 1 Carroll 3 Carroll 4 Carroll 5 Carroll South Valley 6 Carroll South Valley 7 Carroll South Valley 8 Carroll South Valley 1 Kiantone 2 Kiantone 4 Kiantone Busti 5 Kiantone Busti 2 Poland Carroll 3 Poland	2 Carroll Chautauqua 1 Carroll Chautauqua 3 Carroll Chautauqua 4 Carroll Chautauqua 5 Carroll Chautauqua 5 Carroll Chautauqua 6 Carroll Chautauqua 7 Carroll Chautauqua 8 South Valley Cattaraugus 7 Carroll Chautauqua 8 Carroll Chautauqua 9 Cartoll Chautauqua 9 Cattaraugus 1 Kiantone Chautauqua 2 Kiantone Chautauqua 4 Kiantone Chautauqua 5 Kiantone Chautauqua 6 Chautauqua 7 Chautauqua 8 Chautauqua 8 Chautauqua 9 Chautauqua 1 Chautauqua 2 Chautauqua 3 Poland Chautauqua

The Reorganization Plan provides for the annexation of—CS 1 Carroll (Frewsburg) Chautauqua to Jamestown Enlarged City School District, Chautauqua County.

CHARLOTTE SCHOOL DISTRICT No. 1

Address: Sinclairville
Country Charter

Supervisory District No. 3 County: Chautauqua

School Referred to: CASSADAGA VALLEY CENTRAL SCHOOL

Date of Meeting: September 6, 1938 Date of Designation: September 10, 1938 Began Operating: School Year 1939-40

Vote: 519 For-183 Against-2 Blank or Void

Designation: Central School District No. 1 of the Towns of Charlotte,

Gerry, Stockton, Arkwright, Pomfret, Ellery, Cherry

Creek, Ellicott, Ellington, Chautauqua County

				Date
Dist	rict	Town	County	Effective
UF	3	Charlotte	Chautauqua	9-10-38
		Gerry	Chautauqua	
UF	1	Gerry	Chautauqua	9-10-38
UF	3	Stockton	Chautauqua	9-10-38
UF	7	Stockton	Chautauqua	9-10-38
		Charlotte	Chautauqua	
		Arkwright	Chautauqua	
		Pomfret	Chautauqua	
С	2	Charlotte	Chautauqua	9-10-38
Č C	6	Charlotte	Chautauqua	9-10-38
С	1	Charlotte	Chautauqua	9-10-38
		Stockton	Chautauqua	
С	9	Charlotte	Chautauqua	9-10-38
_		Stockton	Chautauqua	
С	4,	Charlotte	Chautauqua	9-10-38
_		Arkwright	Chautauqua	
С	8	Charlotte	Chautauqua	9-10-38
_		Arkwright	Chautauqua	
С	11	Charlotte	Chautauqua	9-10-38
^	_	Arkwright	Chautauqua	
C	5	Charlotte	Chautauqua	9-10-38
_	_	Cherry Creek	Chautauqua	
C	7	Charlotte	Chautauqua	9-10-38
		Gerry	Chautauqua	
0	10	Cherry Creek	Chautauqua	
С	10	Charlotte	Chautauqua	9-10-38
		Gerry	Chautauqua	
^	_	Stockton	Chautauqua	
Ü	2	Gerry	Chautauqua	9-10-38
0000	4.	Gerry	Chautauqua	9-10-38
<u>, </u>	6	Gerry	Chautauqua	9-10-38
C	8	Gerry	Chautauqua	9-10-38

				Date
Dis	trict	Town	County	Effective
C	3	Gerry	Chautauqua	9-10-38
		Ellicott	Chautauqua	
C	5	Gerry	Chautauqua	9-10-38
		Ellington	Chautauqua	
C	7	Gerry	Chautauqua	9-10-38
		Ellery	Chautauqua	
C	4,	Stockton	Chautauqua	9-10-38
С	9	Stockton	Chautauqua	9-10-38
C	5	Stockton	Chautauqua	9-10-38
		Ellery	Chautauqua	
C	6	Stockton	Chautauqua	9-10-38
		Pomfret	Chautauqua	
С	8	Stockton	Chautauqua	9-10-38
		Gerry	Chautauqua	
		Ellery	Chautauqua	
CCCC	5	Arkwright	Chautauqua	9-10-38
С	7	Arkwright	Chautauqua	9-10-38
С	12	Ellery	Chautauqua	9-10-38
С	6	Pomfret	Chautauqua	9-10-38
С	12	Pomfret	Chautauqua	9-10-38
		Stockton	Chautauqua	
Sch	ool di	istricts have been annexed as follows:		
C	4,	Ellington	Chautauqua	8-26-48
		Cherry Creek	Chautauqua	
C	14,	Pomfret	Chautauqua	7.3-56

CHAUTAUQUA SCHOOL DISTRICT No. 1 Address: Mayville

Supervisory District No. 1 County: Chautauqua

School Referred to: MAYVILLE CENTRAL SCHOOL

Date of Meeting: June 29, 1938
Date of Designation: July 19, 1938
Began Operating: School Year 1938-39

Vote: 611 For-214 Against-5 Blank or Void

Designation: Central School District No. 1 of the Towns of Chautauqua, Stockton, Westfield, Portland, Ellery, Chautauqua County

The original Central School District embraced the following school districts:

Dis	trict	Town	County	Date Effective
UF		Chautauqua	Chautauqua	7-19-38
C	1		Chantauqua	7-19-38
Č	6	Chautauqua	Chautauqua	
C	7	Chautauqua	Chautauqua	7-19-38
C	11	Chautauqua	Chautauqua	7-19-38
Č	12	Chautauqua	Chantauqua	7-19-38
C	13	Chautauqua	Chantauqua	7-19-38
C	18	Chautauqua	Chautauqua	7-19-38
C	19	Chautaugua	Chautauqua	7-19-38
C	2	Chautauqua	Chautauqua	7-19-38
		Stockton	Chautauqua	
\mathbf{C}	14	Chautauqua	Chautauqua	7-19-38
		Stockton	Chautauqua	
\mathbf{C}	5	Chautauqua	Chautauqua	7-19-38
1		Westfield	Chautauqua	
		Portland	Chautauqua	
C	8	Chautauqua	Chautauqua	7-19-38
.,	.,	Portland	Chautauqua	1-13-00
\mathbf{C}	20	Chautauqua	Chautauqua	7-19-38
(,	20	Portland	Chautauqua	1-19-00
С	זב		Chautauqua	7 10 20
C	15	Chautauqua	Chautauqua	7-19-38
		Portland	Chautauqua	
_	_	Stockton	Chautauqua	
С	9	Chautauqua	Chautauqua	7-19-38
		Ellery	Chautauqua	
Sch	ool di	strict has been annexed as follows:		
2011		Carlar as been differed as follows:	Charakanana	0.00.42

C	1	Stockton	Chautauqua	9-29-43
		Ellery	Chautauqua	

CS	1	Chautauqua	(Mayville)	Chautauqua
CS	2		(Chautauqua)	Chautauqua

CHAUTAUQUA SCHOOL DISTRICT No. 2

Supervisory District No. 1

**County: Chautauqua County: Chautauqua

School Referred to: CHAUTAUOUA CENTRAL SCHOOL

Date of Meeting: June 27, 1938
Date of Designation: July 20, 1938

Began Operating: School Year 1938-39

Vote: 287 For-7 Against—1 Blank or Void

Designation: Central School District No. 2 of the Towns of Chautaugua.

North Harmony, Chautaugua County

The original Central School District embraced the following school districts:

		m		Date
Dist	trict	Town	County	Effective
UF	3	Chautauqua	Chautauqua	7-20-38
		North Harmony	Chautauqua	
C	4	Chautauqua	Chautauqua	7-20-38
C	16	Chautauqua	Chautauqua	7-20-38
		North Harmony	Chautauqua	
C	2	North Harmony	Chautauqua	7-20-38
C	5	North Harmony	Chautauqua	7-20-38
C	8	North Harmony	Chautauqua	7-20-38
C	4	North Harmony	Chautauqua	7-20 - 38
		Chautauqua	Chautauqua	

School district has been annexed as follows:

C 1 North Harmony Chautauqua 7-18-39

CS	2		(Chautauqua)	Chautauqua
CS	1	Chantaugua	(Mayville)	Chautaugua

CHERRY CREEK SCHOOL DISTRICT No. 1 Address: South Dayton Supervisory District No. 3 County: Chautauqua

School Referred to: PINE VALLEY CENTRAL SCHOOL

Date of Meeting: June 2, 1948

Date of Designation: April 28, 1948
Began Operating: School Year 1948-49

Vote: 542 For-221 Against-3 Blank or Void

Designation: Central School District No. 1 of the Towns of Cherry Creek, Villenova, Ellington, Charlotte, Arkwright, Chautauqua County; Dayton, Leon, Conewango, New Albion, Cattaraugus County

				Date
Dis	trict	Town	Gounty	Effective
UF	1	Cherry Creek	Chautauqua	6-2-48
UF	9	Dayton	Cattaraugus	6-2-48
		Cherry Creek	Chautauqua	
		Leon	Cattaraugus	
		Villenova	Chautauqua	
\mathbf{C}	1	Ellington	Chautauqua	6-2-48
		Cherry Creek	Chautauqua	
C	9	Ellington	Chautauqua	6-2-48
		Conewango	Cattaraugus	
00000	2	Cherry Creek	Chautauqua	6-2-48
C	3	Cherry Creek	Chautauqua	6-2-48
Č	6	Cherry Creek	Chautauqua	6-2-48
C	7	Cherry Creek	Chautauqua	6-2-48
C	4	Cherry Creek	Chautauqua	6-2-48
		Villenova	Chautauqua	
~	_	Charlotte	Chautauqua	
C	5	Cherry Creek	Chautauqua	6-2-48
_	_	Charlotte	Chautauqua	
C	8	Cherry Creek	Chautauqua	6-2-48
_		Ellington	Chautauqua	
С	10	Cherry Creek	Chautauqua	6-2-48
~		Villenova	Chautauqua	
C	1	Arkwright	Chautauqua	6-2-48
~		Villenova	Chautauqua	
Č	1	Villenova	Chautauqua	6-2-4 8
č	2	Villenova	Chautauqua	6-2-48
000000	2 3 5 8	Villenova	Chautauqua	6-2-48
č	5	Villenova	Chautauqua	6-2-48
Č		Villenova	Chautauqua	6-2-48
C	10	Villenova	Chautauqua	6-2-4 8

I) is l	rict	Town	County	Date Effective
C	6	Villenova	Chautauqua	6-2-48
		Cherry Creek	Chautauqua	
C	5	Dayton	Cattaraugus	6-2-48
C	6	Dayton	Cattaraugus	6-2-48
C	б	Leon	Cattaraugus	6 - 2 - 48
C	2	Leon	Cattaraugus	6-2-48
		Conewango	Cattaraugus	
C	5	Leon	Cattaraugus	6-2-48
		New Albion	Cattaraugus	
C	9	Leon	Cattaraugus	б -2-4 8
		Dayton	Cattaraugus	

CLYMER SCHOOL DISTRICT No. 1

Address: Clymer

Supervisory District No. 2

County: Chautauqua

School Referred to: CLYMER CENTRAL SCHOOL

Date of Meeting: October 21, 1935

Date of Designation: October 28, 1935

Began Operating: School Year 1936-37

Vote: 373 For- 182 Against-2 Blank or Void

Designation: Central School District No. 1 of the Towns of Clymer,

Harmony, French Creek, Chautauqua County

The original Central School District embraced the following school districts:

Disti	ict	Town	County	Date Effective
UF	3	Clymer	Chantanqua	10-28-35
Č	ì	Clymer	Chantauqua	10-28-35
C	2	Clymer	Chautauqua	10-28-35
\mathbf{c}	5	Clymer	Chautanqua	10-28-35
C	6	Clymer	Chautauqua	10-28-35
C	4	Clymer	Chantauqua	10-28-35
		Harmony	Chautauqua	
C	3	French Creek	Chautauqua	10-28-35
C	4	French Creek	Chautauqua	10-28-35
C	6	French Creek	Chautauqua	10-28-35
C	8	French Creek	Chautauqua	10-28-35
C	5	French Creek	Chautauqua	10-28-35
		Clymer	Chautauqua	

School districts have been annexed as follows:

,				
UF	1	Mina	Chautauqua	3-26-42
C	8	Mina	Chautauqua	3-26-42
\mathbf{c}	13	Mina	Chautauqua	3-26-42
C	10	Mina	Chautauqua	3-26-42
Č	2	French Creek	Chautauqua	3-26-42
Č	7	Mina	Chautauqua	10-3-42
-	·	French Creek	Chautauqua	
C	7	French Creek	Chautauqua	12-11-42
č	à	French Creek	Chautauqua	10-20-43

The Reorganization Plan provides for the addition of the following school district:

C 1 French Creek (Golding) Chautauqua

Dist	rict	Town	County Effective	
\mathbf{CS}	1	Clymer (Clymer)	Chautaugua	
\mathbf{cs}	1	Harmony (Panama)	Chautauqua	
\mathbf{cs}	1	Sherman (Sherman)	Chautauqua	

PROPOSED ENLARGED CITY SCHOOL DISTRICT

DUNKIRK, CITY OF

DUNKIRK, CITY OF

Address: Dunkirk County: Chautaugua

School Referred to:

Date of Meeting:

Date of Designation:

Began Operating:

Vote:

Designation:

The Reorganization Plan provides for an enlarged city school

district to embrace the following school districts:

Date District Town County Effective Dunkirk, City of Chautauqua

1 Sheridan (Herrick) Chautaugua

ELLERY SCHOOL DISTRICT No. 1

Address: Bemus Point

Supervisory District No. 3

County: Chautauqua

School Referred to: BEMUS POINT CENTRAL SCHOOL

Date of Meeting: November 16, 1937 Date of Designation: November 30, 1937 Began Operating: School Year 1938-39

Vote: 559 For-144 Against-2 Blank or Void

Redesignation: Central School District No. 1 of the Towns of Ellery,

(10-19-49) Ellicott, Gerry, Chautauqua County

				Date
Dist	rict	Town	County	Effective
UF	4	Ellery	Chautauqua	11-30-37
Ċ	1	Ellery	Chautauqua	11-30-37
С	2	Ellery	Chautauqua	11-30-37
С	3	Ellery	Chautauqua	11-30-37
С	5	Ellery	Chautauqua	11-30-37
C	6	Ellery	Chautauqua	11-30-37
C	7	Ellery	Chautauqua	11-30-37
Ċ	11	Ellery	Chautauqua	11-30-37
С	13	Ellery	Chautauqua	11-30-37
		Ellicott	Chautauqua	
C	9	Ellery	Chautauqua	11-30-37
		Gerry	Chautauqua	
		Ellicott	Chautauqua	
С	2	Ellicott	Chautauqua	11-30-37
C	9	Ellicott	Chautauqua	11-30-37
		Ellery	Chautauqua	
*C	1	Stockton	Chautauqua	11-30-37
		Ellery	Chautauqua	

^{*} Transferred to CS 1 Chautauqua (Mayville) 9-29-43.

ELLICOTT SCHOOL DISTRICT No. 1

Address: Falconer

Supervisory District No. 2

County: Chautauqua

School Referred to: FALCONER CENTRAL SCHOOL

Date of Meeting: January 17, 1948

Date of Designation: April 29, 1946

Began Operating: School Year 1948-49

Fore: 499 For--212 Against--0 Blank or Void

Designation: Central School District No. 1 of the Towns of Ellicott, Ellington, Poland, Gerry, Carroll, Chautauqua County

				Date
Dist	rîcl	Town	County	Effective
UF	G	Ellicott	Chautauqua	1-17-48
UF	$\frac{2}{4}$	Ellington	Chautauqua	1-17-48
C	4	Ellicott	Chautauqua	1-17-48
\mathbf{C}	10	Ellicott	Chautauqua	1-17-48
C	1	Ellicott	Chautauqua	1-17-48
		Gerry	Chautauqua	
C	5	Ellicott	Chautauqua	1-17-48
		Gerry	Chautauqua	
(",	7	Ellicott	Chautauqua	1.17.48
		Carroll	Chautauqua	
		Poland	Chautaugua	
C	5	Poland	Chautauqua	1.17.48
C	6	Poland	Chautauqua	1.17.48
C	1	Poland	Chautauqua	1-17-48
		Carroll	Chautauqua	
C	8	Poland	Chautaugua	1-17-48
		Ellicott	Chautauqua	
C	9	Poland	Chautauqua	1-17-48
		Ellington	Chautauqua	
C	10	Poland	Chautaugua	1-17-48
		Ellington	Chautauqua	
C	7	Ellington	Chautauqua	1.17-48
C	10	Ellington	Chautauqua	1-17-48
CCCC	12	Ellington	Chautauqua	1-17-48
C	6	Ellington	Chautauqua	1-17-48
		Gerry	Chautauqua	3 30 40
C	11	Ellington	Chautauqua	1-17-48
		Gerry	Chautauqua	
		Poland	Chautauqua	

HANOVER SCHOOL DISTRICT No. 1

Address: Silver Creek

Supervisory District No. 3 County: Chaulauqua

School Referred to: SILVER CREEK CENTRAL SCHOOL

Date of Meeting: May 15, 1956 Date of Designation: April 11, 1956 Began Operating: School Year 1956-57

Vote: 763 For-450 Against-15 Blank or Void

Designation: Central School District No. 1 of the Towns of Hanover,

Sheridan, Chautauqua County; Brant, Eric County

The original Central School District embraced the following school districts:

				Date
Dist	rict	Town	County	Effective
UF	8	Hanover	Chautauqua	5-15-56
		Sheridan	Chautauqua	
UF	14	Hanover	Chautauqua	5-15-56
		Brant	Erie	
C	1	Hanover	Chautauqua	5-15 <i>-</i> 56
C	2	Hanover	Chautauqua	5-15-56
C	7	Hanover	Chautauqua	5-1 <i>5-</i> 56
C	9	Hanover	Chautauqua	5-15-56
С	11	Hanover	Chautauqua	5-15-56
С	2	Sheridan	Chautauqua	5-15-56
C	3	Sheridan	Chautauqua	5-15-56
C	б	Sheridan	Chautauqua	5 - 15-56
С	5	Sheridan	Chautauqua	5-15-56
		Hanover	Chautauqua	

CS	1	Hanover (Silver Creek)	Chautauqua
CS	3	Hanover (Forestville)	Chautauqua

HANOVER SCHOOL DISTRICT No. 3

Address: Forestville
Supervisory District No. 3

County: Chautaugua

School Referred to: FORESTVILLE CENTRAL SCHOOL

Date of Meeting: October 19, 1938

Date of Designation: November 14, 1938 Began Operating: School Year 1939-40

Vote: 300 For-192 Against-2 Blank or Void

Designation: Central School District No. 3 of the Towns of Hanover,

Sheridan, Arkwright, Villenova, Chautauqua County;

Perrysburg, Cattaraugus County

				Date
Dis i	trict	Town	County	Effective
UF	16	Hanover	Chautauqua	11-14-38
		Sheridan	Chautauqua	
C	3	Hanover	Chautauqua	11-14-38
С	4	Hanover	Chautauqua	11-14-38
С	5	Hanover	Chautauqua	11-14-38
С	б	Hanover	Chautauqua	11-14-3B
C	10	Hanover	Chautauqua	11-14-38
C	12	Hanover	Chautauqua	11-14-38
C	13	Hanover	Chautauqua	11-14-38
000000000	15	Hanover	Chautauqua	11-14-38
С	4	Sheridan	Chautauqua	11-14-38
		Hanover	Chautauqua	
Ç	10	Sheridan	Chautauqua	11-14-38
		Arkwright	Chautauqua	
С	б	Arkwright	Chautauqua	11-14-38
CCC	8	Arkwright	Chautauqua	11-14-38
С	3	Arkwright	Chautauqua	11-14-38
		Villenova	Chautauqua	
C	4	Arkwright	Chautauqua	11-14-38
		Hanover	Chautauqua	
		Sheridan	Chautauqua	
С	4	Villenova	Chautauqua	11-14-38
CCC	7	Villenova	Chautauqua	11-14-38
С	11	Villenova	Chautauqua	11-14-38
		Hanover	Chautauqua	
\mathbf{C}	12	Villenova	Chautauqua	11-14-38
		Hanover	Chautauqua	
		Arkwright	Chautauqua	
C	5	Perrysburg	Cattaraugus	11-14-38

School district has been annexed as follows:

				Date
Dist	rict	Town	County	Effective
C	9	Sheridan	Chautauqua	4-4-52

The Reorganization Plan provides for the following central school combination:

CS 3 Hanover (Forestville) Chautauqua CS 1 Hanover (Silver Creek) Chautauqua

HARMONY SCHOOL DISTRICT No. 1

Address: Panama

Supervisory District No. 2

County: Chautauqua

School Referred to: PANAMA CENTRAL SCHOOL

Date of Meeting: September 30, 1938

Date of Designation: September 30, 1938 Regan Operating: School Year 1939-40

Tote: 358 For 319 Against 3 Blank or Void

Designation: Central School District No. 1 of the Towns of Harmony, North Harmony, Sherman, Clymer, Chautauqua County

The original Central School District embraced the following school districts:

		***		Date
Dist	rict	Town	County	Effective
I.L	2	Harmony	Chautauqua	9-30-38
UF	ŧ,	Harmony	Chautauqua	9-30-38
		North Harmony	Chautauqua	
(.;	4.	Harmony	Chautauqua	9-30-38
(;	5	Harmony	Chautauqua	9-30-38
C	7	Harmony	Chautauqua	9-30-38
C.	25	Harmony	Chautauqua	9-30-38
C	9	Harmony	Chautauqua	9-30-38
C.	1	Harmony	Chautauqua	9-30-38
		North Harmony	Chautauqua	
\mathbf{C}	3	Harmony	Chautauqua	9-30-38
		North Harmony	Chautauqua	
\mathbf{C}	(3)	North Harmony	Chautauqua	9-30-38
C	7	North Harmony	Chautauqua	9.30.38
		Sherman	Chautauqua	
\boldsymbol{C}	8	Clymer	Chautauqua	9-30-38
		Harmony	Chautauqua	
		•	•	

School district has been annexed as follows:

UF	3	North Harmony	Chautauqua	9-26-56
		Busti	Chautauqua	
		Harmony	Chautauqua	

CS	1	Harmony (Panama)	Chautaugua
CS	1	Clymer (Clymer)	Chautauqua
\mathbf{cs}	1	Sherman (Sherman)	Chautauqua

ENLARGED CITY SCHOOL DISTRICT

JAMESTOWN, CITY OF

JAMESTOWN, CITY OF

Address: Jamestown

County: Chautauqua

School Referred to: JAMESTOWN ENLARGED CITY SCHOOL

DISTRICT

Date of Meeting: July 23, 1956
Date of Designation: June 6, 1956
Began Operating: School Year 1956-57
Vote: 72 For—3 Against—0 Blank or Void

Designation: City School District of the City of Jamestown

The original City School District embraced the following school districts:

District	Town	County	Date Effective
Jamestow	n, City of	Chautauqua	8-1-56
C 7	Busti	Chautauqua	8-1-56
	Ellicott	Chautauqua	
	Kiantone	Chautauqua	

The Reorganization Plan provides for the addition of the following school district:

CS 1 Carroll (Frewsburg) Chautaugua

Note: CD 3 Kiantone Ellicott Carroll Chautauqua County, annexed to City of Jamestown, 7-1-48

By Act of Legislature (Chapter 523, of the Laws of 1956), City of Jamestown became an enlarged city school district.

PROPOSED CENTRAL SCHOOL DISTRICT

FREDONIA, VILLAGE OF

POMFRET SCHOOL DISTRICT No.

Address: Fredonia County: Chautauqua

Supervisory District No.

School Referred to:

Date of Meeting:

Date of Designation:

Began Operating:

Vote:

Designation:

The Reorganization Plan provides for a central school district to embrace the following school districts:

				Date
Distr	ict	Town	County	Effective
IUF	8	Pomfret (Village of Fredonia)	Chautauqua	
C	1	Pomfret (Pomfret 1)	Chautauqua	
C	2	Pomfret (Salhoff)	Chautauqua	
C	5	Pomfret (Wise)	Chautauqua	
C	11	Pomfret (Berry Road)	Chautauqua	
C	16		Chautauqua	
\mathbf{C}	4	Pomfret (Laona)	Chautauqua	
		Arkwright	Chautauqua	
\mathbf{C}	7	Pomfret (Shumla)	Chautauqua	
		Arkwright	Chautauqua	
C	9	Pomfret (Van Buren)	Chautauqua	
		Portland	Chautauqua	
\mathbf{C}	7	Sheridan (Sheridan 7)	Chautauqua	
\mathbf{C}	8	Sheridan (Sloan)	Chautauqua	
		Pomfret	Chautauqua	
		Dunkirk	Chautauqua	
C	2	Arkwright (Thies)	Chautauqua	
		Sheridan	•	

The Reorganization Plan provides for the following combination:

		Proposed Central School	
		District of the	l
		Village of Fredonia	Chautauqua
CS	1	Portland (Brocton)	Chautauqua

PORTLAND SCHOOL DISTRICT No. 1 Address: Brocton

Supervisory District No. 1 County: Chautauqua

School Referred to: BROCTON CENTRAL SCHOOL

Date of Meeting: August 24, 1938
Date of Designation: August 30, 1938
Began Operating: School Year 1939-40

Vote: 557 For-152 Against-6 Blank or Void

Designation: Central School District No. 1 of the Towns of Portland,

Stockton, Pomfret, Chautauqua County

The original Central School District embraced the following school districts:

				Date
Dist	rict	Town	County	Effective
UF	6	Portland	Chautauqua	8-30-38
C	1	Portland	Chautauqua	8-30-38
C	2	Portland	Chautauqua	8-30-38
С	4. 5	Portland	Chautauqua	8-30-38
C		Portland	Chautauqua	8-30-38
C	7	Portland	Chautauqua	8-30-38
C	8	Portland	Chautauqua	8-30-38
C C C	9	Portland	Chautauqua	8-30-38
	10	Portland	Chautauqua	8-30-38
С	11	Portland	Chautauqua	8-30-38
		Stockton	Chautauqua	
С	3	Pomfret	Chautauqua	8-30-38
С	10	Pomfret	Chautauqua	8-30-38
Ċ	13	Pomfret	Chautauqua	8-30-38
С	15	Pomfret	Chautauqua	8-30-38
		Portland	Chautauqua	

The Reorganization Plan provides for the following combination:

CS I Portland (Brocton) Chautauqua Proposed Central

School District of

Village of Fredonia Chautauqua

RIPLEY SCHOOL DISTRICT No. 1

Address: Ripley

Supervisory District No. 1

County: Chautauqua

School Referred to: RIPLEY CENTRAL SCHOOL

Date of Meeting: October 5, 1938
Date of Designation: October 13, 1938
Began Operating: School Year 1939-40

Vote: 335 For-68 Against-5 Blank or Void

Designation: Central School District No. 1 of the Town of Ripley,

Chautauqua County

The original Central School District embraced the following school districts:

Dist	rict	Town	County	Effective
UF	3	Ripley	Chautauqua	10-13-38
C	1	Ripley	Chautauqua	10-13-38
C	2	Ripley	Chautauqua	10-13-38
C	4	Ripley	Chautauqua	10-13-38
C	5	Ripley	Chautauqua	10-13-38
C	6	Ripley	Chautaugua	10-13-38
С	11	Ripley	Chautauqua	10-13-38

The Reorganization Plan provides for the following combination:

CS 1 Ripley (Ripley) Chautauqua CS 1 Westfield (Westfield) Chautauqua

SHERMAN SCHOOL DISTRICT No. 1

Supervisory District No. 1

County: Chautaugua

Address: Sherman

School Referred to: SHERMAN CENTRAL SCHOOL

Date of Meeting: December 10, 1935 Date of Designation: December 28, 1935 Began Operating: School Year 1936-37

Vote: 408 For-201 Against-6 Blank or Void

Designation: Central School District No. 1 of the Towns of Sherman, Chautauqua, Mina, Ripley, Westfield, Clymer, North Har-

mony, French Creek, Chautaugua County

The original Central School District embraced the following school districts:

				Date
Dis	trict	Town	County	Effective
UF	5	Sherman	Chautauqua	12-28-35
	1	Sherman	Chautauqua	12-28-35
CCCCC	2	Sherman	Chautauqua	12-28-35
C	4	Sherman	Chautauqua	12-28-35
C	6	Sherman	Chautauqua	12-28-35
C	3	Sherman	Chautauqua	12-28-35
		Clymer	Chautauqua	
		North Harmony	Chautauqua	
C	7	Sherman	Chautauqua	12-28 - 35
		Mina	Chautauqua	
C	10	Chautauqua	Chautauqua	12-28-35
C	17	Chautauqua	Chautauqua	12-28-35
		Sherman	Chautauqua	
C	5 3	Mina	Chautauqua	12-28-35
C	3	Mina	Chautauqua	12-28-35
		Sherman	Chautauqua	
C	4,	Mina	Chautauqua	12-28-35
		Sherman	Chautauqua	
C	9	Mina	Chautauqua	12-28-35
		Sherman	Chautauqua	
		French Creek	Chautauqua	
		Clymer	Chautauqua	
C	10	Ripley	Chautauqua	12-28-35
C C	12	Westfield	Chautauqua	12-28-35
C	2	Westfield	Chautauqua	12 <i>-</i> 28-35
		Sherman	Chautauqua	
C	8	Westfield	Chautauqua	12-28-35
		Ripley	Chautauqua	

School districts have been annexed as follows:

C	8	Sherman	Chautauqua	10-17-37
		North Harmony	Chautauqua	

Dis	strict	Town	County	Date Effective
C	7	Ripley	Chautauqua	8-1-39
С	8	Rîpley	Chautauqua	8-1-39
C	9	Ripley	Chautauqua	8-1-39
С	2	Mina	Chautauqua	10-5-40
С	12	Mina	Chautauqua	8-9-41
		Ripley	Chautauqua	-
C	6	Mina	Chautauqua	9-7-41
C	11	Mina	Chautauqua	11-4-41
		French Creek	Chautauqua	

CS	1	Sherman (Sherman)	Chautaugua
CS	1	Clymer (Clymer)	Chautauqua
CS	1	Harmony (Panama)	Chantauqua

WESTFIELD SCHOOL DISTRICT No. 1 Address: Westfield County: Chautaugua

Supervisory District No. 1

School Referred to: WESTFIELD CENTRAL SCHOOL

Date of Meeting: April 30, 1946

Date of Designation: November 27, 1945 Began Operating: School Year 1946-47

Vote: 624 For-109 Against-1 Blank or Void

Designation: Central School District No. 1 of the Towns of Westfield,

Ripley, Portland, Chautauqua County

The original Central School District embraced the following school districts:

				Date
Dist	rict	Town	County	Effective
UF	1	Westfield	Chautauqua	4-30-46
С	3	Westfield	Chautauqua	4-30-46
C	5	Westfield	Chautauqua	4-30-46
С	9	Westfield	Chautauqua	4-30-46
C	10	Westfield	Chautauqua	4-30-46
C	11	Westfield	Chautauqua	4-30-46
С	4	Westfield	Chautauqua	4-30-46
		Ripley	Chautauqua	
C	6	Westfield	Chautauqua	4-30-46
		Portland	Chautauqua	
C	7	Westfield	Chautauqua	4-30-46
		Ripley	Chautauqua	
C	13	Westfield	Chautauqua	4-30-46
		Ripley	Chautauqua	
C	3	Portland	Chautauqua	4-30-46
		Westfield	Chautauqua	

CS	1	Westfield (Westfield)	Chautauqua
CS	1	Ripley (Ripley)	Chautauqua

SCHOOL DISTRICTS

OF

CHEMUNG COUNTY

All boundary lines and school district numbers refer to existing conditions as of July 1, 1957.

Supervisory

District

Towns

- 1 Catlin, Erin, Horseheads, Van Etten, Veteran
- 2 Ashland, Baldwin, Big Flats, Chemung, Elmira, Southport

ENLARGED CITY SCHOOL DISTRICT

ELMIRA, CITY OF

ELMIRA, CITY OF

Address: Elmira County: Chemung

School Referred to: ENLARGED CITY SCHOOL DISTRICT OF THE CITY OF ELMIRA

Date of Meeting: June 20, 1957
Date of Designation: June 27, 1957
Began Operating: School Year 1957-58

Vote: 2,416 For—1,075 Against—17 Blank or Void Designation: City School District of the City of Elmira

The original Enlarged City School District embraced the following school districts:

n:	•	ar .	•	Date
	trict	Tewn	County	Effective
Elm	iira, (City of	Chemung	7-1-57
UF		Ashland	Chemung	7-1-57
UF	б	Elmira	Chemung	7-1-57
_		Big Flats	Chemung	
Ç	1	Elmira	Chemung	7-1-57
C	2 3 5 2	Elmira	Chemung	7-1-57
C	3	Elmira	Chemung	7-1-57
Ç	5	Elmira	Chemung	7-1-57
C	2	Baldwin	Chemung	7-1-57
0000000	4	Baldwin	Chemung	7-1-57
С	1	Baldwin	Chemung	7-1-57
		Erin	Chemung	
С	3	Baldwin	Chemung	7-1-57
		Elmira	Chemung	
		Erin	Chemung	
_		Horseheads	Chemung	
С	7	Baldwin	Chemung	7-1-57
_		Elmira	Chemung	
С	10	Chemung	Chemung	7-1-57
_		Ashland	Chemung	
C	15	Chemung	Chemung	7-1-57
~	_	Baldwin	Chemung	
Č	2	Ashland	Chemung	7-1-57
Č	4	Ashland	Chemung	7-1-57
Č	2	Southport	Chemung	7-1-57
C	4	Southport	Chemung	7-1-57
0000000	5	Southport	Chemung	7-1-57
Č	6	Southport	Chemung	7-1-57
C	9	Southport	Chemung	7-1-57

				Date
Dis	trict	Town	County	Effective
С	10	Southport	Chemung	7-1-57
С	11	Southport	Chemung	7-1-57
C	12	Southport	Chemung	7-1-57
C	13	Southport	Chemung	7-1-57
C	1	Southport	Chemung	7-1-57
		Big Flats	Chemung	
С	3	Southport	Chemung	7-1-57
		Ashland	Chemung	
С	7	Southport	Chemung	. 7-1-57
_		Caton	Steuben	,
C	8	Southport	Chemung	7-1-57
_		Ashland	Chemung	
С	14	Southport	Chemung	7-1-57
•		Big Flats	Chemung	
		Caton	Steuben	

HORSEHEADS SCHOOL DISTRICT No. 1

Supervisory District No. 1

County: Chemung

at the contract to the contract contract

School Referred to: HORSEHEADS CENTRAL SCHOOL

Date of Meeting: April 27, 1950

Date of Designation: March 22, 1950

Began Operating: School Year 1950-51

Vote: 2,004 For-404 Against-2 Blank or Void

Designation: Central School District No. 1 of the towns of Horseheads,

Big Flats, Veteran, Erin, Catlin, Baldwin, Chemung

County; Cayuta, Schuyler County

dis	tricts:			
Di	strict	Town	County	Date Effective
UF	10	Horseheads	Chemung	4-27-50
UF		Horseheads	Chemung	4-27-50
		Erin	Chemung	1-00
C	2	Horscheads	Chemung	4-27-50
00000	2 3	Horseheads	Chemung	4-27-50
C	8	Horscheads	Chemung	4-27-50
С	9	Horseheads	Chemung	4-27-50
C	7	Horscheads	Chemung	4-27-50
		Big Flats	Chemung	- 2. 00
		Veteran	Chemung	
С	1	Veteran	Chemung	4-27-50
00000000	2	Veteran	Chemung	4-27-50
С	4	Veteran	Chemung	4-27-50
С	9	Veteran	Chemung	4-27-50
C	10	Veteran	Chemung	4-27-50
C	13	Veteran	Chemung	4-27-50
С	14	Veteran	Chemung	4-27-50
С	5	Veteran	Chemung	4-27-50
		Erin	Chemung	
_		Cayuta	Schuyler	
C	6	Veteran	Chemung	4-27-50
		Erin	Chemung	
_		Horseheads	Chemung	
C	7	Veteran	Chemung	4-27-50
_	_	Horseheads	Chemung	
C	8	Veteran	Chemung	4-27-50
_		Catlin	Chemung	
C	12	Veteran	Chemung	4-27-50
_	_	Catlin	Chemung	
C	1	Erin	Chemung	4-27-50

				Date
Dis	trict	Town	County	Effective 1 4 1
C	7	Erin	Chemung	4-27-50
		Veteran	Chemung	
		Horseheads	Chemung	
С	12	Erin	Chemung	4-27-50
C	5	Erin	Chemung	4-27-50
		Baldwin	Chemung	
C	9	Catlin	Chemung	4-27-50
C	11	Catlin	Chemung	4-27-50
C	4	Catlin	Chemung	4-27-50
		Big Flats	Chemung	
C	5	Catlin	Chemung	4-27-50
		Big Flats	Chemung	
		Horseheads	Chemung	
C	8	Catlin	Chemung	4-27-50
		Big Flats	Chemung	
С	2	Big Flats	Chemung	4-27-50
C	3	Big Flats	Chemung	4-27-50
C	6	Big Flats	Chemung	4 -27-50
C	7	Big Flats	Chemung	4-27-50
00000	3	Erin	Chemung	4-27-50
C	10	Catlin	Chemung	4-27-50
		Big Flats	Chemung	
C	4	Cayuta	Schuyler	4 -27-50
		Erin	Chemung	

The Reorganization Plan provides for the addition of the following school district:

C 9 Erin (Jones) Chemung

INDEPENDENT CENTRAL SCHOOL DISTRICT

ELMIRA HEIGHTS, VILLAGE OF

HORSEHEADS SCHOOL DISTRICT No. 2 Address: Elmira Heights
Independent Village Superintendency County: Chemung

School Referred to: ELMIRA HEIGHTS CENTRAL SCHOOL

Date of Meeting: June 15, 1953
Date of Designation: May 21, 1953
Began Operating: School Year 1953-54

Vote: 621 For-29 Against-7 Blank or Void

Designation: Central School District No. 2 of the Towns of Horseheads,

Big Flats, Elmira, Chemung County

Dist	rict	Town	County	$egin{array}{c} Date \ Effective \end{array}$
UF	4	Horseheads Elmira Big Flats	Chemung Chemung Chemung	6-15-53
C	4	Big Flats	Chemung	6-15-53
С	5	Big Flats Elmira	Chemung Chemung	6-15-53 6-15-53
С	4	Elmira Horscheads Big Flats	Chemung Chemung Chemung	6-15-53

VAN ETTEN SCHOOL DISTRICT No. 1

Supervisory District No. 1

Address: Van Etten
County: Chemung

School Referred to: VAN ETTEN CENTRAL SCHOOL

Date of Meeting: September 15, 1938

Date of Designation: September 19, 1938

Began Operating: School Year 1939-40

Very 266 For 70 Against 2 Plants on 1

Vote: 266 For-70 Against-2 Blank or Void

Designation: Central School District No. 1 of the Towns of Van Etten, Baldwin, Erin, Chemung, Chemung County; Spencer, Barton, Tioga County; Newfield, Tompkins County; Cayuta, Schuyler County

The original Central School District embraced the following school districts:

				Date
Dist	rict	Town	County	Effective
UF	1	Van Etten	Chemung	9-19-38
		Spencer	Tioga	
C	2	Van Etten	Chemung	9-19-38
C	2 3	Van Etten	Chemung	9-19-38
		Baldwin	Chemung	
С	5	Van Etten	Chemung	9-19-38
		Erin	Chemung	
C	10	Van Etten	Chemung	9-19-38
		Erin	Chemung	
C	9	Van Etten	Chemung	9-19-38
		Newfield	Tompkins	
С	11	Van Etten	Chemung	9-19-38
		Spencer	Tioga	
C	5	Baldwin	Chemung	9-19-38
		Erin	Chemung	
		Chemung	Chemung	
C	6	Barton	Tioga	9-19-38
		Baldwin	Chemung	
		Chemung	Chemung	
C	14	Barton	Tioga	9-19-38
		Van Etten	Chemung	
C	7	Newfield	Tompkins	9-19-38
		Van Etten	Chemung	
		Cayuta	Schuyler	
		•	•	

School districts have been annexed as follows:

С	4	Erin	Chemung	10-20-50
C	8	Erin	Chemung	10-20-50
C	11	Erin	Chemung	10-20-50
		Van Etten	Chemung	

Dis	trict	Town	County	Date Effective
С	6	Erin	Chemung	10-4-51
		Van Etten	Chemung	
C	2	Erin	Chemung	8-15-52
		Cayuta	Schuyler	
C	10	Erin	Chemung	6-30-57
		Van Etten	Chemung	

CS 1 Spencer (Spencer)	Tioga
CS 1 Candor (Candor)	Tioga

SCHOOL DISTRICTS

OF

CHENANGO COUNTY

All boundary lines and school district numbers refer to existing conditions as of July 1, 1957.

Supervisory

District

Towns

- 1 Afton, Bainbridge, Coventry, Greene, Guilford, Smithville
- Columbus, German, Lincklaen, McDonough, New Berlin, North Norwich, Norwich, Otselic, Oxford, Pharsalia, Pitcher, Plymouth, Preston, Sherburne, Smyrna

AFTON SCHOOL DISTRICT No. 1

Address: Afton

Supervisory District No. 1

County: Chenango

School Referred to: AFTON CENTRAL SCHOOL

Date of Meeting: June 17, 1932

Date of Designation: July 8, 1932

Began Operating: School Year 1932-33

Vote: 317 For- 92 Against-0 Blank or Void

Designation: Central School District No. 1 of the Towns of Afton.

Coventry, Bainbridge, Chenango County; Colesville, San-

ford, Broome County

n:	trict	Тока	C	Date
			County	Effective
UF		Afton	Chenango	7-8-32
C	l	Afton	Chenango	7-8-32
Ç	8	Afton	Chenango	7-8-32
C	9	Afton	Chenango	7-8-32
C	2	Afton	Chenango	7-8-32
		Coventry	Chenango	
C	10	Afton	Chenango	7-8-32
		Coventry	Chenango	
\mathbf{C}	11	Afton	Chenango	7-8-32
		Coventry	Chenango	
C	5	Afton	Chenango	7-8-32
		Bainbridge	Chenango	
C	6	Afton	Chenango	7-8-32
		Colesville	Broome	
C	7	Afton	Chenango	7-8-32
		Sanford	Brooma	
CCC	2 3	Coventry	Chenango	7-8-32
С		Coventry	Chenango	7-8-32
С	10	Coventry	Chenango	7-8-32
		Afton	Chenango	
		Bainbridge	Chenango	
С	б	Colesville	Broome	7-8-32
		Sanford	Broome	
C	14	Colesville	Broome	7-8-32
		Sanford	Broome	
		Afton	Chenango	
С	10	Sanford	Broome	7-8-32
		Colesville	Broome	
С	17	Sanford	Broome	7-8-32
		Afton	Chenango	,
			2-14 m1/493 Q.O.	

School districts have been annexed as follows:

Dis	trict	Town	County	Date Effective
C	4,	Coventry	Chenango	11-15-38
C	15	Afton	Chenango	9-29-41
		Colesville	Broome	

\mathbf{CS}	1	Afton (Afton)	Chenango
CS	1	Bainbridge (Bainbridge)	Chenango

BAINBRIDGE SCHOOL DISTRICT No. 1

Address: Bainbridge

Supervisory District No. 1

County: Chenango

School Referred to: BAINBRIDGE CENTRAL SCHOOL

Date of Meeting: June 19, 1931 Date of Designation: July 23, 1931 Began Operating: School Year 1931-32

Vote: 338 For-100 Against-0 Blank or Void

Designation: Central School District No. 1 of the Towns of Bainbridge Coventry, Oxford, Guilford, Afton, Chenango County; Masonville, Sidney, Delaware County; Unadilla, Otsego

County; Sanford, Broome County

				Date
Dist	rict	Town	County	Effective
UF	11	Bainbridge	Chenango	7-23-31
C	2	Bainbridge	Chenango	7-23-31
C	5	Bainbridge	Chenango	7-2 3-31
C	4,	Bainbridge	Chenango	7-23-31
		Afton	Chenango	
C	6	Bainbridge	Chenango	7-2 3-3]
		Afton	Chenango	
C	8	Bainbridge	Chenango	7-2 3-31
		Guilford	Chenango	
C	10	Bainbridge	Chenango	7-23-31
_		Guilford	Chenango	
C .	1	Bainbridge	Chenango	7-23-31
_	_	Sidney	Delaware	
C	3	Bainbridge	Chenango	7-23-31
		Afton	Chenango	
_	_	Masonville	Delaware	
C	7	Bainbridge	Chenango	7-2 3-31
		Guilford	Chenango	
_		Oxford	Chenango	
C	9	Bainbridge	Chenango	7 -23-31
0	10	Unadilla	Otsego	
С	12	Bainbridge	Chenango	7- 23-31
		Coventry	Chenango	
C	1	Oxford	Chenango	** • • • • • • • • • • • • • • • • • •
C	1 3	Guilford Afton	Chenango	7-23- 31
C	3		Chenango	7-23-31
С	3	Masonville Oxford	Delaware	7 00 01
C	J	Guilford	Chenango	7-2 3 - 31
С	5	Oxford	Chenango Chenango	77 00 01
C	J	Coventry	Chenango Chenango	7 -23-31
		Coventry	Chenango	

Dist	trict	Town	County	Date Effective
С	4	Masonville Afton	Delaware Chenango	7-23-31
С	15	Sanford Masonville	Broome Delaware	7-23-31
Sch	ool di	strict has been annexed as follows:		
C	5	Sanford	Broome	8-15-38

CS	1	Bainbridge (Bainbridge)	Chenango
CS	1	Afton (Afton)	Chenango

GREENE SCHOOL DISTRICT No. 1

Address: Greene

Supervisory District No. 1

County: Chenango

School Referred to: GREENE CENTRAL SCHOOL

Date of Meeting: May 5, 1941 Date of Designation: May 13, 1941 Began Operating: School Year 1941-42

Vote: 590 For-386 Against-2 Blank or Void

Designation: Central School District No. 1 of the Towns of Greene, Smithville, Coventry, Oxford, German, McDonough, Chenango County: Triangle, Barker, Broome County:

Willett, Cortland County

a.be.				Date
Dist	rict	Town	County	Effective
UF	4	Greene	Chenango	5-13-41
UF	1	Smithville	Chenango	5-13-41
		German	Chenango	
C	5	Greene	Chenango	5-13-41
C	6	Greene	Chenango	5-13-41
0000000000	7	Greene	Chenango	5-13-41
С	8	Greene	Chenango	5.13-41
C	9	Greene	Chenango	5-13-41
C	10	Greene	Chenango	5-13-41
C	15	Greene	Chenango	5-13-41
C	18	Greene	Chenango	5-13-41
\mathbf{C}	19	Greene	Chenango	5-13-41
C	23	Greene	Chenango	5-13-41
C	13	Greene	Chenango	5-13-41
		Smithville	Chenango	
C	17	Greene	Chenango	5-13-41
		Smithville	Chenango	
C	22	Greene	Chenango	5-13-41
		Smithville	Chenango	
C	14	Greene	Chenango	5-13-41
		Coventry	Chenango	
C	24	Greene	Chenango	5-13-41
_		Coventry	Chenango	
С	16	Greene	Chenango	5-13-41
		Oxford	Chenango	
C	11	Greene	Chenango	5-13-41
		Triangle	Broome	
_	_	Barker	Broome	
C	2	Smithville	Chenango	5-13-41
C	3	Smithville	Chenango	5-13-41

				Date
Distr	ict	Town	County	Effective
С	4	Smithville Greene	Chenango Chenango	5-13-41
С	5	Smithville Willett	Chenango Cortland	5-13-41
С	6	Smithville McDonough	Chenango Chenango	5-13-41
С	7	Coventry	Chenango	5-13-41
С	8	Coventry Greene	Chenango Chenango	5-13-41
Scho	ol di	strict has been annexed as follows:		
С	4	German McDonough Smithville	Chenango Chenango Chenango	4.2-45

GUILFORD SCHOOL DISTRICT No. 1

Address: Guilford

Supervisory District No. 1

County: Chenango

School Referred to: GUILFORD CENTRAL SCHOOL

Date of Meeting: January 22, 1930
Date of Designation: February 17, 1930
Began Operating: School Year 1930-31

Vote: 161 For-12 Against-0 Blank or Void

Designation: Central School District No. 1 of the Towns of Guilford, Norwich, Oxford, Chenango County

The original Central School District embraced the following school districts:

Dist	rict	Town	County	Date Effective
UF	14	Guilford	Chenango	2-17-30
		Oxford	Chenango	
C	9	Guilford	Chenango	2-17-30
С	10	Guilford	Chenango	2-17-30
C	11	Guilford	Chenango	2-17-30
C	12	Guilford	Chenango	2-17-30
C	13	Guilford	Chenango	2-17-30
C	8	Guilford	Chenango	2-17-30
		Norwich	Chenango	
C	9	Oxford	Chenango	2-17-30
		Guilford	Chenango	
C	13	Oxford	Chenango	2-17-30
		Guilford	Chenango	

CS	1	Guilford (Guilford)	Chenango
		Sidney (Sidney)	Delaware

GUILFORD SCHOOL DISTRICT No. 2 Address: Mount Upton

Supervisory District No. 1 County: Chenango

School Referred to: MOUNT UPTON CENTRAL SCHOOL

Date of Meeting: May 27, 1931 Date of Designation: June 19, 1931 Began Operating: School Year 1931-32

Vote: 198 For-72 Against-0 Blank or Void

Designation: Central School District No. 2 of the Towns of Guilford,

Norwich, Chenango County; Butternuts, Unadilla, Otsego

County

The original Central School District embraced the following school districts:

Disti	rict	Town	County	Date Effective
UF	4	Guilford	Chenango	6-19-31
		Butternuts	Otsego	
C	2	Guilford	Chenango	´-l9-31
C	7	Guilford	Chenango	6-19-31
C	3	Guilford	Chenango	6-19-31
		Unadilla	Otsego	
		Butternuts	Otsego	
C	5	Guilford	Chenango	6-19-31
		Norwich	Chenango	
		Butternuts	Otsego	

School district has been annexed as follows:

C	16	Unadilla	Otsego	10-1-36
		Guilford	Chenango	

CS	2	Guilford (Mount Upton)	Chenango
CS	1	Morris (Morris)	Otsego
CS	1	Butternuts (Gilbertsville)	Otsego

NEW BERLIN SCHOOL DISTRICT No. 1 Address: New Berlin Supervisory District No. 2 County: Chenango

School Referred to: NEW BERLIN CENTRAL SCHOOL

Date of Meeting: June 28, 1935 Date of Designation: July 24, 1935 Began Operating: School Year 1935-36

Vote: 591 For-345 Against-7 Blank or Void

Designation: Central School District No. 1 of the Towns of New Berlin,

Columbus, Chenango County; Pittsfield, Edmeston, Ot.

sego, County; Brookfield, Madison County

The original Central School District embraced the following school districts:

				_	Date
Dist	rict	Town	(County	Effective
UF	2	New Berlin	(Chenango	7-24-35
C	7	Columbus	(Chenango	7-24-35
		New Berlin	(Chenango	
C	3	New Berlin	(Chenango	7-24-35
C	9	New Berlin	(Chenango	7-24-35
C	10	New Berlin	(Chenango	7-24-35
C	12	New Berlin	(Chenango	7-24-35
00000000000	3	Columbus	(Chenango	7-24-35
C	8	Columbus	(Chenango	7-24-35
C	9	Columbus	(Chenango	7-24-35
C	1	Pittsfield	(Otsego	7-24-35
C	3	Pittsfield	(Otsego	7-24-35
C	6	Pittsfield	(Otsego	7-24-35
С	7	Pittsfield	(Otsego	7-24-35
С	8	Pittsfield	(Otsego	7-24-35
C	6	Edmeston	(Otsego	7-24-35
C	1	New Berlin	(Chenango	7-24-35
		Columbus	(Chenango	
		Pittsfield	(Otsego	
C	4	Columbus	(Chenango	7-24-35
		Brookfield	7	Madison	
С	10	Columbus		Chenango	7-24-35
		Brookfield	1	Madison	
C	1	Edmeston		Otsego	7-24-35
		Columbus	(Chenango	

School districts have been annexed as follows:

C	4	Pittsfield	Otsego	6-30-37
	11	New Berlin	Chenango	7-1-51
		North Norwich	Chenango	

Distr	ict	Town	County	Date Effective
CS CS	1 5 1	New Berlin (New Berlin) New Berlin (South New Berlin) Edmeston (Edmeston)	Chenango Chenango Otsego	

NEW BERLIN SCHOOL DISTRICT No. 5 Address: South New Berlin Supervisory District No. 2 County: Chenango

School Referred to: SOUTH NEW BERLIN CENTRAL SCHOOL

Date of Meeting: September 11, 1930

Date of Designation: September 23, 1930

Began Operating: School Year 1931-32

Vote: 193 For-73 Against-0 Blank or Void

Designation: Central School District No. 5 of the Towns of New Berlin,

Norwich, Chenango County; Morris, Butternuts, Pittsfield,

Otsego County

The original Central School District embraced the following school districts:

District	t Town	County	Date Effective
UF 5	New Berlin	Chenango	9-23-30
	Morris	Otsego	
	Butternuts	Otsego	
C 6	New Berlin	Chenango	9-23-30
C 6		Chenango	9-23-30
C 13		Chenango	9-23-30
C 4		Chenango	9-23-30
	Morris	Otsego	
	Pittsfield	Otsego	
C 4	l Morris	Otsego	9-23-3 0
	Butternuts	Otsego	
C 2	Norwich	Chenango	9-23-30
	Butternuts	Otsego	
C 7		Chenango	9-23-30
	Norwich	Chenango	
	Butternuts	Otsego	

School districts have been annexed as follows:

C	7	Norwich	Chenango	8-13-53
С	6	New Berlin Norwich	Chenango Chenango	9-2-53
•	•	New Berlin	Chenango	J-21-00

CS	5	New Berlin (South New Berlin)	Chenango
CS	1	New Berlin (New Berlin)	Chenango
CS	1	Edmeston (Edmeston)	Otsego

NORWICH, CITY OF

NORWICH CITY SCHOOL DISTRICT Address: Norwich

City Superintendency County: Chenango

School Referred to: NORWICH CENTRAL SCHOOL

Date of Meeting: March 13, 1954

Date of Designation: January 26, 1954 Began Operating: School Year 1954-55

Vote: 2,591 For—675 Against—30 Blank or Void

Designation: City School District of the City of Norwich

				Date
Dis	strict	Town	County	Effective
No	rwich,	City of	Chenango	3-13-54
C	4	Norwich	Chenango	3-13-54
C	8	Norwich	Chenango	3-13-54
C C C	10	Norwich	Chenango	3-13-54
	12	Norwich	Chenango	3-13-54
C	3	Norwich	Chenango	3-13-54
		Preston	Chenango	
С	5	Norwich	Chenango	3-13-54
		North Norwich	Chenango	
C	9	Norwich	Chenango	3-13-54
		Guilford	Chenango	
С	11	Norwich	Chenango	3-13-54
		North Norwich	Chenango	
C	1	Plymouth	Chenango	3-13-54
С	5	Plymouth	Chenango	3-13-54
C	6	Plymouth	Chenango	3-13-54
C C C	10	Plymouth	Chenango	3-13-54
С	2	Plymouth	Chenango	3-13-54
		Smyrna	Chenango	
С	9	Plymouth	Chenango	3-13-54
		Preston	Chenango	
C	12	Plymouth	Chenango	3-13-54
		Pharsalia	Chenango	
C	3	Preston	Chenango	3-13-54
		Norwich	Chenango	
С	4	Preston	Chenango	3-13-54
		Plymouth	Chenango	

])is	tric t	Town	County	Date Effective
С	5	Preston Plymouth Pharsalia McDonough	Chenango Chenango Chenango Chenango	3-13-54
С	2	North Norwich New Berlin	Chenango Chenango	3-13-54
C	4	Pharsalia McDonough	Chenango Chenango	3-13-54
С	16	Guilford Oxford Norwich	Chenango Chenango Chenango	3-13-54

OTSELIC SCHOOL DISTRICT No. 1 Address: South Otselic Supervisory District No. 2 County: Chenango

School Referred to: SOUTH OTSELIC CENTRAL SCHOOL Date of Meeting: June 3, 1931

Date of Designation: June 19, 1931 Began Operating: School Year 1931-32

Vote: 235 For-44 Against-0 Blank or Void

Designation: Central School District No. 1 of the Towns of Otselic, Lincklaen, Smyrna, Pharsalia, Pitcher, Chenango County

The original Central School District embraced the following school districts:

				Date
Dist	rict	Town	County	Effective
UF	5	Otselic Lincklaen	Chenango Chenango	6-19-31
С	1	Otselic	Chenango	6-19-31
С	3	Otselic	Chenango	6-19-31
C C	9	Otselic	Chenango	6-19-31
C	10	Otselic	Chenango	6-19-31
C	12	Otselic	Chenango	6-19-31
C	5	Pharsalia	Chenango	6-19-31
C	7	Lincklaen	Chenango	6-19-31
С	7	Otselic	Chenango	6-19-31
		Lincklaen	Chenango	
C	8	Otselic	Chenango	6-19-31
		Smyrna	Chenango	
		Pharsalia	Chenango	
C	6	Pitcher	Chenango	6-19-31
		Lincklaen	Chenango	
		Otselic	Chenango	
C	3	Lincklaen	Chenango	6-19-31
		Otselic	Chenango	

School districts have been annexed as follows:

C	8	Smyrna	Chenango	8-15-41
C	8	Plymouth	Chenango	9-6-41
C	1	Pharsalia	Chenango	10-31 -4 5
		Otselic	Chenango	
C	2	Otselic	Chenango	9-4-56
		Georgetown	Madison	

CS	1	Otselic (South Otselic)	Chenango
CS	1	Georgetown (Georgetown)	Madison

OXFORD SCHOOL DISTRICT No. 1

Address: Oxford

Supervisory District No. 2 County: Chenango

School Referred to: OXFORD CENTRAL SCHOOL

Date of Meeting: July 30, 1929 Date of Designation: August 8, 1929 Began Operating: School Year 1929-30 Vote: 267 For-71 Against-0 Blank or Void

Designation: Central School District No. 1 of the Towns of Oxford,

Preston, McDonough, Smithville, Chenango County

Dis	tric t	Town	County	Date Effective
UF	1	Oxford	Chenango	8-8-29
C	2	Oxford	Chenango	8-8-29
C	4	Oxford	Chenango	8-8-29
С	5	Oxford	Chenango	8-8-29
C	6	Oxford	Chenango	8-8-29
С	15	Oxford	Chenango	8-8-29
С	16	Oxford	Chenango	8-8-29
C	10	Oxford	Chenango	8-8-29
		Preston	Chenango	0-0-2)
C	1	Preston	Chenango	8-8-29
C	6	Preston	Chenango	8-8-29
Č	7	Preston	Chenango	8-8-29
_		McDonough	Chenango	0-0-29
С	2	Smithville	Chenango	8-8-29
•	_	Oxford	Chenango	0-0-29
С	16	Oxford	Chenango	8-8-29
-	10	Greene	Chenango	0-0-29
С	7	Oxford	Chenango	0.000
u	•	Smithville	Chenango	8-8-29
		SIMICITATIO	Chenango	
Sch	ool di	istricts have been annexed as follows) <u>:</u>	

С	2	Oxford	Chenango	7-23-37
_	_	Coventry	Chenango	
С	1	McDonough	Chenango	9-1-41
		Preston	Chenango	
C	2	Preston	Chenango	6-1-42
C	4	Oxford	Chenango	9-1-42
		Coventry	Chenango	
C	2	McDonough	Chenango	9-1-43
С	3	Oxford	Chenango	9-1-43
С	5	McDonough	Chenango	8-6-46
С	1	Preston	Chenango	9-16-47

Dist	trict	Town	County	Date Effective
UF	3	McDonough	Chenango	7-3-52
		Pharsalia	Chenango	
		Smithville	Chenango	
С	13	Norwich	Chenango	9.4.53
		Oxford	Chenango	

SHERBURNE SCHOOL DISTRICT No. 1

Address: Sherburne

Supervisory District No. 2

County: Chenango

School Referred to: SHERBURNE CENTRAL SCHOOL

Date of Meeting: July 24, 1930 Date of Designation: July 26, 1930 Began Operating: School Year 1930-31

Vote: 144 For-33 Against-0 Blank or Void

Designation: Central School District No. 1 of the Towns of Sherburne, North Norwich, New Berlin, Smyrna, Plymouth, Columbus, Chenango County; Hamilton, Brookfield, Madison

County

				Date
Dis	trict	Town	County	Effective
UF	7	Sherburne	Chenango	7-26-30
C	6	Sherburne	Chenango	7-26-30
C C C	8	Sherburne	Chenango	7-26-30
С	10	Sherburne	Chenango	7-26-30
С	14	Sherburne	Chenango	7-26-30
С	11	Sherburne	Chenango	7-26-30
		Columbus	Chenango	
C	12	Sherburne	Chenango	7-26-30
		Columbus	Chenango	
C	15	Sherburne	Chenango	7-26-30
		Columbus	Chenango	
C	1	Sherburne	Chenango	7-26-30
		North Norwich	Chenango	
C	9	Sherburne	Chenango	7-26-30
		North Norwich	Chenango	
С	5	Sherburne	Chenango	7-26-30
		North Norwich	Chenango	
		New Berlin	Chenango	
C	1	Sherburne	Chenango	7-26-30
		Smyrna	Chenango	
		North Norwich	Chenango	
_		Plymouth	Chenango	
C	4	Sherburne	Chenango	7-26-30
_	_	Hamilton	Madison	
C	5	Sherburne	Chenango	7-26-30
		New Berlin	Chenango	
_		Columbus	Chenango	
C	13	Sherburne	Chenango	7-26-30
		Columbus	Chenango	
		Hamilton	Madison	
		Brookfield	$\mathbf{Madison}$	

School districts have been annexed as follows:

				Date
Dist	rict	Town	County	${\it Effective}$
С	5	Columbus	Chenango	12-15-33
C	6	Columbus	Chenango	12-15-33
C	8	Hamilton	Madison	7-27-37
C	14	Hamilton	. Madison	7-27-37
UF	2	Smyrna	Chenango	2-10-41
С	4 , 5	Smyrna	Chenango	8-15-41
C		Smyrna	Chenango	8-15-41
C	6	Smyrna	Chenango	8-15-41
		Lebanon	Chenango	
C	10	Smyrna	Chenango	8-15 -4 1
		Lebanon	Chenango	
C	12	Smyrna	Chenango	8-15-41
C	14	Smyrna	Chenango	8-15-41
		Otselic	Chenango	
		Lebanon	Madison	
		Georgetown	${f Madison}$	
С	4. 1	Plymouth	Chenango	8-31-51
С	1	North Norwich	Chenango	9-2-53
		Pl ym outh	Chenango	
С	3	North Norwich	Chenango	9-2-5 3
		Plymouth	Chenango	



SCHOOL DISTRICTS

OF

CLINTON COUNTY

All boundary lines and school district numbers refer to existing conditions as of July 1, 1957.

Supervisory District

Towns

- 1 Ausable, Black Brook, Peru, Saranac, Schuyler Falls
- 2 Altona, Clinton, Dannemora, Ellenburg
- 3 Beekmantown, Champlain, Chazy, Mooers, Plattsburgh

ALTONA SCHOOL DISTRICT No. 1

Supervisory District No. 2

No. 2 County: Clinton

Address: Altona

School Referred to: ALTONA CENTRAL SCHOOL

Date of Meeting: June 25, 1931 Date of Designation: July 7, 1931 Began Operating: School Year 1931-32

Vote: 182 For-82 Against-0 Blank or Void

Designation: Central School District No. 1 of the Towns of Altona,

Beekmantown, Mooers, Clinton County

The original Central School District embraced the following school districts:

Dis	trict	Town	County	Date Effective
C	1	Altona	Clinton	7-7-31
C	3	Altona	Clinton	7-7-31
C	5	Altona	Clinton	7 -7-31
	7	Altona	Clinton	7-7- 31
C	9	Altona	Clinton	7- 7-31
		Chazy	Clinton	
C	10	Altona	Clinton	7-7-3 1
С	12	Altona	Clinton	7-7-31
C	13	Altona	Clinton	7-7-31
С	8	Altona	Clinton	7-7- 31
		Beekmantown	Clinton	
С	б	Mooers	Clinton	7-7-31

School districts have been annexed as follows:

C	2	Altona	Clinton	7- 1-36
C	4	Altona	Clinton	8-6-54
		Beekmantown	Clinton	

CS	1	Altona (Altona)	Clinton
CS	1	Mooers (Mooers)	Clinton

AUSABLE SCHOOL DISTRICT No. 1

Address: Keeseville

Supervisory District No. 1

County: Clinton

School Referred to: KEESEVILLE CENTRAL SCHOOL

Date of Meeting: August 13, 1935
Date of Designation: August 29, 1935
Began Operating: School Year 1936-37

Vote: 499 For-300 Against-0 Blank or Void

Designation: Central School District No. 1 of the Towns of Ausable,

Peru, Clinton County; Chesterfield, Essex County

The original Central School District embraced the following school districts:

				Date
Dis	trict	Town	County	Effective
UF	1	Ausable	Clinton	8-29-35
		Chesterfield	Essex	
С	2	Ausable	Clinton	8-29-35
C	6	Ausable	Clinton	8-29-35
C	7	Ausable	Clinton	8-29-35
С	2	Chesterfield	Essex	8-29-35
С	3	Chesterfield	Essex	8-29-35
C C	4	Chesterfield	Essex	8-29-35
C	б	Chesterfield	Essex	8-29-35
С	7	Chesterfield	Essex	8-29-35
С	8	Chesterfield	Essex	8-29-35
C	9	Chesterfield	Essex	8-29-35
C	10	Chesterfield	Essex	8-29-35
C	11	Chesterfield	Essex	8-29-35
C	12	Chesterfield	Essex	8-29-35
C	5	Ausable	Clinton	8- 29-3 5
		Chesterfield	Essex	
С	8	Ausable	Clinton	8-29-35
		Peru	Clinton	

School district has been annexed as follows:

С	13	Chesterfield	Essex	10-20-42
		Willsboro	Essex	

BEEKMANTOWN SCHOOL DISTRICT No. 1 Address: Beekmantown

Supervisory District No. 3

County: Clinton

School Referred to: BEEKMANTOWN CENTRAL SCHOOL

Date of Meeting: June 22, 1954
Date of Designation: June 2, 1954
Began Operating: School Year 1954-55

Vote: 673 For-14 Against-9 Blank or Void

Redesignation: Central School District No. 1 of the Towns of Beekman-

(7-9-54) town, Plattsburgh, Chazy, Altona, Clinton County

				Date
Dis	strict	Town	County	Effective
UF	5	Chazy	Clinton	6-22-54
		Beekmantown	Clinton	
C	8	Chazy	Clinton	6-22-54
C	7	Chazy	Clinton	6-22-54
		Beekmantown	Clinton	
000000000000	1	Beekmantown	Clinton	6-22-54
C	2	Beekmantown	Clinton	6-22-54
C	3	Beekmantown	Clinton	6 - 22 - 54
Č	4	Beekmantown	Clinton	6-22-54
Č	5	Beekmantown	Clinton	6-22-54
Č	6	Beekmantown	Clinton	6-22-54
Č	7	Beekmantown	Clinton	6-22-54
Č	8	Beekmantown	Clinton	6-22-54
Č	9	Beekmantown	Clinton	6-22-54
Ğ	12	Beekmantown	Clinton	6-22-54
Č	13	Beekmantown	Clinton	6-22-54
C.	14	Beekmantown	Clinton	6-22-54
C	11	Beekmantown	Clinton	6-22-54
^		Plattsburgh	Clinton	
C	15	Beekmantown	Clinton	6-22-54
^	_	Plattsburgh	Clinton	
CCCCC	3	Plattsburgh	Clinton	6-22-54
Č	4	Plattsburgh	Clinton	6-22-54
Č	5	Plattsburgh	Clinton	6-22-54
Č	7	Plattsburgh	Clinton	6-22-54
C	12	Plattsburgh	Clinton	6-22-54
_	_	Beekmantown	Clinton	
C	6	Altona	Clinton	6-22-54
		Chazy	Clinton	

CHAMPLAIN SCHOOL DISTRICT No. 1 Address: Champlain

Supervisory District No. 3 County: Clinton

School Referred to: CHAMPLAIN CENTRAL SCHOOL

Date of Meeting: April 30, 1941 Date of Designation: May 9, 1941 Began Operating: School Year 1941-42

Vote: 313 For-137 Against-2 Blank or Void

Designation: Central School District No. 1 of the Town of Champlain,

Clinton County

The original Central School District embraced the following school districts:

				Date
Dist	rict	Town	County	Effective
UF	1	Champlain	Clinton	~5-9 -4 1
С	2	Champlain	Clinton	5-9-41
C	3	Champlain	Clinton	5-9-41
C	4,	Champlain	Clinton	5-9-41
C	6	Champlain	Clinton	5-9-41
C	7	Champlain	Clinton	5-9-41
C	8	Champlain	Clinton	5-9-41
C	9	Champlain	Clinton	5-9-41

School district has been annexed as follows:

UF	5	Champlain	Clinton	7-3-56

UNION FREE SCHOOL DISTRICT

CHAZY SCHOOL DISTRICT No. 1 Supervisory District No. 3 Address: Chazy County: Clinton

CHAZY UNION FREE SCHOOL (Chazy, Champlain, Beekmantown)

The Reorganization Plan provides for the addition of the following school district:

Date
District Town County Effective
C 4 Chazy (Hay) Clinton

Note: UF 1 Chazy is a partially endowed school district and should be held open for possible combination with the Champlain Central School District at some future date.

ELLENBURG SCHOOL DISTRICT No. 1 Address: Ellenburg Depot

Supervisory District No. 2 County: Clinton

School Referred to: ELLENBURG CENTRAL SCHOOL

Date of Meeting: March 2, 1938
Date of Designation: March 23, 1938
Began Operating: School Year 1938-39

Vote: 337 For-52 Against-0 Blank or Void

Designation: Central School District No. 1 of the Towns of Ellenburg,

Altona, Mooers, Clinton, Clinton County

				Date
Dist	trict	Town	County	Effective
UF	21	Ellenburg	Clinton	3-23-38
		Altona	Clinton	
		Mooers	Clinton	
C	1	Ellenburg	Clinton	3-23-38
C	2 4	Ellenburg	Clinton	3-23-38
C	4	Ellenburg	Clinton	3-2 3- 38
C	6	Ellenburg	Clinton	3-23-38
00000000000000	7	Ellenburg	Clinton	3-23-38
C	10	Ellenburg	Clinton	3-23-38
C	11	Ellenburg	Clinton	3-23-38
C	12	Ellenburg	Clinton	3-23-38
C	13	Ellenburg	Clinton	3-23-38
C	14	Ellenburg	Clinton	3-23-38
C	15	Ellenburg	Clinton	3-23-38
C	18	Ellenburg	Clinton	3-23-38
C	19	Ellenburg	Clinton	3-23-38
C	3	Ellenburg	Clinton	3-23-38
_		Clinton	Clinton	
C	5	Ellenburg	Clinton	3-23-38
_		Clinton	Clinton	
С	16	Ellenburg	Clinton	3-23-38
_		Altona	Clinton	
С	11	Altona	Clinton	3-23-38
^		Ellenburg	Clinton	
C	14	Altona	Clinton	3-23-38
_		Ellenburg	Clinton	
C	19	Mooers	Clinton	3-23-38
C	20	Mooers	Clinton	3-23-38
C	14	Mooers	Clinton	3-23-38
0		Ellenburg	Clinton	
C	11	Clinton	Clinton	3-23-38
C	9	Clinton	Clinton	3-23-38
		Ellenburg	Clinton	

School districts have been annexed as follows:

				Date
District		Town	County	Effective
C	7	Clinton	Clinton	7-29-49
C	10	Clinton	Clinton	7-29-49
С	3	Clinton	Clinton	7-7-50
C	5	Clinton	Clinton	7-7-50
С	13	Clinton	Clinton	7-7-50
C	6	Clinton	Clinton	7-7-50
		Ellenburg	Clinton	
С	17	Ellenburg	Clinton	6-30-55
		Bellmont	Franklin	
C	20	Ellenburg	Clinton	6-30-55
		Bellmont	Franklin	

The Reorganization Plan provides for the addition of the following school districts:

UF	4	Dannemora (Lyon Mountain)	Clinton
C	3	Dannemora (Ledgers Corners)	Clinton
\mathbf{c}	5	Dannemora (Chazy Lake)	Clinton
\mathbf{c}	9	Ellenburg (Merrill)	Clinton

MOOERS SCHOOL DISTRICT No. 1

Address: Mooers Supervisory District No. 3 County: Clinton

School Referred to: MOOERS CENTRAL SCHOOL

Date of Meeting: June 29, 1936

Date of Designation: August 10, 1936 Began Operating: School Year 1936-37

Vote: 318 For-41 Against-1 Blank or Void

Designation: Central School District No. 1 of the Towns of Mooers,

Champlain, Chazy, Clinton County

The original Central School District embraced the following school districts:

ate
ctive
.0-36
.0-36
.0-36
.0-36
.0-36
.0-36
.0-36
.0-36
.0-36
.0-36
.0-36
.0-36
.0-36
.0-36
.0-36
.0-36

School districts have been annexed as follows:

С	2	Chazy	Clinton	7-1-38
C	3	Chazy	Clinton	7-1-38
		Altona	Clinton	
		Mooers	Clinton	

CS	1	Mooers (Mooers)	Clinton
CS	1	Altona (Altona)	Clinton

Address: Peru

County: Clinton

PERU SCHOOL DISTRICT No. 1

Supervisory District No. 1

School Referred to: PERU CENTRAL SCHOOL

Date of Meeting: November 18, 1937 Date of Designation: November 26, 1937 Began Operating: School Year 1938-39

Vote: 579 For-223 Against-2 Blank or Void

Designation: Central School District No. 1 of the Towns of Peru, Ausable, Saranac, Schuyler Falls, Black Brook, Clinton County

The original Central School District embraced the following school districts:

		_	_	Date
Dist	rict	Town	County	Effective 1 4 1
UF	1	Peru	Clinton	11-26-37
C	3	Peru	Clinton	11-26-37
C	4	Peru	Clinton	11-26-37
C	8	Peru	Clinton	11-26-37
000000000	9	Peru	Clinton	11-26-37
С	10	Peru	Clinton	11-26-37
С	11	Peru	Clinton	11-26-37
C	12	Peru	Clinton	11-26-37
C	14	Peru	Clinton	11-26-37
С	2	Peru	Clinton	11-26-37
		Ausable	Clinton	
С	5	Peru	Clinton	11-26-37
_		Ausable	Clinton	
С	7	Peru	Clinton	11-26-37
_		Ausable	Clinton	
C	6	Peru	Clinton	11-26-37
		Saranac	Clinton	
_		Schuyler Falls	Clinton	
С	13	Peru	Clinton	11-26-37
_		Black Brook	Clinton	
C	8	Schuyler Falls	Clinton	11-26-37
		Peru	Clinton	

School districts have been annexed as follows:

С	9	Schuyler Falls	Clinton	8-1-38
С	7	Black Brook	Clinton	12-15-47
C	4	Ausable	Clinton	9-25-48
		Peru	Clinton	
С	14	Black Brook	Clinton	8-31-51
С	10	Plattsburgh	Clinton	9-7-54

Dist	rict	Town	County	Date Effective
С	9	Plattsburgh Peru	Clinton Clinton	9-7-54
С	1	Schuyler Falls Peru	Clinton Clinton	6-30-55
С	2	Schuyler Falls Plattsburgh	Clinton Clinton	6-30-56
С	7	Schuyler Falls	Clinton	6-30-57

The Reorganization Plan provides for the addition of the following school district:

C	3	Schuyler Falls	(Mason Street)	Clinton	6-30-58
---	---	----------------	----------------	---------	---------

CITY SCHOOL DISTRICT PLATTSBURGH, CITY OF

SARANAC SCHOOL DISTRICT No. 1

Address: Saranac County: Clinton

Date

Supervisory District No. v School Referred to: SARANAC CENTRAL SCHOOL

Date of Meeting: December 20, 1929
Date of Designation: December 28, 1929
Began Operating: School Year 1930-31

Vote: 82 For-25 Against-0 Blank or Void

Designation: Central School District No. 1 of the Town of Saranac,

Clinton County

				Date
Dist	ric t	Town	County	Effective
C	1	Saranac	Clinton	12-28-29
С	2	Saranac	Clinton	12-28-29
С	3	Saranac	Clinton	12-28-29
C	5	Saranac	Clinton	12-28-29
C	8	Saranac	Clinton	12-28-29
000000000	10	Saranac	Clinton	12-28-29
C	12	Saranac	Clinton	12-28-29
C	13	Saranac	Clinton	12-28-29
С	16	Saranac	Clinton	12-28-29
Sch	ool di	stricts have been annexed as follows:		
C	21	Saranac	Clinton	9-15-42
CCC	7	Saranac	Clinton	7-1-43
C	19	Saranac	Clinton	7-1-43
_		Schuyler Falls	Clinton	
C	8	Plattsburgh	Clinton	7-1-43
С	11	Plattsburgh	Clinton	7-1-43
		Saranac	Clinton	
		Schuyler Falls	Clinton	
UF	13	Plattsburgh	Clinton	7-1-43
_	_	Schuyler Falls	Clinton	
С	б	Plattsburgh	Clinton	7-2-43
		Saranac	Clinton	
0	10	Dannemora	Clinton	
Č	10	Beekmantown	Clinton	7-3-43
С	17	Saranac	Clinton	9-1-44
0	^	Black Brook	Clinton	
C	9 4	Saranac	Clinton	7-15-46
L	4	Saranac	Clinton	4-5-48
С	15	Black Brook	Clinton	
C	13	Saranac Black Brook	Clinton	4- 5- 4 8
С	9	Black Brook	Clinton	0.4.40
C	7	DIRCK DIOOK	Clinton	8-4-49

Distri	ic t	Town	County	Date Effective
C	2	Dannemora	Clinton	7-17-50
•		Saranac	Clinton	
C	11	Saranac	Clinton	10-6-54
C	14	Saranac	Clinton	6-30-56
С	6	Schuyler Falls	Clinton	9-4-56
UF	5	Schuyler Falls	Clinton	6-30-57
		Plattsburgh	Clinton	
C	13	Black Brook	Clinton	6-30-57

The Reorganization Plan provides for the addition of the following school districts:

UF	1	Dannemora (Dannemora) Saranac	Clinton Clinton
UF	20	Saranac (Lepan)	Clinton
		Black Brook	Clinton
C	12	Black Brook (Riverview)	Clinton
		Saranac	Clinton
C	18	Saranac (Cherry Hill)	Clinton
		Black Brook	Clinton

Note: The following common school districts have been left for inclusion in CS 1 Jay (Au Sable Forks), Essex County:

8	Black Brook (Disco)	Clinton
б	Black Brook (Mitchell)	Clinton
	Peru	Clinton
	Ausable	Clinton
3	Ausable (Arnold Hill)	Clinton



SCHOOL DISTRICTS

OF

COLUMBIA COUNTY

All boundary lines and school district numbers refer to existing conditions as of July 1, 1957.

Supervisory District

Towns

- 1 Austerlitz, Canaan, Chatham, Ghent, Kinderhook, New Lebanon, Stockport, Stuyvesant
- 2 Ancram, Claverack, Clermont, Copake, Gallatin, Germantown, Greenport, Hillsdale, Livingston, Taghkanic

CLAVERACK SCHOOL DISTRICT No. 2

Address: Philmont

Supervisory District No. 2

County: Columbia

School Referred to: OCKAWAMICK CENTRAL SCHOOL

Date of Meeting: June 26, 1946 Date of Designation: June 4, 1946 Began Operating: School Year 1946-47

Vote: 455 For--33 Against-1 Blank or Void

Designation: Central School District No. 2 of the Towns of Claverack,

Ghent, Hillsdale, Austerlitz, Livingston, Taghkanic, Co-

lumbia County

				Date
Dis	trict	Town	County	Effective
UF	6	Claverack	Columbia	6-26-46
		Ghent	Columbia	
C	2	Claverack	Columbia	6-26-46
C	7	Claverack	Columbia	6-26-46
CCC	9	Claverack	Columbia	6-26-46
	12	Claverack	Columbia	6-26-46
C	5	Claverack	Columbia	6-26-46
		Taghkanic	Columbia	
C	8	Claverack	Columbia	6-26-46
		Chent	Columbia	
C	10	Claverack	Columbia	6-26-46
		Ghent	Columbia	
C	8	Ghent	Columbia	6-26-46
C	2	Ghent	Columbia	6-26-46
		Austerlitz	Columbia	
C	11	Hillsdale	Columbia	6-26-46
		Claverack	Columbia	
		Ghent	Columbia	
С	12	Hillsdale	Columbia	6-26-46
		Austerlitz	Columbia	
_		Ghent	Columbia	
C	13	Hillsdale	Columbia	6-26-46
		Austerlitz	Columbia	
C	2	Austerlitz	Columbia	6-26-46
		Hillsdale	Columbia	
С	12	Livingston	Columbia	6-26-4 6
		Claverack	Columbia	
		Taghkanic	Columbia	

GERMANTOWN SCHOOL DISTRICT No. 2 Address: Germantown

Supervisory District No. 2 County: Columbia

School Referred to: GERMANTOWN CENTRAL SCHOOL

Date of Meeting: June 26, 1931 Date of Designation: July 17, 1931 Began Operating: School Year 1931-32

Vote: 168 For-2 Against-0 Blank or Void

Designation: Central School District No. 2 of the Towns of German-

town, Clermont, Columbia County

The original Central School District embraced the following school districts:

Dist	ric t	Town	County	Date Effective
UF	2	Germantown	Columbia	7-17-31
		Clermont	Columbia	
С	1	Germantown	Columbia	7-17-31
C	3	Germantown	Columbia	7-17-31

School districts have been annexed as follows:

С	3	Clermont	Columbia	9-6-47
		Germantown	Columbia	
C	5	Clermont	Columbia	9-6-47
		Germantown	Columbia	
C	3	Livingston	Columbia	8-23-48
С	2	Livingston	Columbia	10-17-49
С	4	Livingston	Columbia	10-17-49
C	4,	Clermont	Columbia	8-31-51
С	1	Gallatin	Columbia	8-31-54
		Taghkanic	Columbia	
C	9	Livingston	Columbia	8-31-54

The Reorganization Plan provides for the addition of the following school districts:

C	4	Gallatin (Cross)	Columbia
		Taghkanic	Columbia
C	5	Gallatin (Suydam)	Columbia
		Taghkanic	Columbia
		Ancram	Columbia
C	1	Livingston (Livingston Village)	Columbia
\mathbf{C}	6	Livingston (Scudder Hook)	Columbia
C	4	Taghkanic (West Taghkanic)	Columbia

CHENT SCHOOL DISTRICT No. 1

Address: Chatham County: Columbia

Supervisory District No. 1 Co School Referred to: CHATHAM CENTRAL SCHOOL

Date of Meeting: June 28, 1955 Date of Designation: June 7, 1955 Began Operating: School Year 1955-56 Vote: 765 For-- 141 Against—13 Blank

Designation: Central School District No. 1 of the Towns of Ghent,

Austerlitz, Chatham, Canaan, Kinderhook, New Lebanon,

Columbia County

4,00				Dats
District		Town	County	Effective
UF	1	Ghent	Columbia	6-28-55
٠.	•	Chatham	Columbia	0 20-00
UF	1	Austerlitz	Columbia	6-28-55
	7	Ghent	Columbia	6-28-55
C	3	Ghent	Columbia	6-28-55
_		Austerlitz	Columbia	· 20 00
		Chatham	Columbia	
C	4	Ghent	Columbia	6-28-55
-		Kinderhook	Columbia	4 2 00
\mathbf{C}	4	Austerlitz	Columbia	6-28-55
C	3	Austerlitz	Columbia	6-28-55
		Chatham	Columbia	
		Ghent	Columbia	
C	5	Austerlitz	Columbia	6-28-55
		Canaan	Columbia	
C	1	Chatham	Columbia	6-28-55
00000	2 4	Chatham	Columbia	6-28-55
С		Chatham	Columbia	6-28-55
C	10	Chatham	Columbia	6-28-55
C	12	Chatham	Columbia	6-28-55
C	5	Chatham	Columbia	6-28-55
		Canaan	Columbia	
С	7	Chatham	Columbia	6-28-55
		Austerlitz	Columbia	
_		Canaan	Columbia	
С	11	Chatham	Columbia	6-28-55
_		Kinderhook	Columbia	
Ç	1	Canaan	Columbia	6-28-55
0000	3	Canaan	Columbia	6-28-55
C	4	Canaan	Columbia	6-28-55
C	5	Canaan	Columbia	6-28-5 5

District		Town	County	Da te Effective
С	2	Canaan Austerlitz	Columbia Columbia	6-28-55
С	9	Canaan Chatham	Columbia Columbia	6-28-55
С	8	Kinderhook Chatham Ghent	Columbia Columbia Columbia	6-28-55
С	6	New Lebanon Canaan Chatham	Columbia Columbia Columbia	6-28-55

HILLSDALE SCHOOL DISTRICT No. 1

Address: Hillsdale

Supervisory District No. 2

County: Columbia

School Referred to: ROELIFF JANSEN CENTRAL SCHOOL

Date of Meeting: February 27, 1931 Date of Designation: March 9, 1931 Began Operating: School Year 1931-32

Vote: 524 For-57 Against-0 Blank or Void

Designation: Central School District No. 1 of the Towns of Hillsdale, Copake, Claverack, Taghkanic, Austerlitz, Ancram, Gallatin, Columbia County; North East, Dutchess County

				Date
District		Town	County	Effective
UF	1	Hillsdale	Columbia	3-9-31
		Copake	Columbi a	
UF	8	Copake	Columbia	3-9-31
С	2	Hillsdale	Columbia	3-9-31
		Copake	Columbia	
000000	3	Hillsdale	Columbia	3-9-31
С	7	Hillsdale	Columbia	3-9-31
Ç	8	Hillsdale	Columbia	3-9-31
C	9	Hillsdale	Columbia	3-9-31
C	10	Hillsdale	Columbia	3-9-31
C	4,	Hillsdale	Columbia	3-9-31
		Claverack	Columbia	
_		Copake	Columbia	
С	5	Hillsdale	Columbi a	3-9-31
_	_	Claverack	Columbia	
С	6	Hillsdale	Columbia	3-9-31
_		Austerlitz	Columbia	
C	14	Hillsdale	Columbia	3-9-31
_	_	Austerlitz	Columbia	
C	1	Ancram	Columbia	3-9-31
_	_	North East	Dutchess	
C C	2	Ancram	Columbia	3-9-31
Č	4,	Ancram	Columbia	3-9-31
C	3	Ancram	Columbia	3-9-31
		Copake	Columbia	
_		Taghkanic	Columbia	
С	10	Ancram	Columbia	3.9-31
_	_	Gallatin	Columbia	
Č	1	Copake	Columbia	3-9-31
Č	2	Copake	Columbia	3-9-31
CCCC	2 3 5	Copake	Columbia	3-9-31
C	5	Copake	Columbia	3-9-31

Dis	trict	Town	County	Date Effective		
С	б	Copake	Columbia	3.9.31		
		Taghkanic	Columbia			
C	9	Copake	Columbia	3-9-31		
		Hillsdale	Columbia			
C	10	Copake	Columbia	3-9-31		
		Ancram	Columbia			
C	3	Taghkanic	Columbia	3-9-31		
CCC	6	Taghkanic	Columbia	3-9-31		
C	1	Taghkanic	Columbia	3-9-31		
		Copake	Columbia			
C	2	Taghkanic	Columbia	3-9-31		
		Copake	Columbia			
С	11	Claverack	Columbia	3-9-31		
Sch	School district has been annexed as follows:					
C	2	North East	Dutchess	5-25-49		
_	_	Ancram	Columbia	0-20-49		

PROPOSED ENLARGED CITY SCHOOL DISTRICT

HUDSON, CITY OF

HUDSON, CITY OF

Address: Hudson County: Columbia

School Referred to:

Date of Meeting:
Date of Designation:

Began Operating:

Vote:

Designation:

The Reorganization Plan provides for an enlarged city school district to embrace the following school districts:

				Date
Dist	trict	Town	County	Effective
Hu	dson,	City of	Columbia	
UF		Claverack (Claverack)	Columbia	
		Greenport	Columbia	
UF	1	Stockport (Stottville)	Columbia	
		Greenport	Columbia	
C	1	Greenport (Greenport)	Columbia	
C C C	1 3	Greenport (Greenport 3)	Columbia	
\mathbf{C}	4 2	Greenport (Mount Merino)	Columbia	
\mathbf{C}	2	Greenport (Swamp)	Columbia	
		Livingston	Columbia	
C	5 7	Livingston (Bells Pond)	Columbia	
\mathbf{C}	7	Livingston (Glenco Mills)	Columbia	
\mathbf{C}	11	Livingston (Gardner)	Columbia	
		Greenport	Columbia	
C	4	Claverack (Claverack 4)	Columbia	
\mathbf{C}	3	Claverack (Stone Mill)	Columbia	
		Greenport	Columbia	
\mathbf{C}	6	Ghent (Ghent 6)	Columbia	
		Claverack	Columbia	
		Stockport	Columbia	
C	5	Taghkanic (Reservoir)	Columbia	
		Claverack	Columbia	
		Livingston	Columbia	
		-		

KINDERHOOK SCHOOL DISTRICT No. 1 Address: Valatie

Supervisory District No. 1 County: Columbia

School Referred to: ICHABOD CRANE CENTRAL SCHOOL

Date of Meeting: June 29, 1954
Date of Designation: June 10, 1954
Began Operating: School Year 1954-55

Vote: 1,119 For-511 Against-38 Blank or Void

Designation: Central School District No. 1 of the Towns of Kinderhook,

Stuyvesant, Stockport, Ghent, Chatham, Columbia County;

Schodack, Nassau, Rensselaer County

				Date
District		Town	County	Effective
\mathbf{UF}	1	Kinderhook	Columbia	6-29-54
		Stuyvesant	Columbia	
\mathbf{UF}	2	Kinderhook	Columbia	6-29-54
C	5	Kinderhook	Columbia	6-29-54
C C C	6	Kinderhook	Columbia	6-29-54
C	3	Kinderhook	Columbia	6-29-54
		Chatham	Columbia	
C	4.	Kinderhook	Columbia	6-29-54
		Schodack	Rensselaer	
C	7	Kinderhook	Columbia	6-29-54
		Ghent	Columbia	
CCCCC	3	Stuyvesant	Columbia	6-29-54
C	4, 5 6	Stuyvesant	Columbia	6-29-54
C	5	Stuyvesant	Columbia	6-29-54
C	6	Stuyvesant	Columbia	6-29-54
C	1	Stuyvesant	Columbia	6-29 - 54
		Stockport	Columbia	
		Ghent	Columbia	
_		Kinderhook	Columbia	
C	2	Stuyvesant	Columbia	
_		Kinderhook	Columbia	
CCC	2 4	Stockport	Columbia	6-29 -54
Č	4,	Stockport	Columbia	6-29 - 54
C	3	Stockport	Columbia	6-29-54
0	_	Stuyvesant	Columbia	
C	5	Ghent	Columbia	6-29-54
0		Kinderhook	Columbia	
С	9	Chatham	Columbia	6-29-54
		Kinderhook	Columbia	
		Schodack	Rensselaer	
		Nassau	Rensselaer	

NEW LEBANON SCHOOL DISTRICT No. 1 Address: New Lebanon Supervisory District No. 1 County: Columbia

School Referred to: NEW LEBANON CENTRAL SCHOOL

Date of Meeting: July 19, 1928
Date of Designation: July 25, 1928
Began Operating: School Year 1928-29
Vote: 33 For-2 Against-0 Blank or Void

Designation: Central School District No. 1 of the Towns of New

Lebanon, Canaan, Columbia County

The original Central School District embraced the following school districts:

Dist	rict	Town	County	Date Effective
\mathbf{UF}	1	New Lebanon	Columbia	7-25-28
C	7	New Lebanon	Columbia	7-25-28
C	2	New Lebanon	Columbia	7-25-28
		Canaan	Columbia	
C	9	New Lebanon	Columbia	7-25-28
		Canaan	Columbia	

School districts have been annexed as follows:

С	6	New Lebanon	Columbia	2-5-29
С	6	Stephentown	Rensselaer	9-1-31
С	5	New Lebanon	Columbia	8-30-37
С	3	New Lebanon	Columbia	9-17-42
C	4	New Lebanon	Columbia	9-20-50
С	7	Stephentown	l{ensselaer	7-1-54
С	8	Chatham	Columbia	3-18-55
		New Lebanon	Columbia	
С	3	Chatham	Columbia	6-30-55
С	6	Chatham	Columbia	6-30-55
С	6	Canaan (Flat Brook)	Columbia	11-2-57
С	7	Canaan (Beebeville)	Columbia	11-2-57

The Reorganization Plan provides for the addition of the following school district:

C	2	New Lebanon	(Beacon Hill)	Columbia
		Canaan	•	Columbia

CS	1	New Lebanon (New Lebanon)	Columbia
CS	8	Nassau (East Nassau)	Rensselaer

SCHOOL DISTRICTS

OF

CORTLAND COUNTY

All boundary lines and school district numbers refer to existing conditions as of July 1, 1957.

Supervisory District

Towns

Sole

Cincinnatus, Cortlandville, Cuyler, Freetown, Harford, Homer, Lapeer, Marathon, Preble, Scott, Solon, Taylor, Truxton, Virgil, Willett

CINCINNATUS SCHOOL DISTRICT No. 1

Address: Cincinnatus

Supervisory District Sole

County: Cortland

School Referred to: CINCINNATUS CENTRAL SCHOOL

Date of Meeting: July 12, 1931 Date of Designation: July 1, 1931 Began Operating: School Year 1931-32

Vote: 306 For-109 Against-0 Blank or Void

Designation: Central School District No. 1 of the Towns of Cincinnatus, Willett, Cuyler, Freetown, Solon, Taylor, Truxton, Cortland County; German, Lincklaen, Pharsalia, Pitcher, Chenango County; Triangle, Broome County

				Date
Distr	ict	Town	County	Effective
UF	1	Cincinnatus	Cortland	7-1-31
	4	Cincinnatus	Cortland	7-1-31
C	6	Cincinnatus	Cortland	7-1-31
C		Pitcher	Chenango	7-1-31
0000000000000	1 2 3	Pitcher	Chenango	7-1-31
C	3	Pitcher	Chenango	7-1-31
C	4	Pitcher	Chenango	7-1-31
C	9 1	Pharsalia	Chenango	7-1-31
C		Willett	Cortland	7-1-31
C	1 2 3	Taylor	Cortland	7-1-31
С	2	Taylor	Cortland	7-1-31
C	3	Taylor	Cortland	7-1-31
С	6	Taylor	Cortland	7-1-31
C	7	Pitcher	Chenango	7-1-31
		Lincklaen	Chenango	
		Taylor	Cortland	
		Cuyler	Cortland	
С	2	Pharsalia	Chenango	7-1-31
		Pitcher	Chenango	
С	2	Willett	Cortland	7-1-31
		Cincinnatus	Cortland	
C	6	Willett	$\operatorname{Cortland}$	7-1-31
		Triangle	Broome	
C	2	German	Chenango	7-1-31
		Cincinnatus	Cortland	
C	3	German	Chenango	7-1-31
		Willett	Cortland	
		Cincinnatus	Cortland	
C	5	Cincinnatus	Cortland	7-1-31
		Willett	Cortland	

		<i>T</i>	Ct	Date
Dist	rict	Town	County	Effective
С	7	Cincinnatus	Cortland	7-1-31
		Taylor	Cortland	
		Pitcher	Chenango	
С	8	Cincinnatus	Cortland	7-1-31
_		Freetown	Cortland	
		Taylor	Cortland	
С	6	Solon	Cortland	7-1-31
•		Taylor	Cortland	
С	7	Taylor	Cortland	7-1-31
ŭ	•	Cincinnatus	Cortland	
С	4	Taylor	Cortland	7-1-31
u	-	Solon	Cortland	
С	8	Taylor	Cortland	7-1-31
u	•	Truxton	Cortland	
		Cuyler	Cortland	
		ou) ioi	Coxuana	
Scho	ool di	stricts have been annexed as follows:		
С	1	German	Chenango	7-1-39
u	-	McDonough	Chenango	1 - 1 - 0 5
		Pitcher	Chenango	
С	9	German		9-15-44
Č	2 5	German	Chenango Chenango	11-20-45
C	3			
C	J	German	Chenango	10-31-46

The Reorganization Plan provides for the addition of the following school district:

C	2	Freetown (East Freetown)	Cortland
		Solon	Cortland
		Taylor	Cortland

ENLARGED CITY SCHOOL DISTRICT

CORTLAND, CITY OF

CORTLAND, CITY OF

Address: Cortland

County: Cortland

Date

School Referred to: ENLARGED CITY SCHOOL DISTRICT OF THE CITY OF CORTLAND

Date of Meeting: *

Date of Designation: April 10, 1956 Began Operating: School Year 1956-57

Vote: *

Designation: City School District of the City of Cortland

The Reorganization Plan provides for the addition of the following school district:

District TownCounty

Effective Cortlandville (Somers) Cortland

Note: C 17 Cortlandville (Cortland County) was annexed to City of Cortland, June 30, 1950.

^{*} By Act of Legislature (Chapter 523, Laws of 1956) the City of Cortland became an Enlarged City School District.

CORTLANDVILLE SCHOOL DISTRICT No. 4 Address: McGraw Supervisory District Sole County: Cortland

School Referred to: McGRAW CENTRAL SCHOOL

Date of Meeting: June 29, 1950
Date of Designation: June 12, 1950
Began Operating: School Year 1950-51

Vote: 847 For-204 Against-7 Blank or Void

Designation: Central School District No. 4 of the Towns of Cortland-

ville, Solon, Virgil, Homer, Truxton, Freetown, Taylor,

Date

Cortland County

				Date
Dist	trict	Town	County	Effective
UF	13	Cortlandville	Cortland	6-29-50
•		Solon	Cortland	
С	4,	Cortlandville	Cortland	6-29-50
CCCC	9	Cortlandville	Cortland	6-29-50
C	12	Cortlandville	Cortland	6-29-50
C	5	Cortlandville	Cortland	6-29-50
		Homer	Cortland	
C	11	Cortlandville	Cortland	6-29-50
		Virgil	Cortland	
C	18	Cortlandville	Cortland	6-29-50
		Virgil	Cortland	
		Freetown	Cortland	
C	11	Virgil	Cortland	6-29-50
C	7	Solon	Cortland	6-29-50
CCCC	8 1	Solon	Cortland	6-29-50
C	1	Solon	Cortland	6-29-50
		Truxton	Cortland	
C	2	Solon	Cortland	6-29 <i>-</i> 50
		Cortlandville	Cortland	
C	3	Solon	Cortland	6-29-50
		Freetown	Cortland	
C	5	Solon	Cortland	6-29-50
		Taylor	Cortland	
C	9	Solon	Cortland	6-29-50
		Homer	Cortland	
		Truxton	Cortland	

HOMER SCHOOL DISTRICT No. 1

Supervisory District Sole County: Cortland

School Referred to: HOMER CENTRAL SCHOOL

Date of Meeting: June 4, 1946
Date of Designation: May 4, 1946

Began Operating: School Year 1946-47

Vote: 801 For-137 Against-2 Blank of Void

Designation: Central School District No. 1 of the Towns of Homer, Cortlandville, Scott, Preble, Cortland County; Summer-

hill, Sempronius, Cayuga County; Spafford, Onondaga

Address: Homer

County; Groton, Tompkins County

				Date
District		Town	County	Effective 5 3 2
UF	1	Homer	Cortland	6-4-46
		Cortlandville	Cortland	
UF	2	Scott	Cortland	6-4-46
		Spafford	Onondaga	
C	2	Ĥomer	Cortland	6-4-46
0000000000	2 3	Homer	Cortland	6-4-46
C	4	Homer	Cortland	6-4-46
С	7	Homer	Cortland	6-4-46
С	8	Homer	Cortland	6-4-46
С	9	Homer	Cortland	6-4-46
С	10	Homer	Cortland	6-4-46
С	11	Homer	Cortland	6-4-46
С	13	Homer	Cortland	6 -4-4 6
С	1	Scott	Cortland	6-4-4 6
_		Homer	Cortland	
C	4	Scott	Cortland	6- 4-4 6
		Sempronius	Cayuga	
_	_	Spafford	Onondaga	
С	7	Scott	Cortland	6-4-46
_	_	Preble	Cortland	
С	5	Homer	Cortland	6-4-46
^	•	Preble	Cortland	
Č	2	Cortlandville	Cortland	6 -4-4 6
Č	7	Cortlandville	Cortland	6-4-46
CCCC	8	Cortlandville	Cortland	6-4-46
C	3	Cortlandville	Cortland	6-4-46
0	_	Homer	Cortland	
C	б	Cortlandville	Cortland	6-4-46
		Groton	Tompkins	

				Date
Dis	trict	Town	County	Effective
C	10	Cortlandville	Cortland	6-4-46
ŭ		Homer	Cortland	
		Groton	Tompkins	
C	14	Cortlandville	Cortland	6-4-46
•		Groton	Tompkins	
С	4	Preble	Cortland	6-4-46
Č	6	Preble	Cortland	6-4-46
Č	10	Preble	Cortland	6-4-46
Č	5	Preble	Cortland	6-4-46
		Homer	Cortland	
C	7	Summerhill	Cayuga	6-4-46
C	4	Summerhill	Cayuga	6-4-46
		Homer	Cortland	
		Sempronius	Cayuga	

School districts have been annexed as follows:

С	10	Spafford	Onondaga	7-26-52
C	2	Summerhill	Cayuga	10-1-52
		Sempronius	Cayuga	

The Reorganization Plan provides for the addition of the following school district:

C 2 Spafford (Spafford Center) Onondaga

MARATHON SCHOOL DISTRICT No. 1

Address: Marathon

Supervisory District Sole

County: Cortland

School Referred to: MARATHON CENTRAL SCHOOL

Date of Meeting: July 21, 1930 Date of Designation: July 29, 1930 Began Operating: School Year 1930-31

Vote: 292 For-41 Against-0 Blank or Void

Designation: Central School District No. 1 of the Towns of Marathon,

Lapeer, Harford, Freetown, Virgil, Willett, Cincinnatus,

Cortland County; Lisle, Broome County

				Date
District		Town	County	Effective
UF	8	Marathon	Cortland	7-29-30
UF	2	Lisle	Broome	7-29-30
		Marathon	Cortland	
C	1	Freetown	Cortland	7-29-30
C	3	Freetown	Cortland	7-29-30
0000	8	Freetown	Cortland	7-29-30
C	4	Freetown	Cortland	7-29-30
		Marathon	Cortland	
C	1	Lapeer	Cortland	7-29-30
C	2 6	Lapeer	Cortland	7-29-30
0000000		Lapeer	Cortland	7-29 -30
C	7	Marathon	Cortland	7-29-30
C	9	Marathon	Cortland	7-29 -30
C	8	Virgil	Cortland	7-29-30
С	4,	Lapeer	Cortland	7-29-30
_		Harford	Cortland	
С	5	Lapeer	Cortland	7-29-30
		Marathon	Cortland	
_	_	Lisle	Broome	
С	7	Lapeer	Cortland	7-29-30
		Freetown	Cortland	
		Marathon	Cortland	
_		Virgil	Cortland	
С	4	Marathon	Cortland	7-29-30
•	_	Willett	Cortland	
C C	5	Marathon	Cortland	7-29-30
C	6	Marathon	Cortland	7-29-30
•	_	Cincinnatus	Cortland	
С	6	Freetown	Cortland	7-29-30
_	~	Willett	Cortland	
С	7	Virgil	Cortland	7-29-30
		Lapeer	Cortland	

School districts have been annexed as follows:

Dist	ric t	Town	County	Date Effective
С	5	Freetown	Cortland	8-25-38
Č	3	Lapeer	Cortland	8-28-41
-		Harford	Cortland	
C	6	Freetown	Cortland	8-19-42
Č	1	Harford	Cortland	8-19-42
Č	4	Virgil	Cortland	8-19-42
Č	7	Harford	Cortland	10-1-45
Č	7	Freetown	Cortland	7-31-46
Č	5	Harford	Cortland	6-13-51
		Richford	Tioga	

TRUXTON SCHOOL DISTRICT No. 6

Address: Truxton

Supervisory District Sole

County: Cortland

School Referred to: TRUXTON CENTRAL SCHOOL

Date of Meeting: March 11, 1931 Date of Designation: April 8, 1931 Began Operating: School Year 1931-32

Vote: 135 For-43 Against-0 Blank or Void

Designation: Central School District No. 6 of the Towns of Truxton,

Solon, Preble, Cuyler, Homer, Cortland County

The original Central School District embraced the following school districts:

usi	11003.			Date
Dist	rict	Town	County	Effective
\mathbf{UF}	6	Truxton	Cortland	4-8-31
C	1	Truxton	Cortland	4-8-31
Ċ	2	Truxton	Cortland	4-8-31
C	3	Truxton	Cortland	4-8-31
C C C	8	Truxton	Cortland	4-8-31
C	11	Truxton	Cortland	4-8-31
C	4	Truxton	Cortland	4-8-31
		Solon	Cortland	
C	5	Truxton	Cortland	4-8-31
		Preble	Cortland	
C	7	Truxton	Cortland	4-8-31
		Cuyler	Cortland	
C	4	Cuyler	Cortland	4-8-31
		Truxton	Cortland	
C	15	Cuyler	Cortland	4-8-31
		Truxton	Cortland	
C	12	Homer	Cortland	4-8-31
C	6	Homer	Cortland	4-8-31
		Truxton	Cortland	
C	11	\mathbf{Preble}	Cortland	4-8-31
		\mathbf{Homer}	Cortland	

CS	6	Truxton (Truxton)	Cortland
CS	1	DeRuyter (DeRuyter)	Madison

VIRGIL SCHOOL DISTRICT No. 2

Supervisory District Sole County: Cortland

Address: Virgil

School Referred to: VIRGIL CENTRAL SCHOOL

Date of Meeting: May 5, 1930

Date of Designation: May 22, 1930 Began Operating: School Year 1930-31

Vote: 137 For-42 Against-0 Blank or Void

Designation: Central School District No. 2 of the Towns of Virgil,

Harford, Lapeer, Cortlandville, Cortland County

The original Central School District embraced the following school districts:

				Date
District		Town	County	${\it Effective}$
UF	2	Virgil	Cortland	5-22-30
С	3	Virgil	Cortland	5-22-30
С	13	Virgil	Cortland	5-22-30
С	14	Virgil	Cortland	5-22-30
С	5	Virgil	Cortland	5-22-30
		Harford	Cortland	
С	12	Virgil	Cortland	5-22-30
		Harford	Cortland	
С	16	Virgil	Cortland	5-22-30
		Harford	Cortland	
С	9	Virgil	Cortland	5-22-30
		Cortlandville	Cortland	
С	10	Virgil	Cortland	5-22-30
		Harford	Cortland	
		Lapeer	Cortland	

School districts have been annexed as follows:

С	15	Virgil Cortlandville	Cortland Cortland	8-25-38
		Dryden	Tompkins	
С	16	Cortlandville	Cortland	9-19-41

The Reorganization Plan provides for the following central school combination:

CS	2	Virgil (Virgil)	Cortland
CS	1	Dryden (Dryden-McLean)	Tompkins

Note: C 2 Harford (Harford), Cortland County, has been left for inclusion in CS 1 Dryden (Dryden-McLean), Tompkins County.



SCHOOL DISTRICTS

OF

DELAWARE COUNTY

All boundary lines and school district numbers refer to existing conditions as of July 1, 1957.

Supervisory	
District	Towns
1	Deposit, Hancock, Masonville, Sidney, Tompkins
2	Colchester, Delhi, Hamden, Walton
3	Andes, Middletown, Roxbury
4,	Davenport, Franklin, Meredith
5	Bovina, Harpersfield, Kortright, Stamford

ANDES SCHOOL DISTRICT No. 2

Address: Andes

Supervisory District No. 3

County: Delaware

School Referred to: ANDES CENTRAL SCHOOL

Date of Meeting: October 26, 1933 Date of Designation: November 13, 1933 Began Operating: School Year 1934-35

Vote: 290 For-218 Against-0 Blank or Void

Designation: Central School District No. 2 of the Towns of Andes,

Delhi, Bovina, Delaware County

The original Central School District embraced the following school districts:

					Date
Dist	rict	Town	Ca	ounty .	Effective
UF	2	Andes	De	elaware	11-13-33
C	4	Andes	De	elaware	11-13-33
C	5	Andes	De	elaware	11-13-33
0000	7	Andes	De	elaware	11-13-33
С	9	Andes			11-13-33
С	14	Andes	D	elaware	11-13-33
C	15	Andes			11-13-33
C	17	Andes	De	elaware	11-13-33
000000	18	Andes			11-13-33
C	19	Andes	D	elawaro	11-13-33
C	20	Andes	D	elaware	11-13-33
C	21	Andes	\mathbf{D}_{0}	elaware	11-13-33
C	23	Andes	D	elaware	11-13-33
С	12	Andes	D	elaware	11-13-33
		Delhi	De	elaware	
Ç	7	Andes			11-13-33
		Bovina		elaware	
С	8	Andes			11-13-33
		Bovina	$\mathbf{D}_{\mathbf{c}}$	elaware	

School districts have been annexed as follows:

001	100x u	mineral mana beam annexed	WD X0401101	
C	16	Andes	Delaware	8-20-40
		Middletown	Delaware	
C	22	Andes	Delaware	8-20-40
С	1	Andes	Delaware	11-24-43

CS	2	Andes (Andes)	Delaware
CS	1	Middletown (Margaretville)	Delaware
CS	2	Roxbury (Roxbury)	Delaware

COLCHESTER SCHOOL DISTRICT No. 1 Address: Downsville

Supervisory District No. 2 County: Delaware

School Referred to: DOWNSVILLE CENTRAL SCHOOL

Date of Meeting: August 2, 1938
Date of Designation: August 3, 1938
Began Operating: School Year 1939-40

Vote: 289 For-42 Against-0 Blank or Void

Redesignation: Central School District No. 1 of the Towns of Colchester,

(1-23-47) Hamden, Hancock, Walton, Andes, Tompkins, Delaware

County

The original Central School District embraced the following school districts:

				Date
Dist	rict	Town	County	Effective
UF	21	Colchester	Delaware	8-3-38
C	1	Colchester	Delaware	8-3-38
C	2	Colchester	Delaware	8-3-38
C	4	Colchester	Delaware	8-3-38
C	5	Colchester	Delaware	8-3-38
C	7	Colchester	Delaware	8-3-38
С	8	Colchester	Delaware	8-3-38
0000000	9	Colchester	Delaware	8-3-38
С	13	Colchester	Delaware	8-3-38
C	19	Colchester	Delaware	8-3-38
С	10	Colchester	Delaware	8-3-38
		Hamden	Delaware	
C	18	Colchester	Delaware	8-3-38
		Hamden	Delaware	
C	15	Colchester	Delaware	8-3-38
		Walton	Delaware	
C	17	Colchester	Delaware	8-3-38
		Walton	Delaware	
C	30	Colchester	Delaware	8-3-38
		Andes	Delaware	
C	3	Hancock	Delaware	8-3-38
C	7	Hamden	Delaware	8-3-38
C	8	Hamden	Delaware	8-3-38
C	10	Hamden	Delaware	8-3-38
		Colchester	Delaware	

School districts have been annexed as follows:

C	16	Tompkins	Delaware	11-11-46
		Hancock	Delaware	
C	21	Walton	Delaware	8-15-47
		Colchester	Delaware	

DAVENPORT SCHOOL DISTRICT No. 1

Supervisory District No. 4

Address: Davenport
County: Delaware

School Referred to: CHARLOTTE VALLEY CENTRAL SCHOOL

Date of Meeting: September 21, 1938 Date of Designation: September 22, 1938 Began Operating: School Year 1939-40

Vote: 249 For-207 Against-1 Blank or Void

Designation: Central School District No. 1 of the Towns of Davenport, Kortright, Harpersfield, Meredith, Delaware County;

Maryland, Worcester, Otsego County; Summit, Schoharie

County

The original Central School District embraced the following school districts:

				Date
Dis	tric t	Town	County	Effective
UF	7	Davenport	Delaware	9-22-38
C	3	Davenport	Delaware	9-22-38
C C C	3 5	Davenport	Delaware	9-22-38
C	17	Davenport	Delaware	9-22-38
С	1	Davenport	Delaware	9-22-38
		Kortright	Delaware	
С	9	Davenport	Delaware	9-22-38
		Kortright	Delaware	
С	18	Davenport	Delaware	9-22-38
		Kortright	Delaware	
C	4,	Davenport	Delaware	9-22-38
		Maryland	Otsego	
C	8	Davenport	Delaware	9-22-38
		Maryland	Otsego	
C	10	Davenport	Delaware	9-22-38
		Harpersfield	Delaware	
		Maryland	Otsego	
C	5	Harpersfield	Delaware	9-22-38
C	15	Harpersfield	Delaware	9-22-38
C	15	Kortright	Delaware	9-22-38
		Davenport	Delaware	
С	15	$\mathbf{Mexedith}$	Delaware	9-22-38
		Kortright	Delaware	
		Davenport	Delaware	
C	5	Summit	Schoharie	9-22-38
		Worcester	Otsego	
		Harpersfield	Delaware	

School districts have been annexed as follows:

C	2	Davenport	Delaware	8-17-56
C	6	Davenport	Delaware	8-17-56

District	Town	County	Date Effective
C 14	Summit Worcester	Schoharie Otsego	9-9-57

The Reorganization Plan provides for the addition to Oneonta Enlarged City School District of:

CS 1 Davenport (Charlotte Valley) Delaware CS 1 Laurens (Laurens) Otsego

DELHI SCHOOL DISTRICT No. 1

Address: Delhi County: Delaware

Supervisory District No. 2

County: Delaware

School Referred to: DELAWARE ACADEMY AND CENTRAL SCHOOL

Date of Meeting: May 4, 1936
Date of Designation: May 23, 1936
Began Operating: School Year 1936-37

Vote: 569 For-237 Against-5 Blank or Void

Designation: Central School District No. 1 of the Towns of Delhi,

Kortright, Meredith, Franklin, Hamden, Bovina, Dela-

ware County

				Date
Dist	trict	Town	County	Effective
UF	16	Delhi	Delaware	5-23-36
C	2	Delhi	Delaware	5-23-36
C	3	\mathbf{Delhi}	Delaware	5-23-36
C	4	Delhi	Delaware	5-23-36
0000000000	6	Delhi	Delaware	5-23-36
C	9	\mathbf{Delhi}	Delaware	5-23-36
C	10	Delhi	Delaware	5-23-36
C	12	Delhi	Delaware	5-23-36
C	14	Delhi	Delaware	5-23-36
C	17	Delhi	Delaware	5-23-36
C	1	\mathbf{Delhi}	$\mathbf{Delaware}$	5-23-36
		Kortright	Delaware	
C	5	Delhi	Delaware	5-23-36
		Meredith	Delaware	
C	11	Delhi	Delaware	5-23-36
		Meredith	$\mathbf{Delaware}$	
C	7	Delhi	Delaware	5-23-36
		Meredith	Delaware	
_		Franklin	\mathbf{D} elaware	
C	8	Delhi	Delaware	5-23- 36
_		Hamden	Delaware	
C	13	Delhi	Delaware	5-23-36
_		Hamden	Delaware	
C	15	Delhi	Delaware	5-23-36
_		Hamden	$\mathbf{Delaware}$	
C	18	Delhi	Delaware	5-23-36
_	_	Hamden	Delaware	
С	6	Bovina	Delaware	5-23-36
~		Delhi	<u>D</u> elaware	
C	3	Hamden	Delaware	5-23-36
C	6	Hamden	Delaware	5-23-36
		Delhi	Delaware	

Dis	trict	Town	County	$egin{array}{c} Date \ Effective \end{array}$
C	9	Hamden	Delaware	5-23-36
•	_	Delhi	Delaware	
С	12	Meredith	$\mathbf{Delaware}$	5-23-36
Č	1	Meredith	Delaware	5-23-36
		Kortright	$\operatorname{Delaware}$	
		Delhi	Delaware	
C	8	$\mathbf{Meredith}$	$\operatorname{Delaware}$	5-23-36
		Delhi	$\mathbf{Delaware}$	
C	9	Meredith	Delaware	5-23-36
		Delhi	Delaware	
С	10	Meredith	Delaware	5-23-36
		Delhi	Delaware	

School districts have been annexed as follows:

С	13	Meredith	Delaware	10-31-45
C	4,	Hamden	Delaware	8-16-52
		Delhi	Delaware	
C	14	Hamden	Delaware	6-30-55
C	15	Hamden	Delaware	6-30-55
C	11	Hamden	Delaware	6-30-55
		Delhi	Delaware	
		Franklin	Delaware	
C	4,	Meredith	Delaware	7-7-56
C	2	Meredith	Delaware	8-21-57

The Reorganization Plan provides for the addition of the following school districts:

C	1	Bovina (Maynard)	Delaware
C	3	Bovina (Bovina 3)	Delaware
\mathbf{C}	4.	Bovina (Bovina Center)	Delaware
\mathbf{C}	9	Bovina (Bovina 9)	Delaware
C	11	Bovina (Coulter Brook)	Delaware
C	5	Bovina (Miller Avenue)	Delaware
		Delhi	Delaware
\mathbf{C}	10	Bovina (Bramley Mountain)	Delaware
		Delhi	Delaware
C	2	Hamden (Hamden Village)	Delaware
C	11	Meredith (Meridale)	Delaware
C	16	Meredith (Shackport)	Delaware

\mathbf{CS}	1	Delhi (Delaware)	Delaware
\mathbf{CS}	16	Franklin (Abraham L. Kellogg)	Delaware

FRANKLIN SCHOOL DISTRICT No. 1

Address: Franklin

Supervisory District No. 4

County: Delaware

School Referred to: FRANKLIN CENTRAL SCHOOL

Date of Meeting: June 8, 1929

Date of Designation: June 26, 1929

Began Operating: School Year 1929-30

Vote: 189 For-32 Against-0 Blank or Void

Designation: Central School District No. 1 of the Towns of Franklin,

Sidney, Delaware County; Otego, Otsego County

The original Central School District embraced the following school

districts:

				Date
Dist	rict	Town	County	Effective
UF	10	Franklin	Delaware	6-26-29
C	1	Franklin	Delaware	6-26-29
C	2	Franklin	Delaware	6-26-29
C	3	Franklin	Delaware	6-26-29
C	5	Franklin	Delaware	6-26-29
C	6	Franklin	Delaware	6-26-29
C	8	Franklin	Delaware	6-26-29
C	12	Franklin	Delaware	6-26-29
C	13	Franklin	Delaware	6-26-29
C	22	Franklin	Delaware	6-26-29
C	9	Franklin	Delaware	6-26-29
		Otego	Otsego	
C	5	Sidney	Delaware	6-26-29
		Franklin	Delaware	
\mathbf{C}	17	Sidney	Delaware	6-26-29
		Franklin	Delaware	

School districts have been annexed as follows:

C	14	Franklin	Delaware	7-18-29
C	24	Franklin	Delaware	10-10-30
С	11	Davenport	Delaware	8-15-41
С	15	Franklin	Delaware	8-20-41
C	. 7	Franklin	Delaware	8-25-41
		Meredith	Delaware	
		Davenport	Delaware	
C	18	Franklin	Delaware	9-3-42
		Walton	Delaware	
C	20	Franklin	Delaware	8-17-56

The Reorganization Plan provides for the addition of the following school districts:

Dis	trict	Town	County	Date Effec t ive
C	16	Davenport (Coe Hill)	Delaware	
		Meredith	Delaware	
C	17	Meredith (Huftalen)	Delaware	

CS	1	Franklin (Franklin)	Delaware
CS	1	Otego (Otego)	Otsego
CS	2	Unadilla (Unadilla)	Otsego

FRANKLIN SCHOOL DISTRICT No. 16 Address: Treadwell

Supervisory District No. 4 County: Delaware

School Referred to: ABRAHAM L. KELLOGG CENTRAL SCHOOL

Date of Meeting: November 6, 1926
Date of Designation: November 18, 1926
Began Operating: School Year 1927-28

Vote: 99 For-61 Against-0 Blank or Void

Designation: Central School District No. 16 of the Towns of Franklin,

Meredith, Delaware County

The original Central School District embraced the following school districts:

	_	_	_Date
trict	Town	County	Effective
16	Franklin	Delaware	11-18-26
21	Franklin	Delaware	11-18-26
23	Franklin	Delaware	11-18-26
5	Meredith	Delaware	11-18-26
6	Meredith	Delaware	11-18-26
7	Meredith	Delaware	11-18-26
	Franklin	Delaware	
14	Meredith	Delaware	11-18-26
	Franklin	Delaware	
	21 23 5 6 7	 16 Franklin 21 Franklin 23 Franklin 5 Meredith 6 Meredith 7 Meredith Franklin 14 Meredith 	16FranklinDelaware21FranklinDelaware23FranklinDelaware5MeredithDelaware6MeredithDelaware7MeredithDelawareFranklinDelaware14MeredithDelaware

School districts have been annexed as follows:

C	4	Franklin	Delaware	9-1-30
C	19	Franklin	Delaware	9-1-30
C	11	Franklin	Delaware	10-15-45

CS	16	Franklin (Abraham	L.	Kellogg)	Delaware
\mathbf{CS}	1	Delhi (Delaware)		007	Delaware

HANCOCK SCHOOL DISTRICT No. 6

Supervisory District No. 1

Address: Hancock
County: Delaware

School Referred to: HANCOCK CENTRAL SCHOOL

Date of Meeting: January 30, 1931 Date of Designation: March 4, 1931 Began Operating: School Year 1931-32

Vote: 316 For-79 Against-0 Blank or Void

Designation: Central School District No. 6 of the Towns of Hancock,

Tompkins, Delaware County

The original Central School District embraced the following school districts:

				Date
Dist	rict	Town	County	${\it Effective}$
UF	20	Hancock	Delaware	3-4-31
C	6	Hancock	Delaware	3-4-31
C	7	Hancock	Delaware	3-4-31
C	10	Hancock	Delaware	3-4-31
С	14	Hancock	Delaware	3-4-31
С	15	Hancock	Delaware	3-4-31
С	18	Hancock	Delaware	3-4-31
С	23	Hancock	Delaware	3-4-31
C	26	Hancock	Delaware	3-4-31
		Tompkins	Delaware	
C	18	Tompkins	Delaware	3-4-31
С	19	Tompkins	Delaware	3.4-31
		Hancock	Delaware	

School districts have been annexed as follows:

C	17	Tompkins	Delaware	10-24-31
С	19	Hancock	Delaware	11-18-31
С	1	Deposit	Delaware	10-5-32

The Reorganization Plan provides for the addition of the following school districts:

C	4.	Hancock (Hancock 4)	Delaware
C	9	Hancock (Fishs Eddy)	Delaware
\mathbf{C}	16	Hancock (East Branch)	Delaware
C	5	Hancock (Readburn)	Delaware
		Tompkins	Delaware
C	15	Tompkins (Upper Readburn)	Delaware

MIDDLETOWN SCHOOL DISTRICT No. 1 Address: Margaretville

Supervisory District No. 3 County: Delaware

School Referred to: MARGARETVILLE CENTRAL SCHOOL

Date of Meeting: August 11, 1938
Date of Designation: August 15, 1938
Began Operating: School Year 1939-40

Vote: 477 For-180 Against-4 Blank or Void

Designation: Central School District No. 1 of the Towns of Middletown, Andes, Bovina, Roxbury, Delaware County;

Hardenburg, Ulster County

				Date
Dis	trict	Town	County	Effective
UF	17	Middletown	Delaware	8-15-38
C	3	Middletown	Delaware	8-15-38
C	10	Middletown	Delaware	8-15-38
C	13	Middletown	Delaware	8-15-38
CCCCCCC	16	Middletown	Delaware	8-15-38
C	22	Middletown	Delaware	8-15-38
С	24	Middletown	Delaware	8-15-38
C	11	Middletown	Delaware	8-15-38
		Andes	Delaware	
C	15	Middletown	Delaware	8-15-38
_		Andes	Delaware	
C	12	Middletown	Delaware	8-15-38
_		Bovina	Delaware	
C	25	Middletown	Delaware	8-15-38
		Hardenburg	Ulster	
_		Andes	Delaware	
C	13	Andes	Delaware	8-15-38
_	_	Middletown	Delaware	
Č	1	Hardenburg	Ulster	8-15-38
C	2	Hardenburg	Ulster	8-15-38
0		Middletown	Delaware	
C	4	Hardenburg	Ulster	8-15-38
0	10	Middletown	Delaware	
C	18	Roxbury	Delaware	8-15-38
		Middletown	Delaware	
Sch	ool dis	stricts have been annexed as follows:		
C	7			
(Pa	rt of)	Middletown	Delaware	7-7-39
•	,	Shandaken	Ulster	
		Hardenburg	Ulster	
C	18	Middletown	Delaware	8-20-40

The Reorganization Plan provides for the addition of the following school districts:

				Date
Dis	trict	Town	County	Effective
UF	21	Middletown (Fleischmans)	Delaware	
		Shandaken `	Ulster	
C	8	Middletown (Clovesville)	Delaware	
Č	14	Middletown (Lower Bedell)	Delaware	
Č	19	Middletown (Portertown)	Delaware	
Č	5	Middletown (Townsend		
		Hollow)	Delaware	
		Halcott	Greene	
		Lexington	Greene	
C	6	Roxbury (Bedell)	Delaware	
C	1	Halcott (West Settlement)	Greene	
Č	2	Halcott (Church)	Greene	
Č	3	Halcott (Halcott Center)	Greene	
C	4	Halcott (Johnson Hollow)	Greene	

CS	1	Middletown (Margaretville)	Delaware
CS	2	Andes (Andes)	Delaware
CS	2	Roxbury (Roxbury)	Delaware

ROXBURY SCHOOL DISTRICT No. 1

Address: Grand Gorge

Supervisory District No. 3

County: Delaware

School Referred to: GRAND GORGE CENTRAL SCHOOL

Date of Meeting: June 4, 1929

Date of Designation: August 2, 1929
Began Operating: School Year 1929-30
Vote: 72 For—17 Against—0 Blank or Void

Designation: Central School District No. 1 of the Towns of Roxbury,

Delaware County; Gilboa, Schoharie County

The original Central School District embraced the following school districts:

District	t Town	County	D at e Effective
UF 19		Delaware	8-2-29
C 10		Delaware	8-2-29
C 14		Delaware	8-2-29
C 16	Roxbury	Delaware	8-2-29
C 20) Roxbury	Delaware	8-2-29
C 11	Roxbury	Delaware	8-2-29
	Gilboa	Schoharie	

School districts have been added as follows:

C	9	Lexington	Greene	7-1-37
C	12	Lexington	Greene	7-1-37
C	3	Prattsville	Greene	7-1-37
		Roxbury	Delaware	

CS	1	Roxbury (Grand Gorge)	Delaware
CS	1	Stamford (Stamford)	Delaware
CS	2	Stamford (South Kortright)	Delaware
CS	1	Jefferson (Jefferson)	Schoharie

ROXBURY SCHOOL DISTRICT No. 2

Address: Roxbury

Date

Supervisory District No. 3

County: Delaware

School Referred to: ROXBURY CENTRAL SCHOOL

Date of Meeting: June 26, 1930 Date of Designation: July 11, 1930 Began Operating: School Year 1930-31

Vote: 158 For-13 Against-0 Blank or Void

Designation: Central School District No. 2 of the Town of Roxbury,

Delaware County

The original Central School District embraced the following school districts:

				Date
Dist	rict	Town	County	Effective
UF	15	Roxbury	Delaware	7-11-30
C	2	Roxbury	Delaware	7-11-30
C	3	Roxbury	Delaware	7-11-30
C	4	Roxbury	Delaware	7-11-30
C	5	Roxbury	Delaware	7-11-30
C	8	Roxbury	Delaware	7-11-30
C	9	Roxbury	Delaware	7-11-30
C	12	Roxbury	Delaware	7-11-30
C	13	Roxbury	Delaware	7-11-30
С	17	Roxbury	Delaware	7-11-30
Sch	ool d	istricts have been annexed as follows:		
C	۵	Middletown	Delaware	6-30-30

C	9	Middletown	Delaware	6-30-39
C	26	Middletown	Delaware	6 - 30-39

\mathbf{CS}	2	Roxbury (Roxbury)	Delaware
\mathbf{cs}	2	Andes (Andes)	Delaware
CS	1	Middletown (Margaretville)	Delaware

SIDNEY SCHOOL DISTRICT No. 1

Address: Sidney

Supervisory District No. 1

County: Delaware

School Referred to: SIDNEY CENTRAL SCHOOL

Date of Meeting: May 2, 1941

Date of Designation: June 21, 1941 Began Operating: School Year 1941-42

Vote: 700 For-136 Against-1 Blank or Void

Designation: Central School District No. 1 of the Towns of Sidney,

Franklin, Masonville, Delaware County; Unadilla, Otsego

County; Guilford, Chenango County

The original Central School District embraced the following school districts:

				Date
Dis	trict	Town	County	Effective
UF	1	Sidne y	Delaware	6-21-41
		Unadilla	Otsego	
C	2	Sidney	Delaware	6-21-41
С	9	Sidney	Delaware	6-21-41
C	11	Sidney	Delaware	6-21-41
C	12	Sidney	Delaware	6-21-41
С	13	Sidney	Delaware	6-21-41
C	15	Sidney	Delaware	6-21-41
C	7	Sidney	Delaware	6-21-41
		Franklin	Delaware	
С	16	Sidney	Delaware	6-21-41
		Franklin	Delaware	
C	1	Masonville	Delaware	6-21-41
C	2	Masonville	Delaware	6-21-41
C	5	Mason v ille	Delaware	6-21-41
C C	6	Masonville	Delaware	6-21-41
Č	9	Masonville	Delaware	6-21-41
	11	Masonville	Delaware	6-21-41
C	13	Masonville	Delaware	6-21-41
C	8	Masonville	Delaware	6-21-41
_		Sidney	Delaware	
C	15	Unadilla	Otsego	6-21-41
C	17	Guilford	Chenango	6-21-41
		Unadilla	Otsego	

School district has been annexed as follows:

С	14	Masonville Sidney	Delaware Delaware	12-1-52
			~ Old IV all	

District	Town		ctive
CS 1	Sidney (Sidney) Guilford (Guilford)	Delaware Chenango	

STAMFORD SCHOOL DISTRICT No. 1

Supervisory District No. 5

Address: Stamford
County: Delaware

School Referred to: STAMFORD CENTRAL SCHOOL

Date of Meeting: November 1, 1935 Date of Designation: December 4, 1935 Began Operating: School Year 1936-37

Vote: 371 For-281 Against-1 Blank or Void

Designation: Central School District No. 1 of the Towns of Stamford, Harpersfield, Kortright, Roxbury, Delaware County; Jef-

ferson, Gilboa, Schoharie County

The original Central School District embraced the following school districts:

				Date
Dist	trict	Town	County	Effective
UF	1	Stamford	Delaware	12-4-35
		Harpersfield	Delaware	
		Jefferson	Schoharie	
		Gilboa	Schoharie	
С	1	Harpersfield	Delaware	12-4-35
C	17	Harpersfield	Delaware	12-4-35
С	2	Harpersfield	Delaware	12-4-35
		Jefferson	Delaware	
C	8	Harpersfield	Delaware	12-4-35
_		Jefferson	Delaware	
C	3	Harpersfield	Delaware	12-4-35
_		Kortright	Delaware	
С	14	Harpersfield	Delaware	12-4-35
_	_	Stamford	Delaware	
Č	8	Jefferson	Schoharie	12-4-35
С	7	Gilboa	Schoharie	12-4-35
		Stamford	Delaware	
_	7.4	Roxbury	Delaware	
Č	14	Gilboa	Schoharie	12-4-35
C	5	Kortright	$\mathbf{Delaware}$	12 -4 -35

\mathbf{CS}	1	Stamford (Stamford)	Delaware
CS	2	Stamford (South Kortright)	Delaware
CS	1	Roxbury (Grand Gorge)	Delaware
\mathbf{CS}	1	Jefferson (Jefferson)	Schoharie

STAMFORD SCHOOL DISTRICT No. 2 Address: South Kortright

Supervisory District No. 5 County: Delaware

School Referred to: SOUTH KORTRIGHT CENTRAL SCHOOL

Date of Meeting: August 24, 1938
Date of Designation: August 30, 1938
Began Operating: School Year 1939-40

Vote: 298 For-197 Against-0 Blank or Void

Designation: Central School District No. 2 of the Towns of Stamford,

Kortright, Delhi, Harpersfield, Meredith, Bovina, Dela-

ware County

				Date
Dist	rict	Town	County	Effective
UF	4.	Stamford	Delaware	8-30-38
UF	ī	Kortright	Delaware	8-30-38
-		Stamford	Delaware	
		Delhi	Delaware	
C	2	Stamford	Delaware	8-30-38
Č	3	Stamford	Delaware	8-30-38
00000	6	Stamford	Delaware	8-30-38
č	7	Stamford	Delaware	8-30-38
Č	9	Stamford	Delaware	8-3 0-38
Č	10	Stamford	Delaware	8-30-38
Č	5	Stamford	Delaware	8-30-38
_		Kortright	Delaware	
C	3	Kortright	Delaware	8-30-38
Č	7	Kortright	Delaware	8-30-38
Č	8	Kortright	Delaware	8-30-38
C C C C C C C C C C	9	Kortright	Delaware	8-30-38
C	10	Kortright	Delaware	8-30-38
C	12	Kortright	Delaware	8-30-38
C	13	Kortright	Delaware	8-30-38
C	14	Kortright	Delaware	8-30-38
C	16	Kortright	Delaware	8-30-38
C	4	Kortright	Delaware	8-30-38
		Stamford	Delaware	
C	11	Kortright	Delaware	8-30-38
_		Meredith	Delaware	. 0.00.00
Č	6	Harpersfield	Delaware	8-30-38
C	10	Harpersfield	Delaware	8-30-38
0	•	Kortright	Delaware Delaware	8-30-38
C	2	Bovina	Delaware	0-00-00

Distr	ict	Town	County	Date Effective
CS CS CS	$\begin{matrix} 2\\1\\1\\1\end{matrix}$	Stamford (South Kortright) Stamford (Stamford) Roxbury (Grand Gorge) Jefferson (Jefferson)	Delaware Delaware Delaware Schoharie	-

WALTON SCHOOL DISTRICT No. 1

Address: Walton

Supervisory District No. 2

County: Delaware

School Referred to: WALTON CENTRAL SCHOOL

Date of Meeting: May 24, 1949
Date of Designation: April 19, 1949
Began Operating: School Year 1949-50

Vote: 649 For-143 Against-1 Blank or Void

Designation: Central School District No. 1 of the Towns of Walton, Hamden, Tompkins, Franklin, Sidney, Delaware County

D		m	G	Date
Dist		Town	County	$\pmb{\mathit{Effective}}$
UF	1	Walton	Delaware	5-24-49
C	2	Walton	Delaware	5-24-49
C	3	Walton	Delaware	5-24-49
C	4	Walton	$\mathbf{Delaware}$	5-24-49
C	5	Walton	Delaware	5 - 24-49
C	б	Walton	Delaware	5-24-49
C	7	Walton	Delaware	5-24-49
C	8	Walton	Delaware	5-24-49
C	13	Walton	Delaware	5-24-49
C	16	Walton	Delaware	5-24-49
0000000000000	17	Walton	Delaware	5-24-49
C	18	Walton	Delaware	5-24-49
C	19	Walton	Delaware	5-24-49
C	9	Walton	Delaware	5-24-49
		Sidney	Delaware	
C	10	Walton	Delaware	5-24-49
		Franklin	Delaware	
C	11	Walton	Delaware	5-24-49
		Tompkins	Delaware	
C	12	Walton	Delaware	5-24-49
		Hamden	Delaware	
C	14	Walton	Delaware	5-24 -4 9
		Hamden	Delaware	
C	20	Walton	Delaware	5-24-49
		Hamden	Delaware	
C	13	Hamden	Delaware	5-24-49
C	1	Hamden	Delaware	5-24-49
		Walton ·	Delaware	
C	12	Hamden	Delaware	5-24-49
		Walton	Delaware	
C	5	Hamden	Delaware	5-24-49
		Walton	Delaware	
		Franklin	Delaware	

		_		Date
Dis	trict	Town	County	Effective
С	17	Franklin	Delaware	5-24-49
		Walton	Delaware	
С	9	Tompkins	Delaware	5-24-49
C	21	Tompkins	Delaware	5-24-49
C	7	Tompkins	Delaware	5-24-49
		Walton	Delaware	
C	10	Tompkins	Delaware	5-24-49
		Walton	Delaware	
С	14	Tompkins	Delaware	5-24-49
		Walton	Delaware	

The Reorganization Plan provides for the addition of the following school districts:

\mathbf{c}	5	Tompkins (Jackson)	Delaware
\mathbf{C}	8	Tompkins (Bullock Hill)	Delaware
\mathbf{c}	11	Tompkins (Finch Valley)	Delaware
\mathbf{c}	12	Tompkins (Granton)	Delaware
\mathbf{c}	6	Tompkins (Trout Creek)	Delaware
		Masonville	Delaware

Note: The following common school districts have been left for inclusion in CS 1 Sanford (Deposit) in Broome County.

3	Tompkins	(Close)	Delaware
4	Tompkins	(Rockroyal)	Delaware
20	Tompkins	(Johnny Brook)	Delaware
22	Tompkins	(Dry Brook)	Delaware

SCHOOL DISTRICTS

OF

DUTCHESS COUNTY

All boundary lines and school district numbers refer to existing conditions as of July 1, 1957.

Supervisory District

Towns

- 1 Beekman, East Fishkill, Fishkill, Pawling, Union Vale, Wappinger
- 2 Clinton, Dover, Hyde Park, La Grange, Pleasant Valley, Poughkeepsie, Washington
- 3 Amenia, Milan, Northeast, Pine Plains, Red Hook, Rhinebeck, Stanford

PROPOSED ENLARGED CITY SCHOOL DISTRICT

BEACON, CITY OF

BEACON, CITY OF

Address: Beacon County: Dutchess

School Referred to: Date of Meeting: Date of Designation: Began Operating:

Vote:

Designation:

The Reorganization Plan provides for an enlarged city school district to embrace the following school districts:

Dist	-i at	Town	County	Date Effective
~		2040	Country	Ellective
Bea	con,	City of	Dutchess	
UF	3	Fishkill (Glenham Dutch		
		Junction)	Dutchess	
\mathbf{C}	4	Fishkill (Red School)	Dutchess	
		Wappinger	Dutchess.	
C	4	Wappinger (Chelsea		
		Brockway)	Dutchess	
		Fishkill	Dutchess	

INDEPENDENT CENTRAL SCHOOL DISTRICT

HYDE PARK, VILLAGE OF

HYDE PARK SCHOOL DISTRICT No. 1

Independent Village Superintendency County: Dutchess School Referred to: FRANKLIN DELANO ROOSEVELT CENTRAL

SCHOOL

Date of Meeting: September 16, 1938 Date of Designation: October 11, 1938 Began Operating: School Year 1939-40

Vote: 755 For-447 Against-1 Blank or Void

Designation: Central School District No. 1 of the Towns of Hyde Park, Poughkeepsie, Clinton, Pleasant Valley, Dutchess County

CIDEL.				Date
Distr	ict	Town	County	Effective
UF	1	Hyde Park	Dutchess	10-11 - 38
Č	4,	Hyde Park	Dutchess	10-11-38
-		Clinton	Dutchess	
		Pleasant Valley	Dutchess	
C	3	Clinton	Dutchess	10-11-38
		Hyde Park	Dutchess	
C	4,	Clinton	Dutchess	10-11-38
		Pleasant Valley	Dutchess	
C	8	Pleasant Valley	Dutchess	10-11-38
		Hyde Park	Dutchess	
		Clinton	Dutchess	
C	9	Pleasant Valley	Dutchess	10-11-38
		Clinton	Dutchess	
C	6	Poughkeepsie	Dutchess	10-11 <i>-</i> 38
C	3	Poughkeepsie	Dutchess .	10-11 - 38
		Hyde Park	Dutchess	
Scho	ool di	stricts have been annexed as follows:		
C	5	Hyde Park	Dutchess	7-22-41
		Pleasant Valley	Dutchess	
C	7	Clinton	Dutchess	7-28-50
\mathbf{C}	10	Pleasant Valley	Dutchess	9-20-50
		Clinton	Dutchess	
C	5	Clinton	Dutchess	7 - 30-5 1
C	5	Clinton	Dutchess	7 - 30-5 1

NORTHEAST SCHOOL DISTRICT No. 1

Supervisory District No. 3

Address: Amenia

County: Dutchess

School Referred to: WEBUTUCK CENTRAL SCHOOL

Date of Meeting: December 16, 1953
Date of Designation: November 24, 1953
Began Operating: School Year 1954-55

Vote: 866 For-98 Against-13 Blank or Void

Designation: Central School District No. 1 of the Towns of Northeast, Amenia, Stanford, Washington, Dutchess County; An-

cram, Columbia County

				Date
District		Town	County	Effective
\mathbf{UF}	б	Northeast	Dutchess	12-16 - 53
		Ancram	Columbia	
UF	9	Amenia	Dutchess	12-16-53
C	3	Northeast	Dutchess	12-16-53
C	4,	Northeast	Dutchess	12-16-53
C	12	Northeast	Dutchess	12-16-53
C C C C	14	Northeast	Dutchess	12-16-53
C	10	Northeast	Dutchess	12-16-53
		Amenia	Dutchess	
C	11	Northeast	Dutchess	12-16 - 53
_		Amenia	Dutchess	
occccc	1	Amenia	Dutchess	12-16-53
Č	4	Amenia	Dutchess	12-16-53
Č	5	Amenia	Dutchess	12-16-53
Č	6	Amenia	Dutchess	12-16-53
Č	7	Amenia	Dutchess	12-16-53
Č	8 3	Amenia	Dutchess	12-16-53
C	3	Amenia	Dutchess	12-16-53
_		Washington	Dutchess	
C	10	Amenia	Dutchess	12-16-53
_	_	Northeast	Dutchess	
C	9	Ancram	Columbia	12-16-53
_		Northeast	Dutchess	
Ç	13	Stanford	Dutchess	12-16-53
C	6	Stanford	Dutchess	12-16-5 3
		Amenia	Dutchess	
		Washington	$\operatorname{Dutchess}$	

PAWLING SCHOOL DISTRICT No. 1 Address: Pawling Supervisory District No. 1 County: Dutchess

School Referred to: PAWLING CENTRAL SCHOOL

Date of Meeting: June 27, 1950
Date of Designation: June 5, 1950
Began Operating: School Year 1950-51

Vote: 438 For-64 Against-0 Blank or Void

Designation: Central School District No. 1 of the Towns of Pawling,

Dover, East Fishkill, Beekman, Dutchess County; Patter-

son, Putnam County

The original Central School District embraced the following school districts:

				Date
Dist	trict	Town	County	$\it Effective$
UF	5	Pawling	Dutchess	6-27-50
C	1	Pawling	Dutchess	6-27-50
С	3	Pawling	Dutchess	6-27 - 50
С	6	Pawling	Dutchess	6-27-50
Ċ	8	Pawling	Dutchess	6.27-50
CCC	9	Pawling	Dutchess	6-27 - 50
С	2	Pawling	Dutchess	6-27-50
		Beekman	Dutchess	
		East Fishkill	Dutchess	
С	4	Pawling	Dutchess	6-27-50
		Patterson	Putnam	
С	7	Pawling	Dutchess	6-27 - 50
		East Fishkill	Dutchess	
		Patterson	Putnam	
С	10	Dover	Dutchess	6-27-50
		Beekman	Dutchess	
		Pawling	Dutchess	

The Reorganization Plan provides for the addition of the following school district:

$\mathbf{U}\mathbf{F}$	2	Dover (Dover Plains)	Dutchess
		Amenia	Dutchess
		Washington	Dutchess
		Uniondale	Dutchess

The same of the sa

PINE PLAINS SCHOOL DISTRICT No. 1 Address: Pine Plains

Supervisory District No. 3 County: Dutchess

School Referred to: PINE PLAINS CENTRAL SCHOOL

Date of Meeting: June 26, 1931 Date of Designation: July 16, 1931 Began Operating: School Year 1931-32

Vote: 362 For-50 Against-0 Blank or Void

Designation: Central School District No. 1 of the Towns of Pine Plains, Milan, Stanford, Northeast, Dutchess County; Gallatin,

Ancram, Livingston, Clermont, Columbia County

				Date
Dist	rict	Town	County	Effective
UF	1	Pine Plains	Dutchess	7-16-31
UF	4,	Pine Plains	Dutchess	7-16-31
C	2	Pine Plains	Dutchess	7-16-31
		Milan	Dutchess	
C	3	Pine Plains	Dutchess	7-16-31
		Stanford	Dutchess	
C	5	Pine Plains	Dutchess	7-16-31
		Gallatin	Columbia	
		Ancram	Columbia	
C	б	Pine Plains	Dutchess	7-16-31
		Gallatin	Columbia	
C	2	Milan	Dutchess	7-16-31
C	1	Milan	Dutchess	7-16-31
		Pine Plains	Dutchess	
C	3	Milan	Dutchess	7-16-31
		Gallatin	Columbia	
_		Clermont	Columbia	
C	5	Milan	Dutchess	7-16-31
~		Stanford	Dutchess	· =
C	10	Milan	Dutchess	7-16-31
		Stanford	Dutchess	* are-
~		Pine Plains	Dutchess	
С	13	Northeast	Dutchess	7-16-31
~		Pine Plains	Dutchess	
CCCC	5	Ancram	Columbia	7-16-31
Č	6	Ancram	Columbia	7-16-31
Č	7	Ancram	Columbia	7-16-31
C	8	Ancram	Columbia	7-16-31
0		Pine Plains	Dutchess	g 1 (0)
C	2 3	Gallatin	Columbia	7-16-31
C	3	Gallatin	Columbia	7-16-31

Dist C	eric t 10	Town Livingston Clermont Gallatin	County Columbia Columbia Columbia	Date Effective 7-16-31
Sch	ool di	stricts have been annexed as follows:		
C C	12 1	Stanford Stanford Northeast	Dutchess Dutchess Dutchess	10-17-49 12-1-52
С	5	Northeast Pine Plains	Dutchess Dutchess	12-1-52
С	3	Ancram Stanford	Columbia Dutchess	8-28-53
00000	4	Stanford	Dutchess	8-28-53
C	11	Stanford	Dutchess	6-18-54
C	7	Stanford	Dutchess	6-30-57
С	9	Stanford Washington	Dutchess Dutchess	6-30-57
UF	2	Stanford	Dutchess	6-30-57
Noт	e: Stu	dy should be made looking forward to the	division of	
С	9	Clinton (Prospect Hill) Stanford	Dutchess Dutchess	
	to go t		Dontol	
CS CS CS	1 1	Pine Plains (Pine Plains) Washington (Millbrook) Rhinebeck (Rhinebeck)	Dutchess Dutchess Dutchess	

PROPOSED ENLARGED CITY SCHOOL DISTRICT

POUGHKEEPSIE, CITY OF

POUGHKEEPSIE, CITY OF

Address: Poughkeepsie

County: Dutchess

School Referred to:

Date of Meeting:

Date of Designation:

Began Operating:

Vote:

Designation:

The Reorganization Plan provides for an enlarged city school district to embrace the following school districts:

District Town County Effective

Poughkeepsie, City of Dutchess UF 2 Poughkeepsie (Spackenkill) Dutchess

INDEPENDENT CENTRAL SCHOOL DISTRICT

ARLINGTON, VILLAGE OF

POUGHKEEPSIE SCHOOL DISTRICT No. 1 Address: Arlington Independent Village Superintendency County: Dutchess

School Referred to: ARLINGTON CENTRAL SCHOOL

Date of Meeting: June 18, 1951
Date of Designation: May 15, 1951
Began Operating: School Year 1951-52

Vote: 878 For-77 Against-0 Blank or Void

Designation: Central School District No. 1 of the Towns of Poughkeepsie, LaGrange, Pleasant Valley, Beekman, Union Vale, Hyde Park, Washington, East Fishkill, Wappinger, Pawl-

ing, Dover, Dutchess County

				Date
Distr	ict	Town	County	Effective
IUF	7	Poughkeepsie (Arlington Village)	Dutchess	6-18-51
		Pleasant Valley	Dutchess	
		Hyde Park	Dutchess	
		LaGrange	Dutchess	
		Washington	Dutchess	
C	1	LaGrange	Dutchess	6-18-51
Č		LaGrange	Dutchess	6-18-51
	2 3 5	LaGrange	Dutchess	6-18-51
C C C C	5	LaGrange	Dutchess	6-18-51
C	9	LaGrange	Dutchess	6-18-51
C	11	LaGrange	Dutchess	6-18-51
C	6	LaGrange	Dutchess	6-18-51
		Beekman	Dutchess	
		East Fishkill	Dutchess	
C	7	LaGrange	Dutchess	6-18-51
		Union Vale	Dutchess	
C	10	LaGrange	Dutchess	6-18-51
		Union Vale	Dutchess	
C	8	LaGrange	Dutchess	6-18-51
		East Fishkill	Dutchess	
		Wappinger	Dutchess	
C	12	LaGrange	Dutchess	6-18-51
		Poughkeepsie	Dutchess	
C	2	Pleasant Valley	Dutchess	6-18-51
C	1	Pleasant Valley	Dutchess	6-18-51
		LaGrange	Dutchess	
C	1	Beekman	Dutchess	6-18-51
C	4	Beekman	Dutchess	6-18-51

Dist	rict	Town	County	$egin{array}{c} Date \ Effective \end{array}$
C	5	Beekman	Dutchess	6-18-51
C	2	Beekman	Dutchess	6-18-51
		East Fishkill	Dutchess	
C	3	Beekman	Dutchess	6-18-51
		Pawling	Dutchess	
C	4	Union Vale	Dutchess	6-18-51
C	5	Union Vale	Dutchess	6 - 18-51
		Beekman	Dutchess	
		Dover	Dutchess	
Scho	ool dis	strict has been annexed as follows:		
C	6	Union Vale Beekman	Dutchess Dutchess	8-30-52

RED HOOK SCHOOL DISTRICT No. 1 Address: Red Hook

Supervisory District No. 3 County: Dutchess

School Referred to: RED HOOK CENTRAL SCHOOL

Date of Meeting: October 26, 1937

Date of Designation: November 1, 1937 Began Operating: School Year 1938-39

Vote: 748 For-117 Against-1 Blank or Void

Designation: Central School District No. 1 of the Towns of Red Hook,

Milan, Rhinebeck, Dutchess County; Clermont, Columbia

County

The original Central School District embraced the following school districts:

				Date
Dist	rict	Town	County	Effective
UF	4	Red Hook	Dutchess	11-1-37
C	1	Red Hook	Dutchess	11-1-37
С	5	Red Hook	Dutchess	11-1-37
С	6	Red Hook	Dutchess	11-1-37
С	8	Red Hook	Dutchess	11-1-37
C	9	Red Hook	Dutchess	11-1-37
C	4	Milan	Dutchess	11-1-37
C	8	Milan	Dutchess	11-1-37
C	9	Milan	Dutchess	11-1-37
		Red Hook	Dutchess	
C	7	Milan	Dutchess	11-1-37
		Red Hook	Dutchess	
		Rhinebeck	Dutchess	
C	2	Clermont	Columbia	11-1-37
		Red Hook	Dutchess	

School districts have been annexed as follows:

C	1	Clermont	Columbia	8-31-54
C	8	Livingston	Columbia	8-31-54

The Reorganization Plan provides for the addition of the following school districts:

UF	3	Red Hook (Tivoli)	Dutchess
C	7	Red Hook (Red Hook 7)	Dutchess

RHINEBECK SCHOOL DISTRICT No. 1 Address: Rhinebeck

Supervisory District No. 3 County: Dutchess

School Referred to: RHINEBECK CENTRAL SCHOOL

Date of Meeting: June 27, 1941

Date of Designation: September 15, 1941 Began Operating: School Year 1941-42

Vote: 764 For-231 Against-2 Blank or Void

Designation: Central School District No. 1 of the Towns of Rhinebeck,

Hyde Park, Clinton, Red Hook, Milan, Stanford, Dutchess

County

The original Central School District embraced the following school districts:

ъ.			2	Date
	trict	Town	County	${\it Effective}$
\mathbf{UF}	5	Rhinebeck	Dutchess	9-15-41
С	1	Rhinebeck	Dutchess	9-15-41
CCCC	2	Rhinebeck	Dutchess	9-15-41
C	7	Rhinebeck	Dutchess	9-15-41
C	11	Rhinebeck	Dutchess	9-15-41
C	12	Rhinebeck	Dutchess	9-15-41
C	3	Rhinebeck	Dutchess	9-15-41
		Red Hook	Dutchess	
C	6	Rhinebeck	Dutchess	9-15-41
		Red Hook	Dutchess	
C	4	Rhinebeck	Dutchess	9-15-41
		Hyde Park	Dutchess	
C	10	Rhinebeck	Dutchess	9-15-41
		Clinton	Dutchess	
С	8	Rhinebeck	Dutchess	9-15-41
		Clinton	Dutchess	
		Hyde Park	Dutchess	
C	9	Rhinebeck	Dutchess	9-15-41
		Milan	Dutchess	
C	2	Clinton	Dutchess	9-15-41
С	6	Clinton	Dutchess	9-15-41
C	1	Clinton	Dutchess	9-15-41
		Stanford	Dutchess	
C	6	Milan	Dutchess	9-15-41

The Reorganization Plan provides for the addition of the following school district:

UF	2	 Hyde Park (Staatsburg) 	Dutchess
		Rhinebeck	Dutchess
		Clinton	Dutchess

Note:	Stud	y should be made looking forward to	the division of
С	9	Clinton (Prospect Hill) Stanford	Dutchess Dutchess
part to	go to-	-	
CS	Ĭ	Rhinebeck (Rhinebeck)	Dutchess
CS	1	Washington (Millbrook)	Dutchess
ČŠ	ï	Pine Plains (Pine Plains)	Dutchess

INDEPENDENT CENTRAL SCHOOL DISTRICT

WAPPINGERS FALLS, VILLAGE OF

WAPPINGER SCHOOL DISTRICT No. 1 Address: Wappingers Falls

Independent Village Superintendency County: Dutchess

School Referred to: WAPPINGERS FALLS CENTRAL SCHOOL

Date of Meeting: September 19, 1938

Date of Designation: September 20, 1938

Began Operating: School Year 1939-40

Vote: 1,259 For-819 Against-24 Blank or Void

Designation: Central School District No. 1 of the Towns of Wappinger, Poughkeepsie, Fishkill, East Fishkill, LaGrange, Dutchess

County; Kent, Phillipstown, Putnam County

UF 4 Poughkeepsie Wappinger Dutchess 9-20-38 UF 6 Fishkill Dutchess 9-20-38 C 1 Wappinger Dutchess 9-20-38 C 3 Wappinger Dutchess 9-20-38 C 5 Wappinger Dutchess 9-20-38 C 6 Wappinger Dutchess 9-20-38 C 7 Wappinger Dutchess 9-20-38 Fishkill Dutchess East Fishkill Dutchess C 1 Poughkeepsie Dutchess 9-20-38 C 5 Poughkeepsie Dutchess 9-20-38					Date
UF 4 Poughkeepsie Wappinger Dutchess 9-20-38 UF 6 Fishkill Dutchess 9-20-38 C 1 Wappinger Dutchess 9-20-38 C 3 Wappinger Dutchess 9-20-38 C 5 Wappinger Dutchess 9-20-38 C 6 Wappinger Dutchess 9-20-38 C 7 Wappinger Dutchess 9-20-38 Fishkill Dutchess East Fishkill Dutchess C 1 Poughkeepsie Dutchess 9-20-38 C 5 Poughkeepsie Dutchess 9-20-38	Dist	rict	Town	County	Effective
Wappinger Dutchess UF 6 Fishkill Dutchess 9-20-38 C 1 Wappinger Dutchess 9-20-38 C 3 Wappinger Dutchess 9-20-38 C 5 Wappinger Dutchess 9-20-38 C 6 Wappinger Dutchess 9-20-38 C 7 Wappinger Dutchess 9-20-38 Fishkill Dutchess East Fishkill Dutchess C 1 Poughkeepsie Dutchess 9-20-38 C 5 Poughkeepsie Dutchess 9-20-38	UF	2	Wappinger	Dutchess	9-20-38
Wappinger Dutchess UF 6 Fishkill Dutchess 9-20-38 C 1 Wappinger Dutchess 9-20-38 C 3 Wappinger Dutchess 9-20-38 C 5 Wappinger Dutchess 9-20-38 C 6 Wappinger Dutchess 9-20-38 C 7 Wappinger Dutchess 9-20-38 Fishkill Dutchess East Fishkill Dutchess C 1 Poughkeepsie Dutchess 9-20-38 C 5 Poughkeepsie Dutchess 9-20-38	UF	4	Poughkeepsie	Dutchess	9-20-38
C 1 Wappinger Dutchess 9-20-38 C 3 Wappinger Dutchess 9-20-38 C 5 Wappinger Dutchess 9-20-38 C 7 Wappinger Dutchess 9-20-38 Fishkill Dutchess East Fishkill Dutchess C 1 Poughkeepsie Dutchess 9-20-38 C 5 Poughkeepsie Dutchess 9-20-38			Wappinger	Dutchess	
C 3 Wappinger Dutchess 9-20-38 C 5 Wappinger Dutchess 9-20-38 C 6 Wappinger Dutchess 9-20-38 C 7 Wappinger Dutchess 9-20-38 Fishkill Dutchess East Fishkill Dutchess C 1 Poughkeepsie Dutchess 9-20-38 C 5 Poughkeepsie Dutchess 9-20-38	UF	6	Fishkill	Dutchess	9-20-38
C 5 Wappinger Dutchess 9-20-38 C 6 Wappinger Dutchess 9-20-38 C 7 Wappinger Dutchess 9-20-38 Fishkill Dutchess East Fishkill Dutchess C 1 Poughkeepsie Dutchess 9-20-38 C 5 Poughkeepsie Dutchess 9-20-38			Wappinger	Dutchess	9-20-38
C 6 Wappinger Dutchess 9-20-38 C 7 Wappinger Dutchess 9-20-38 Fishkill Dutchess East Fishkill Dutchess C 1 Poughkeepsie Dutchess C 5 Poughkeepsie Dutchess 9-20-38	C		Wappinger	Dutchess	9-20-38
C 7 Wappinger Dutchess 9-20-38 Fishkill Dutchess East Fishkill Dutchess C 1 Poughkeepsie Dutchess 9-20-38 C 5 Poughkeepsie Dutchess 9-20-38			Wappinger	Dutchess	9-20-38
Fishkill Dutchess East Fishkill Dutchess C 1 Poughkeepsie Dutchess 9-20-38 C 5 Poughkeepsie Dutchess 9-20-38	C		Wappinger	Dutchess	9-20-38
East Fishkill Dutchess C 1 Poughkeepsie Dutchess 9-20-38 C 5 Poughkeepsie Dutchess 9-20-38	C	7	Wappinger	Dutchess	9-20-38
C 1 Poughkeepsie Dutchess 9-20-38 C 5 Poughkeepsie Dutchess 9-20-38				Dutchess	
C 5 Poughkeepsie Dutchess 9-20-38				Dutchess	
U 1			Poughkeepsie	Dutchess	9-20-38
C 0 D			Poughkeepsie	Dutchess	9-20-38
	C	9	Poughkeepsie	Dutchess	9-20 - 38
La Grange Dutchess					•
Wappinger Dutchess				Dutchess	
C 4 East Fishkill Dutchess 9-20-38	C	4,		Dutchess	9-20-38
Fishkill Dutchess					
C 10 East Fishkill Dutchess 9-20-38	C	10		Dutchess	9-20-38
Fishkill Dutchess					
C 7 East Fishkill Dutchess 9-20-38	·C	7			9-20-38
Wappinger Dutchess					
C 11 East Fishkill Dutchess 9-20-38	С	11			9-20-38
Kent Putnam					
Phillipstown Putnam			Phillipstown	Putnam	

School districts have been annexed as follows:

Dis	trict	Town	County	Date Effective
C	5	East Fishkill	Dutchess	7-21-56
Ċ	6	East Fishkill	Dutchess	7-21-56
C	9	East Fishkill	Dutchess	7-21-56
C	13	East Fishkill	Dutchess	7-21-56

The Reorganization Plan provides for the addition of the following school district:

C 12 East Fishkill (Shenandoah) Dutchess

WASHINGTON DISTRICT No. 1

Supervisory District No. 2

Address: Millbrook
County: Dutchess

School Referred to: MILLBROOK CENTRAL SCHOOL

Date of Meeting: June 7, 1955
Date of Designation: May 16, 1955

Began Operating: School Year 1955-56

Vote: 935 For-497 Against-19 Blank or Void

Designation: Central School District No. 1 of the Towns of Washington, Union Vale, Clinton, LaGrange, Stanford, Pleasant Valley.

Dutchess County

The original Central School District embraced the following school districts:

מי		m	~	Date
Dist		Town	County	Effective
UF	4,	Washington	Dutchess	6-7-55
C	2	Washington	Dutchess	6-7-55
C	7	Washington	Dutchess	6-7-55
C C	8	Washington	Dutchess	6-7-55
C	9	Washington	Dutchess	6-7-55
C	11	Washington	Dutchess	6-7-55
C	1	Washington	Dutchess	6-7-55
		Stanford	Dutchess	
C	3	Washington	Dutchess	6-7-55
		Stanford	Dutchess	
C	5	Washington	Dutchess	6-7-55
		Clinton	Dutchess	
		Pleasant Valley	Dutchess	
C	6	Washington	Dutchess	6-7-55
		Pleasant Valley	Dutchess	
C	1	Union Vale	Dutchess	6-7-55
C	3	Union Vale	Dutchess	6-7-55
C	2	Union Vale	Dutchess	6-7-55
		Washington	Dutchess	
C	8	Clinton	Dutchess	6-7-55
		Stanford	Dutchess	0.00
		Washington	Dutchess	
C	4	LaGrange	Dutchess	6-7-55
		Union Vale	Dutchess	3.00

Note: Study should be made looking forward to the division of

	anford	Dutchess
part to go to-	_	
CS 1 W	ashington (Millbrook)	Dutchess
CS 1 Pi	ne Plains (Pine Plains)	Dutchess
CS 1 R	ninebeck (Rhinebeck)	Dutchess

SCHOOL DISTRICTS

\mathbf{OF}

ERIE COUNTY

All boundary lines and school district numbers refer to existing conditions as of July 1, 1957.

Supervisor	γ
District	Towns
1	Amherst, Clarence, Grand Island, Newstead, Tonawanda
2	Alden, Cheektowaga, Hamburg, Lancaster, West Seneca
3	Aurora, Boston, Colden, Elma, Holland, Marilla, Orchard Park, Sardinia, Wales
4	Brant, Collins, Concord, Eden, Evans, North Collins

Address: Alden

County: Erie

ALDEN SCHOOL DISTRICT No. 1

Supervisory District No. 2

School Referred to: ALDEN CENTRAL SCHOOL

Date of Meeting: June 28, 1949

Date of Designation: November 12, 1947 Began Operating: School Year 1949-50

Vote: 660 For-604 Against-6 Blank or Void

Designation: Central School District No. 1 of the Towns of Alden, Marilla, Lancaster, Newstead, Erie County; Darien, Genesee County; Bennington, Wyoming County

aist	ricis:			D-4-
District		Town	County	$egin{array}{c} Date \ Effective \end{array}$
UF	10	Alden	Erie	
				6-28-49
Č	1	Alden	Erie	6-28-49
CCCCCC	3 5	Alden	Erie	6-28-49
Č	5	Alden	Erie	6-28-49
Č	6	Alden	Erie	6-28-49
C	11	Alden	Erie	6-28-49
C	2	Alden	Erie	6-28-49
		Darien	Genesee	
C	8	Alden	Erie	6-28-49
		Darien	Genesee	
C	7	Alden	Erie	6-28-49
		Marilla	Erie	
C	12	Alden	\mathbf{Erie}	6-28-49
		Newstead	Erie	
C	13	Alden	Erie	6-28-49
		Newstead	Erie	
C	3	Lancaster	Erie	6-28-49
		Alden	Erie	
C	11	Lancaster	Erie	6-28-49
		Alden	Erie	
C	2	Marilla	Erie	6-28-49
C	8	Marilla	Erie	6-28-49
_		Alden	Erie	
C	9	Marilla	Erie	6-28-49
_		Alden	Erie	0 -0 -1
C	1	Darien	Genesee	6-28-49
č	$\frac{1}{4}$	Bennington	Wyoming	6-28-49
J	-	Darien Daries	Genesee	0 20 20
		Alden	Erie	
		AIUGH	~IIIC	

AMHERST SCHOOL DISTRICT No. 1

Address: Snyder

Supervisory District No. 1

County: Erie

School Referred to: AMHERST CENTRAL HIGH SCHOOL

The School District embraces the following component districts:

Dis	trict	Town	County	Date Effective
C	13	Amherst (Eggertsville)	Erie	5-24-29
Ċ	18	Amherst (Snyder)	Erie	5-24-29

AMHERST CENTRAL SCHOOL DISTRICT No. 7 Address: Snyder

Supervisory District No. 1

County: Erie

School Referred to: SWEET HOME CENTRAL SCHOOL

Date of Meeting: June 30, 1950
Date of Designation: June 7, 1950

Began Operating: School Year 1950-51

Vote: 265 For-31 Against-0 Blank or Void

Designation: Central School District No. 7 of the Towns of Amherst,

Tonawanda, Erie County

Dis	trict	Town	County	Date Effective
C	7	Amherst	Erie	6-30-50
C	14	Amherst	Erie	6-30-50
C	15	Amherst	Erie	6-30-50
C	16	Amherst	Erie	6-30-50
		Tonawanda	Erie	

AMHERST SCHOOL DISTRICT No. 3

Address: Williamsville

Supervisory District No. 1

County: Erie

School Referred to: WILLIAMSVILLE CENTRAL SCHOOL

Date of Meeting: May 26, 1948
Date of Designation: April 20, 1948
Began Operating: School Year 1948-49

Vote: 1,262 For-707 Against-1 Blank or Void

Designation: Central School District No. 3 of the Towns of Amherst,

Cheektowaga, Clarence, Erie County

				Date
Dist	rict	Town	County	${\it Effective}$
UF	3	Amherst	Erie	5-26-48
~-	_	Cheektowaga	Erie	
С	4	Amherst	Erie	5-26-48
Č	5	Amherst	Erie	5-26-48
Ċ	9	Amherst	Erie	5-26-48
C	10	Amherst	Erie	5-26-48
C	11	Amherst	Erie	5-26-48
C	17	Amherst	Erie	5-26 -4 8
C	8	Amherst	Erie	5-26 -4 8
		Cheektowaga	Erie	
C	6	Amherst	Erie	5-26 <i>-</i> 48
		Clarence	Erie	
C	12	Amherst	Erie	5-26-48
		Clarence	Erie	
C	19	Amherst	Erie	5-26 -4 8
		Clarence	Erie	

INDEPENDENT UNION FREE SCHOOL DISTRICT

EAST AURORA, VILLAGE OF

AURORA SCHOOL DISTRICT No. 1 Independent Village Superintendency

Address: East Aurora
County: Erie

The school district is composed of the following school districts:

				Date
				Consoli-
Distr	ict	Town	County	dated
IUF	1	Aurora (East Aurora Village)	Erie	9-28-48
C	9	Aurora	Erie	9-28-48
\mathbf{C} .	10	Aurora	Erie	8-12-52
C .	11	Aurora	Erie	8-12-52
С	4	Aurora	Erie	8-5-53
C	2	Aurora	Erie	8-5-53
		Colden	Erie	
C	5	Aurora	Erie	8-7-54
C	7	Aurora	Erie	8-26-54

The Reorganization Plan provides for a central school district to embrace the following school districts:

IUF	1	Aurora (East Aurora Village)	Erie
CS	1	Elma (Iroquois)	Erie

Note: Due to alteration of boundary on 5-2-56, part of the Town of Aurora was transferred from Concord School District No. 1 to Village of East Aurora.

CITY SCHOOL DISTRICT

BUFFALO, CITY OF

CHEEKTOWAGA SCHOOL DISTRICT No. 1

Address: Buffalo

Supervisory District No. 2

County: Erie

School Referred to: CHEEKTOWAGA CENTRAL SCHOOL

Date of Meeting: June 14, 1956
Date of Designation: May 21, 1956
Began Operating: School Year 1956-57

Vote: 691 For-87 Against-10 Blank or Void

Designation: Central School District No. 1 of the Town of Cheektowaga,

Erie County

District	Town	County	Date Effective
UF 4	Cheektowaga	Erie	6-14-56
UF 10	Cheektowaga	Erie	6-14-56
UF 11	Cheektowaga	Erie	6-14-56
C 1	Cheektowaga	Erie	6-14-56
C 5	Cheektowaga	Erie	6-14-56

PROPOSED CENTRAL SCHOOL DISTRICT

CHEEKTOWAGA SCHOOL DISTRICT No.

Address:

Supervisory District No.

County: Erie

School Referred to:

Date of Meeting:

Date of Designation:

Began Operating:

Vote:

Designation:

UF 3

The Reorganization Plan provides for a central school district to embrace the following school districts:

Date District TownCounty Effective . UF $\mathbf{2}^{\cdot}$ Cheektowaga (Maryvale) Erie Cheektowaga (Cleveland Hill)

Erie

240

INDEPENDENT UNION FREE SCHOOL DISTRICT

CHEEKTOWAGA SCHOOL DISTRICT No. 7 Independent Village Superintendency

Address: Depew County: Erie

DEPEW, VILLAGE OF

INDEPENDENT UNION FREE SCHOOL DISTRICT

CHEEKTOWAGA SCHOOL DISTRICT No. 9
Independent Village Superintendency

Address: Sloan County: Erie

SLOAN, VILLAGE OF

CLARENCE SCHOOL DISTRICT No. 1

Address: Clarence

Supervisory District No. 1

County: Erie

School Referred to: CLARENCE CENTRAL SCHOOL

Date of Meeting: June 27, 1946
Date of Designation: June 10, 1946
Began Operating: School Year 1946-47

Vote: 540 For-253 Against-4 Blank or Void

Designation: Central School District No. 1 of the Towns of Clarence,

Lancaster, Newstead, Amherst, Erie County

Dis	trict	Town	County	$egin{array}{c} Date \ Effective \end{array}$
UF	1	Clarence	Erie	6-27-46
		Lancaster	Erie	
		Newstead	Erie	
UF	2	Clarence	Erie	6-27-46
		 Amherst 	Erie	_
C	3	Clarence	Erie	6-27-46
C	4	Clarence	Erie	6-27-46
C	6	Clarence	Erie	6-27-46
C	8	Clarence	Erie	6-27-46
C	9	Clarence	Erie	6-27-46
C	10	Clarence	Erie	6-27-46
C	11	Clarence	Erie	6-27-46
C	12	Clarence	Erie	6-27-46
C	13	Clarence	Erie	6-27-46
C	14	Clarence	Erie	6-27-46

CONCORD SCHOOL DISTRICT No. 1

Supervisory District No. 4

Address: Springville County: Erie

School Referred to: GRIFFITH INSTITUTE

Date of Meeting: June 26, 1941
Date of Designation: July 19, 1941
Began Operating: School Year 1941-42

Vote: 447 For-357 Against-0 Blank or Void

Redesignation: Central School District No. 1 of the Towns of Concord, (6-29-51) Sardinia, Collins, Colden, Boston, Erie County; Ashford,

Yorkshire, East Otto, Cattaraugus County

The original Central School District embraced the following school districts:

				Date
Dist	rict	Town	County	Effective
UF	1	Concord	Erie	7-19-41
		Sardinia	Erie	
		Ashford	Cattaraugu s	
C	2	Concord	Erie	7-19-41
C	2 3	Concord	Erie	7-19-41
C	4	Concord	Erie	7-19-41
0000000000	5	Concord	Erie	7-19-41
C	6	Concord	Erie	7-19-41
C	7	Concord	Erie	7-19-41
C	8	$\operatorname{Concord}$	Erie	7-19-41
C	9	Concord	Erie	7-19-41
C	11	Concord	Erie	7-19-41
C	14	Concord	Erie	7-19-41
C	10	$\operatorname{Concord}$	Erie	7-19-41
		Collins	Erie	
C	12	$\operatorname{Concord}$	Erie	7-19-41
		Collins	Erie	
C	3	Sardinia	Erie	7-19-41
C	10	Sardinia	Erie	7-19-41
CCCCC	1	Ashford	Cattaraugus	7-19-41
C	2	Ashford	Cattaraugus	7-19-4 1
C	13	$\mathbf{A}\mathbf{shford}$	Cattaraugus	7-19-41
		$\operatorname{Concord}$	Erie	
		East Otto	Cattaraugus	
C	8	Yorkshire	Cattaraugus	7-19-41
		Sardinia	Erie	
		Ashford	Cattaraugus	

School districts have been annexed as follows:

C	5 .	Colden	Erie	7-15-4 6
		Concord	Erie	

				Date
Dist	rict	Town	County	Effective
C	8	Colden	Erie	7-31-46
C	7	Sardinia	Erie	8-15-47
C	3	Colden	Erie	8-18-50
		Concord	Erie	
C	1	Boston	Erie	7-30-51
		Concord	Erie	
C	10	Colden	Erie	8-31 -5 1
		Boston	Erie	
C	1	Colden	Erie	9-27 - 51
C	4	Colden	Erie	9-27-51
		Aurora	Erie	
C	1	Collins	Erie	7-1-52
C	13	$\operatorname{Concord}$	Erie	7-3-52
UF	6	Collins	Erie	7-9-52
C	2	Collins	Erie	7-9-52
C	6	Ashford	Cattaraugus	9-6-52
		Yorkshire	Cattaraugus	
C	13	Sardinia	Erie	8-25-53

The Reorganization Plan provides for the addition of the following school districts:

C	9	Sardinia	(Sardinia	9)	Erie
C	11	Sardinia	(Sardinia	11)	Erie

Note: Due to alteration of boundary on 5-2-56, part of the Town of Aurora was transferred from Concord School District No. 1 to the Village of East Aurora.

EDEN SCHOOL DISTRICT No. 1

Address: Eden

Supervisory District No. 4

County: Erie

n ...

School Referred to: EDEN CENTRAL SCHOOL

Date of Meeting: October 1, 1938
Date of Designation: October 3, 1938
Began Operating: School Year 1939-40

Vote: 773 For-722 Against-2 Blank or Void

Designation: Central School District No. 1 of the Towns of Eden,

Evans, Boston, North Collins, Erie County

The original Central School District embraced the following school districts:

			Date
rict	Town	County	Effective
4	Eden	Erie	10-3-38
1	Eden	Erie	10-3-38
2	Eden	Erie	10-3-38
3	Eden	Erie	10-3-38
8	Eden	Erie	10-3-38
9	Eden	Erie	10-3-38
5	Eden	Erie	10-3-38
	Evans	Erie	
6	Eden	Erie	10-3-38
	Boston	Erie	
7	Eden	Erie	10-3-38
	North Collins	Erie	
5	Evans	Erie	10-3-38
	Eden	Erie	
	4 1 2 3 8 9 5	4 Eden 1 Eden 2 Eden 3 Eden 8 Eden 9 Eden 5 Eden Evans 6 Eden Boston 7 Eden North Collins 5 Evans	4 Eden Erie 1 Eden Erie 2 Eden Erie 3 Eden Erie 8 Eden Erie 9 Eden Erie 5 Eden Erie 6 Eden Erie 7 Eden Erie North Collins Erie 5 Evans Erie

School districts have been annexed as follows:

C	5	Boston	Erie	9-30-46
C	6	Boston	Erie	8-28-47
C	11	Evans	Erie	5-10-50
C	14	Evans	Erie	5-10-50
C	15	Concord	Erie	5-10-50
		Boston	Erie	
		North Collins	Erie	

The Reorganization Plan provides for the following central school combination:

CS	1	Eden (Eden)	Erie
CS	1	North Collins (North Collin	s) Erie

Address: Elma

ELMA SCHOOL DISTRICT No. 1

Supervisory District No. 3 County: Erie

School Referred to: IROQUOIS CENTRAL SCHOOL

Date of Meeting: June 28, 1952 Date of Designation: June 9, 1952 Began Operating: School Year 1952-53

Vote: 766 For-724 Against-6 Blank or Void

Redesignation: Central School District No. 1 of the Towns of Elma, (3-16-53) Marilla, Wales, Lancaster, Aurora, Erie County; Ben-

nington, Wyoming County

districts:				Date	
District		Town	County	Effective	
C	2	Elma	Erie	6-28-52	
0000000	2 3 5 6	Elma	Erie	6-28-52	
C	5	Elma	Erie	6-28-52	
C	6	Elma	Erie	6-28-52	
C	9	Elma	Erie	6-28-52	
C	10	Elma	Erie	6-28-52	
C	1	Elma	Erie	6-28-52	
		Lancaster	Erie		
C	7	Elma	Erie	6-28-52	
		Lancaster	Erie		
C	4	Elma	Erie	6-28-52	
		Aurora	Erie		
C	8	Elma	Erie	6-28-52	
		West Seneca	Erie		
00000	1	Marilla	Erie	6-28-52	
C	3	Marilla	Erie	6-28-52	
C	4	Marilla	Erie	6-28-52	
Č	5	Marilla	Erie	6-28-52	
C	6	Marilla	Erie	6-28-52	
		Wales	Erie		
~	_	Bennington	\mathbf{W} yoming		
C	7	Marilla	Erie	6-28-52	
		Elma	Erie		
~	-	Wales	Erie		
Č	1	Wales	Erie	6-28-52	
Č	2	Wales	Erie	6-28-52	
CCCCC	3	Wales	Erie	6-28-52	
Č	4	Wales	Erie	6-28-52	
C	5	Wales	Erie	6-28-52	
~	~	Marilla	Erie		
C	. 7	Wales	Erie	6-28-52	
C	8	Wales	Erie	6-28-52	
		Aurora	Erie		

The Reorganization Plan provides for a central school district to embrace the following school districts:

Date
District Town County Effective
CS 1 Elma (Iroquois) Erie
IUF 1 Aurora (East Aurora Village) Erie

EVANS SCHOOL DISTRICT No. 1

Address: Angola

Supervisory District No. 4

County: Erie

School Referred to: LAKE SHORE CENTRAL SCHOOL

Date of Meeting: April 20, 1950 Date of Designation: March 22, 1950 Began Operating: School Year 1950-51

Vote: 426 For-135 Against-12 Blank or Void

Designation: Central School District No. 1 of the Towns of Evans,

Brant, Erie County

The original Central School District embraced the following school districts:

				Date
Dist	trict	Town	County	$\pmb{\mathit{Effective}}$
UF	1	Evans	Erie	4-20-50
UF	6	Evans	Erie	4-20-50
UF	13	Evans	Erie	4-20-50
C	2	Evans	Erie	4-20-50
C	8	Evans	Erie	4-20-50
C	12	Evans	Erie	4-20-50
С	7	Evans	Erie	4-20-50
		Brant	Erie	
C	9	Evans	Erie	4-20-50
		Brant	Erie	
C	15	Evans	Erie	4-20-50
		Brant	Erie	
C	1	Brant	Erie	4-20-50
C	2	Brant	Erie	4-20-50
C	4	Brant	Erie	4-20-50

School district has been anneed as follows:

TITE	2	Evans	Erie	0.21 51
Ur	o	Evans	Erie	8-31 - 51
		Eden	Erie	
		Euch	Erie	

The Reorganization Plan provides for the addition of the following school district:

	C	5	Brant	(Farnham)) Erie
--	---	---	-------	-----------	--------

GRAND ISLAND SCHOOL DISTRICT No. 1 Address: Grand Island

Supervisory District No. 1 County: Erie

School Referred to: GRAND ISLAND CENTRAL SCHOOL

Date of Meeting: June 29, 1948
Date of Designation: May 25, 1948
Began Operating: School Year 1948-49

Vote: 120 For-2 Against-0 Blank or Void

Designation: Central School District No. 1 of the Town of Grand Island,

Erie County

The original Central School District embraced the following school

district:

District Town County Effective C 1 Grand Island Erie 6-29-48

INDEPENDENT CENTRAL SCHOOL DISTRICT

HAMBURG, VILLAGE OF

HAMBURG SCHOOL DISTRICT No. 1

Address: Hamburg

Independent Village Superintendency

County: Erie

School Referred to: HAMBURG CENTRAL SCHOOL

Date of Meeting: June 19, 1951

Date of Designation: May 28, 1951 Began Operating: School Year 1951-52

Vote: 1,026 For-133 Against-0 Blank or Void

Designation: Central School District No. 1 of the Towns of Hamburg,

Boston, Eden, Orchard Park, Erie County

c t	Town	County	Date Effective
1	Hamburg (Hamburg Village)	Erie	6-19-51
2	Hamburg	Erie	6-19-51
	Eden	Erie	
3	Hamburg	Erie	6-19-51
6	Hamburg	Erie	6-19-51
	Orchard Park	Erie	
2	Boston	Erie	6-19-51
4	Boston	Erie	6-19-51
	Hamburg	Erie	
	Orchard Park	Erie	
	1 2 3 6	1 Hamburg (Hamburg Village) 2 Hamburg Eden 3 Hamburg 6 Hamburg Orchard Park 2 Boston 4 Boston	1 Hamburg (Hamburg Village) Erie 2 Hamburg Erie Eden Erie 3 Hamburg Erie 6 Hamburg Erie Orchard Park Erie 2 Boston Erie 4 Boston Erie Hamburg Erie

HAMBURG SCHOOL DISTRICT No. 4

Address: Hamburg

Supervisory District No. 2

County: Erie

School Referred to: FRONTIER CENTRAL SCHOOL

Date of Meeting: June 28, 1951 Date of Designation: June 6, 1951 Began Operating: June 1951-52

Vote: 1,301 For-685 Against-6 Blank or Void

Designation: Central School District No. 4 of the Towns of Hamburg,

Eden, Erie County

				Dute
Dis	trict	Town	County	Effective
UF	8	Hamburg	Erie	6-28-51
UF	13	Hamburg	Erie	6-28-51
C	4	Hamburg	Erie	6-28-51
C	5	Hamburg	Erie	6-28-51
С	7	Hamburg	Erie	6-28-51
C	9	Hamburg	Erie	6-28-51
С	10	Hamburg	Erie	6-28-51
С	12	Hamburg	Erie	6-28-51
		Eden	Erie	

HOLLAND SCHOOL DISTRICT No. 1

Address: Holland

Supervisory District No. 3

County: Erie

School Referred to: HOLLAND CENTRAL SCHOOL

Date of Meeting: June 12, 1931
Date of Designation: June 26, 1931
Began Operating: School Year 1931-32

Vote: 247 For-28 Against-0 Blank or Void

Designation: Central School District No. 1 of the Towns of Holland.

Colden, Wales, Erie County

The original Central School District embraced the following school districts:

Distr	ict	Town	County	Date Effective
UF	3	Holland	Erie	6-26-31
C	1	Holland	Erie	6-26-31
C	4	Holland	Erie	6-26-31
C	5	Holland	Erie	6-26-31
C	6	Holland	Erie	6-26-31
C	9	Holland	Erie	6-26-31
C	2	Colden	Erie	6-26-31
C	2	Holland	Erie	6-26-31
		Wales	Erie	
C	7	Holland	Erie	6-26-31
		Wales	Erie	
C	6	Colden	Erie	6-26-31
		Holland	Erie	

School districts have been annexed as follows:

Sch	ool di	stricts have been annexed as follows:		
C	7	Colden	Erie	9-18-35
C	9	Colden	Erie	9-18-35
C	8	Holland	Erie	6-30-39
		Sardinia	Erie	
C	12	Holland	Erie	6-30-39
C	10	Holland	Erie	9-25-43
C	15	Sardinia	Erie	2-28-47
		Colden		*~.
		Concord	Erie	
C	14	Sardinia	Erie	8-21-47
C	11	Sheldon	Wyoming	6-30-57
		Java	Wyoming	0 00 -
		Holland	Erie	
		Wales	Erie	

The Reorganization Plan provides for the addition of the following school districts:

Distr	ict	Town	County	Effective
Č	8	Aurora (South Wales)	Erie	
		Wales	Erie	
C	6	Wales (Goodleburgh)	Erie	

INDEPENDENT UNION FREE SCHOOL DISTRICT

KENMORE, DISTRICT OF

TONAWANDA SCHOOL DISTRICT No. 1 Address: Kenmore Independent Village Superintendency County: Erie

PROPOSED ENLARGED CITY SCHOOL DISTRICT

LACKAWANNA, CITY OF

LACKAWANNA, CITY OF

Address: Lackawanna

County: Erie

School Referred to:

Date of Meeting:

Date of Designation:

Began Operating:

Vote:

Designation:

The Reorganization Plan provides for an enlarged city school district, to embrace the following school districts:

District Town County Effective

Lackawanna, City of Erie
UF 5 West Seneca (West Seneca 5) Erie

INDEPENDENT CENTRAL SCHOOL DISTRICT

LANCASTER, VILLAGE OF

LANCASTER SCHOOL DISTRICT No. 1 Address: Lancaster

Independent Village Superintendency County: Erie

School Referred to: LANCASTER CENTRAL SCHOOL

Date of Meeting: April 1, 1954 Date of Designation: March 4, 1954 Began Operating: School Year 1954-55

Vote: 1,818 For-294 Against-21 Blank or Void

Designation: Central School District No. 1 of the Towns of Lancaster,

Cheektowaga, Elma, Erie County

Distr	ict	Town	County	Date Effective
IUF	8	Lancaster (Lancaster Village)	Erie	4-1-54
C	5	Lancaster	Erie	4 -1 -54
С	6	Lancaster	Erie	4 -1 - 5 4
C.	9	Lancaster	Erie	4 -1 -54
C	10	Lancaster	\mathbf{Erie}	4-1-54
C	7	Lancaster	Erie	4.1.54
		Elma	Erie	
C	4	Lancaster	Erie	4 -1-5 4
		Cheektowaga	Erie	

NEWSTEAD SCHOOL DISTRICT No. 1

Address: Akron

Supervisory District No. 1

County: Erie

School Referred to: AKRON CENTRAL SCHOOL

Date of Meeting: June 25, 1949 Date of Designation: May 19, 1949 Began Operating: School Year 1949-50

Vote: 537 For-190 Against-1 Blank or Void

Designation: Central School District No. 1 of the Towns of Newstead,

Clarence, Alden, Erie County; Royalton, Lockport, Niag-

ara County; Alabama, Pembroke, Genesee County

				()ate
Dis	trict	Town	County	${\it Effective}$
UF	3	Newstead	Erie	6-25-49
	2	Newstead	Erie	6-25-49
C	4	Newstead	Erie	6-25-49
C	5	Newstead	Erie	6-25-49
Č	6	Newstead	Erie	6-25-49
Č	9	Newstead	Erie	6-25-49
Č	12	Newstead	Erie	6-25-49
Č	14	Newstead	Erie	6-25-49
00000000	1	Newstead	Erie	6-25-49
_		Alabama	Genesee	
C	8	Newstead	Erie	6-25-49
	•	Alden	Erie	
C	10	Newstead	Erie	6-25-49
		Royalton	Niagara	
C	13	Newstead	Erie	6-25-49
		Pembroke	Genesee	
C	7	Royalton	Niagara	6-25-49
C	17	Royalton	Niagara	6-25-49
C C C	11	Royalton	Niagara	6-25-49
		Newstead	Erie	
C	19	Royalton	Niagara	6-25-49
		Lockport	Niagara	
C	7	Alabama	Genesee	6-25-49
		Royalton	Niagara	
C	1	Pembroke	Genesee	6-25-49
		Alabama	Genesee	
C	5	Clarence	Erie	6-25-49
		Newstead	Erie	
		Royalton	Erie	
		-		

NORTH COLLINS SCHOOL DISTRICT No. 1 Address: North Collins Supervisory District No. 4 County: Erie

School Referred to: NORTH COLLINS CENTRAL SCHOOL

Date of Meeting: June 23, 1949
Date of Designation: May 27, 1949
Began Operating: School Year 1949-50

Vote: 394 For-94 Against-9 Blank or Void

Designation: Central School District No. 1 of the Towns of North

Collins, Brant, Collins, Evans, Eden, Concord, Erie

County

The original Central School District embraced the following school districts:

				Date
Dist	trict	Town	County	Effective
UF	4	North Collins	Erie	6-23 -4 9
		Brant	Erie	
		Eden	Erie	
C	5	North Collins	Erie	6-23-49
C C	7	North Collins	Erie	6-23-49
C	9	North Collins	Erie	6-23-49
C	1	North Collins	Erie	6-23-49
		Collins	Erie	
C	8	North Collins	Erie	6-23-49
		Collins	Erie	
C	10	North Collins	Erie	6-23-49
		Collins	Erie	
C	11	North Collins	Erie	6-23-49
		Collins	Erie	
C	3	North Collins	Erie	6-23-49
		Eden	\mathbf{Erie}	
C	2	North Collins	Erie	6 - 23 -4 9
		Concord	Erie	
C	6	North Collins	$\mathbf{E}_{\mathbf{rie}}$	6-23-49
		Concord	Erie	
C	3	Brant	Erie	6-23-49
		North Collins	Erie	
C	5	Collins	Erie	6-23-49
		North Collins	Erie	
		Concord	Erie	
C	10	Evans	Erie	6-23-49
		Brant	Erie	

The Reorganization Plan provides for the following central school combination:

\mathbf{CS}	1	North Collins	(North Collins)	Erie
\mathbf{cs}		Eden (Eden)		Erie

ORCHARD PARK SCHOOL DISTRICT No. 1 Address: Orchard Park

Supervisory District No. 3

County: Erie

School Referred to: ORCHARD PARK CENTRAL SCHOOL

Date of Meeting: June 30, 1944
Date of Designation: June 13, 1944
Began Operating: School Year 1944-45

Vote: 342 For-104 Against-1 Blank or Void

Designation: Central School District No. 1 of the Towns of Orchard

Park, Aurora, Hamburg, Elma, West Seneca, Boston, Erie

County

QID11	. 1015.			Date	
Dist	rict	Town	County	Effective	
UF	1	Orchard Park	Erie	6-30-44	
		Aurora	Erie		
		Hamburg	Erie		
С	3	Orchard Park	Erie	6-30-44	
C C C C	4 5	Orchard Park	Erie	6-30-44	
С		Orchard Park	Erie	6-30-44	
С	2	Orchard Park	Erie	6-30-44	
		Elma	Erie		
С	6	Orchard Park	Erie	6-30-44	
		Elma	Erie		
_		West Seneca	Erie		
C	7	Orchard Park	\mathbf{Erie}	6-30-44	
_	_	Boston	Erie		
C	3	Aurora	Erie	6- 30- 44	
		Elma	Erie		
School districts have been annexed as follows:					
С	3	Boston	Erie	12-15-47	
C	7	Boston	Erie	10-13-52	

CITY SCHOOL DISTRICT TONAWANDA, CITY OF

WEST SENECA SCHOOL DISTRICT No. 1

Address: Buffalo

Supervisory District No. 2

County: Erie

Date

School Referred to: WEST SENECA CENTRAL SCHOOL

Date of Meeting: May 28, 1946 Date of Designation: April 26, 1946 Began Operating: School Year 1946-47

Vote: 764 For-522 Against-0 Blank or Void

Designation: Central School District No. 1 of the Towns of West Seneca,

Orchard Park, Erie County

The original Central School District embraced the following school districts:

Dist	ict	Town	County	Effective
UF	1	West Seneca	Erie	5-28-46
\mathbf{UF}	2	West Seneca	Erie	5-28-46
\mathbf{UF}	3	West Seneca	Erie	5-28-46
C	7	West Seneca	Erie	5-28-46
C	8	West Seneca	Erie	5-28 -4 6
C	4	West Seneca	Erie	5-28-46
		Orchard Park	Erie	
Scho	ol di	strict has been annexed as follows:		

C 8 Cheektowaga Erie 12-4-53

Note: C 4 Sardinia (Rice) has been left for inclusion in CS 1 Arcade (Arcade), Wyoming County.

SCHOOL DISTRICTS

\mathbf{OF}

ESSEX COUNTY

All boundary lines and school district numbers refer to existing conditions as of July 1, 1957.

Supervisory District

Towns

- 1 Crown Point, Minerva, Moriah, Newcomb, North Hudson, Schroon, Ticonderoga, and Putnam (Washington County)
- 2 Chesterfield, Elizabethtown, Essex, Jay, Keene, Lewis, North Elba, St. Armand, Westport, Willsboro, Wilmington

CROWN POINT SCHOOL DISTRICT No. 3 Address: Crown Point

Supervisory District No. 1 County: Essex

School Referred to: CROWN POINT CENTRAL SCHOOL

Date of Meeting: November 2, 1925

Date of Designation: November 27, 1925 Began Operating: School Year 1926-27

Vote: Unanimous

Designation: Central School District No. 3 of the Town of Crown Point,
Essex County

The original Central School District embraced the following school district:

District	Town	County	Date Effective
UF 3	Crown Point	Essex	11-27-25

School districts have been annexed as follows:

C	7	Crown Point	Essex	6-30-36
C	8	Crown Point	Essex	6-30-36
C	9	Crown Point	Essex	6-30-36
C	10	Crown Point	Essex	6-30-36
C	11	Crown Point	Essex	6-30-36
C	12	Crown Point	Essex	6-30-36
C	13	Crown Point	Essex	6-30-36
C	17	Crown Point	Essex	6-30-36

The Reorganization Plan provides for the following central school combination:

CS	3	Crown Point (Crown Point)	Essex
ICS	1	Ticonderoga (Ticonderoga)	Essex
CS	1	Putnam (Putnam)	Washington
CS	1	Hague (Hague)	Warren

ELIZABETHTOWN SCHOOL DISTRICT No. 1 Address: Elizabethtown

Supervisory District No. 2

County: Essex

School Referred to: ELIZABETHTOWN LEWIS CENTRAL SCHOOL

Date of Meeting: September 28, 1938
Date of Designation: September 30, 1938
Began Operating: School Year 1939-40

Vote: 310 For-118 Against-2 Blank or Void

Designation: Central School District No. 1 of the Towns of Elizabethtown, Westport, Lewis, Chesterfield, Essex County

The original Central School District embraced the following school districts:

				Date
Dist	rict	Town	County	${\it Effective}$
UF	1	Elizabethtown	\mathbf{Essex}	9-30-38
		Westport	Essex	
		Lewis	Essex	
C	3	Elizabethtown	Essex	9-30-38
C	7	Elizabethtown	\mathbf{Essex}	9-30-38
C	б	Elizabethtown	Essex	9-30-38
		Lewis	Essex	
		Westport	Essex	
C	2	Lewis	\mathbf{Essex}	9-30-38
C	3	Lewis	\mathbf{Essex}	9-30-38
C	4	Lewis	\mathbf{Essex}	9 - 30-38
C	7	Lewis	\mathbf{Essex}	9-30-38
C	1	Lewis	\mathbf{Essex}	9-30-38
		Elizabethtown	\mathbf{Essex}	
C	5	Lewis	$\mathbf{E}_{\mathbf{ssex}}$	9-30-38
		Chesterfield	\mathbf{Essex}	

The Reorganization Plan provides for the following central school combination:

CS	1	Elizabethtown (Elizabethtown-	
		Lewis)	Essex
CS	1	Keene (Keene Valley)	Essex

JAY SCHOOL DISTRICT No. 1

Address: Au Sable Forks

Supervisory District No. 2

County: Essex

School Referred to: AU SABLE FORKS CENTRAL SCHOOL

Date of Meeting: July 18, 1930 Date of Designation: July 24, 1930 Began Operating: School Year 1930-31

Vote: 527 For-99 Against-0 Blank or Void

Designation: Central School District No. 1 of the Towns of Jay, Keene,

Chesterfield, Wilmington, Essex County; Black Brook,

Clinton County; Franklin, Franklin County

The original Central School District embraced the following school districts:

				Date
Dist	rict	Town	County	Effective
\mathbf{UF}	1	Jay	Essex	7-24-30
		Black Brook	Clinton	
C	2	Jay	Essex	7-24-30
C	2 3 5	Jay	Essex	7-24-30
000000000	5	Jay	Essex	7-24-30
C	6	Jay	Essex	7-24-30
C	8	Jay	Essex	7-24-30
C	9	Jay	Essex	7-24-30
C	11	Jay	Essex	7-24-30
C	12	Jay	Essex	7-24-30
C	7	Jay	Essex	7-24-30
		Chesterfield	Essex	
C	10	Jay	Essex	7-24-30
		Keene	Essex	
		Wilmington	Essex	
C	11	Jay	Essex	7-24-30
		Lewis	Essex	
		Chesterfield	Essex	
C	2	Black Brook	$\operatorname{Clinton}$	7-24-30
C	3	Black Brook	Clinton	7-24-30
CCC	4	Black Brook	Clinton	7-24-30
C	5	Black Brook	Clinton	7-24-30
C	10	Black Brook	Clinton	7-24-30
C	11	Black Brook	Clinton	7-24-30
		Franklin	Franklin	

The Reorganization Plan provides for the addition of the following school districts:

\mathbf{C}	3	Wilmington (Wilmington)	Essex
C	6	Wilmington (Hardy)	Essex
\mathbf{C}	4	Wilmington (Haselton)	Essex
		Jav	Essex

Dist	trict	Town	County	Effective
C	5	Wilmington (Bonnie View)	Essex	
		Black Brook	Clinton	
C	8	Black Brook (Disco)	Clinton	
C	6	Black Brook (Mitchell)	Clinton	
		Peru	Clinton	
		Ausable	Clinton	
C	3	Ausable (Arnold Hill)	Clinton	

KEENE SCHOOL DISTRICT No. 1

Address: Keene Valley

Supervisory District No. 2

County: Essex

School Referred to: KEENE VALLEY CENTRAL SCHOOL

Date of Meeting: July 29, 1930

Date of Designation: August 4, 1930 Began Operating: School Year 1930-31

Vote: 174 For-19 Against-2 Blank or Void

Designation: Central School District No. 1 of the Towns of Keene, Jay,

Essex County

The original Central School District embraced the following school district:

District Town County Effective
UF 1 Keene Essex 8-4-30
Jay Essex

The Reorganization Plan provides for the following central school combination:

CS 1 Keene (Keene Valley) Essex

CS 1 Elizabethtown (Elizabethtown-Lewis) Essex

MINERVA SCHOOL DISTRICT No. 1

Address: Olmstedville

Supervisory District No. 1

County: Essex

School Referred to: OLMSTEDVILLE CENTRAL SCHOOL

Date of Meeting: December 2, 1930
Date of Designation: January 13, 1931
Began Operating: School Year 1931-32
Vote: 23 For—13 Against—0 Blank or Void

Designation: Central School District No. 1 of the Towns of Minerva,

Essex County; Chester, Warren County

The original Central School District embraced the following school districts:

District	Town	County	Date Effective
UF 1	Minerva	Essex	1-13-31
C 4s	Minerva	Essex	1-13-31
C 13	Minerva	Essex	1-13-31
C 7	Chester	Warren	1-13-31

School district has been annexed as follows:

С	2	Minerva	Essex	7-1-44
•	_	TITTE OF THE	2200012	, , , , , ,

The Reorganization Plan provides for the following central school combination:

CS	1	Minerva (Olmstedville)	Essex
CS	1	Johnsburg (Johnsburg)	Warren

PROPOSED CENTRAL SCHOOL DISTRICT

MORIAH SCHOOL DISTRICT No.

Address:

Supervisory District No.

County: Essex

School Referred to:

Date of Meeting:

Date of Designation:

Began Operating:

Vote:

Designation:

The Reorganization Plan provides for a central school district to embrace the following school districts:

				Date
Dist	trict	Town	County	Effective .
UF	1	Moriah (Mineville)	Essex	-
		Westport	Essex	
UF	2	Moriah (Moriah)	Essex	
\mathbf{UF}	5	Moriah (Port Henry)	Essex	
\mathbf{C}	3	Moriah (Moriah 3)	Essex	
\mathbf{C}	8	Moriah (Moriah Center)	\mathbf{Essex}	
\mathbf{C}	9	Moriah (Forge Hollow)	Essex	
C	13	Moriah (Cheever)	Essex	

NEWCOMB SCHOOL DISTRICT No. 1 Address: Newcomb

Supervisory District No. 1 County: Essex

School Referred to: NEWCOMB CENTRAL SCHOOL

Date of Meeting: July 20, 1926

Date of Designation: August 28, 1926
Began Operating: School Year 1926-27
Vote: 20 For—0 Against—0 Blank or Void

Designation: Central School District No. 1 of the Town of Newcomb,

Essex County

CILDEX	1000			Date
Distr	rict	Town	County	Effective
UF	2	Newcomb	Essex	8-28-26
Č	1	Newcomb	Essex	8-28-26
Č	3	Newcomb	Essex	8-28-26
Č	4,	Newcomb	Essex	8-28-26

NORTH ELBA SCHOOL DISTRICT No. 2 Address: Lake Placid County: Essex

Supervisory District No. 2

School Referred to: LAKE PLACID CENTRAL SCHOOL

Date of Meeting: July 2, 1930 Date of Designation: July 11, 1930 Began Operating: School Year 1930-31

Vote: 154 For-47 Against-0 Blank or Void

Designation: Central School District No. 2 of the Town of North Elba.

Essex County

The original Central School District embraced the following school districts:

Distr	rict	Town	County	Date Effective
UF	2	North Elba	Essex	7-11-30
C	3	North Elba	Essex	7-11-30
C	4	North Elba	Essex	7-11-30
C	6	North Elba	Essex	7-11-30

The Reorganization Plan provides for the addition of the following school districts:

\mathbf{C}	1	Wilmington	(Upper Forge)	Essex
\mathbf{C}	2	Wilmington		Essex

SCHROON SCHOOL DISTRICT No. 1

Address: Schroon Lake
Supervisory District No. 1

County: Essex

School Referred to: SCHROON LAKE CENTRAL SCHOOL

Date of Meeting: May 6, 1926 Date of Designation: May 18, 1926 Began Operating: School Year 1926-27

Vote: 70 For-29 Against-0 Blank or Void

Designation: Central School District No. 1 of the Towns of Schroon, North Hudson, Essex County; Chester, Warren County

The original Central School District embraced the following school

The original Central School District embraced the following school districts:

Dist	rict	Town	County	Effective
\mathbf{UF}	1	Schroon	Essex	5-18-26
C	3	Schroon	Essex	5-18-26
Č	4	Schroon	Essex	5-18-26
C	8	Schroon	Essex	5-18-26

School districts have been annexed as follows:

С	5	Schroon	Essex	9-17-28
		Chester	\mathbf{W} arren	
С	1	North Hudson	\mathbf{Essex}	7-22-31
C	2	North Hudson	\mathbf{Essex}	7-22-31
C	3	North Hudson	Essex	7-22-31
C	4	North Hudson	Essex	7-22-31
С	5	North Hudson	Essex	7 - 22-31
C	6	North Hudson	Essex	7-22-31
C	7	North Hudson	Essex	7-22-31
C	8	North Hudson	Essex	7-22-31

INDEPENDENT CENTRAL SCHOOL DISTRICT

TICONDEROGA, VILLAGE OF

TICONDEROGA SCHOOL DISTRICT No. 1 Address: Ticonderoga County: Essex

Independent Village Superintendency

School Referred to: TICONDEROGA CENTRAL SCHOOL

Date of Meeting: July 2, 1930 Date of Designation: July 24, 1930 Began Operating: School Year 1930-31 Vote: 50 For-1 Against-0 Blank or Void

Designation: Central School District No. 1 of the Towns of Ticonderoga,

Essex County; Hague, Warren County

The original Central School District embraced the following school districts:

Dis	trict	Town	County	Date Effective
C	1	Ticonderoga	Essex	7-24-30
C	3	Ticonderoga	Essex	7-24-30
C	4.	Ticonderoga	Essex	7-24-30
C	9	Ticonderoga	Essex	7-24-30
C	10	Ticonderoga	Essex	7-24-30
C	7	Ticonderoga	Essex	7-24-30
		Hague	\mathbf{W} arren	

School district has been annexed as follows:

Ticonderoga (Ticonderoga Village) Essex 7-1-54

The Reorganization Plan provides for the following central school combination:

ICS	T	Ticonderoga (Ticonderoga)	Essex
CS	3	Crown Point (Crown Point)	Essex
\mathbf{CS}	1	Putnam (Putnam)	Washington
CS	1	Hague (Hague)	Warren

WESTPORT SCHOOL DISTRICT No. 1

Address: Westport

Supervisory District No. 2

County: Essex

School Referred to: WESTPORT CENTRAL SCHOOL

Date of Meeting: June 11, 1931 Date of Designation: July 1, 1931 Began Operating: School Year 1931-32

Vote: 189 For-50 Against-0 Blank or Void

Designation: Central School District No. 1 of the Towns of Westport, Essex, Moriah, Elizabethtown, Lewis, Essex County

The original Central School District embraced the following school districts:

				Date
District		Town	County	Effective
UF	2	Westport	Essex	7-1-31
C	4,	Westport	Essex	7-1-31
C	5	Westport	Essex	7-1-31
C	8	Westport	Essex	7-1-31
C	9	Westport	Essex	7-1-31
C	10	Westport	Essex	7-1-31
C	11	Westport	Essex	7-1-31
C	1	Westport	Essex	7-1-31
		Essex	Essex	
C	3	Westport	Essex	7-1-31
		Moriah	Essex	
C	6	Westport	Essex	7-1-31
		Elizabethtown	Essex	
C	7	Essex	Essex	7-1-31
		Lewis	Essex	
		Westport	Essex	

School district has been annexed as follows:

C 5 Essex 7-19-47

The Reorganization Plan provides for the addition of the following school districts:

C	2	Essex (Whallons Bay)	Essex
		Westport	Essex
C	6	Essex (Whallonsburg)	Essex

The Reorganization Plan provides for the following central school combination:

CS	1	Westport (Westport)	Essex
CS	1	Willsboro (Willsboro)	Essex

WILLSBORO SCHOOL DISTRICT No. 1

Address: Willsboro

Supervisory District No. 2

County: Essex

School Referred to: WILLSBORO CENTRAL SCHOOL

Date of Meeting: October 29, 1941

Date of Designation: December 12, 1941 Began Operating: School Year 1942-43

Vote: 195 For-25 Against-1 Blank or Void

Designation: Central School District No. 1 of the Towns of Willsboro, Essex, Lewis, Essex County

The original Central School District embraced the following school districts:

				Date
Dis	trict	Town	County	Effective
UF	1	Willsboro	Essex	12-12-41
C	2	Willsboro	Essex	12-12-41
C	4	Willsboro	Essex	12-12-41
C	5	Willsboro	Essex	12-12-41
C	7	Willsboro	Essex	12-12-41
C	8	Willsboro	Essex	12-12-41
C	9	Willsboro	Essex	12-12-41
C	3	Willsboro	Essex	12-12-41
		Essex	Essex	
C	10	Willsboro	Essex	12-12-41
		Essex	Essex	
		Lewis	Essex	

School district has been annexed as follows:

C 9 Essex Essex 8-15-47

The Reorganization Plan provides for the addition of the following school districts:

UF 1 Essex (Essex) Essex C 4 Essex (Burt) Essex

The Reorganization Plan provides for the following central school combination:

CS 1 Willsboro (Willsboro) Essex CS 1 Westport (Westport) Essex

Note: The following school districts have been left for inclusion in the Proposed Saranac Lake Central School District, Franklin County:

UF	4	St. Armand (Bloomingdale)	Essex
_		Franklin	Franklin
C	1	St. Armand (St. Armand)	Essex
C	3	St. Armand (Bloomingdale Rd.)	Essex
С	5	North Elba (Ray Brook)	Essex

SCHOOL DISTRICTS

\mathbf{OF}

FRANKLIN COUNTY

All boundary lines and school district numbers refer to existing conditions as of July 1, 1957.

Supervisory District	Towns
1	Burke, Chateaugay, Malone
2	Altamont, Bellmont, Brighton, Duane, Franklin, Harrietstown
3	Bangor, Brandon, Constable, Fort Covington, Westville
4	Bombay, Dickinson, Moira, Santa Clara, Waverly

TUPPER LAKE, VILLAGE OF

ALTAMONT SCHOOL DISTRICT No. 1 Address: Tupper Lake Independent Village Superintendency County: Franklin

School Referred to: TUPPER LAKE CENTRAL SCHOOL

Date of Meeting: August 6, 1929

Date of Designation: September 9, 1929 Began Operating: School Year 1930-31

Vote: 154 For-41 Against-4 Blank or Void

Designation: Central School District No. 1 of the Towns of Altamont, Franklin County; Piercefield, St. Lawrence County

The original Central School District embraced the following school district:

District	Town	County	Date Effective
UF 1	Altamont Piercefield	Franklin St. Lawrence	9-9-29

School districts have been annexed as follows:

UF UF	_	Piercefield Piercefield	St. Lawrence St. Lawrence	
UF	Э			1-11-20
		Colton	St. Lawrence	
C	2	Piercefield	St. Lawrence	7-11-56

CHATEAUGAY SCHOOL DISTRICT No. 1 Address: Chateaugay

Supervisory District No. 1 County: Franklin

School Referred to: CHATEAUGAY CENTRAL SCHOOL

Date of Meeting: June 23, 1950
Date of Designation: June 5, 1950
Began Operating: School Year 1950-51

Vote: 895 For-309 Against-1 Blank or Void

Designation: Central School District No. 1 of the Towns of Chateaugay,

Burke, Bellmont, Franklin County; Clinton, Ellenburg,

Clinton County

				Date
Dist	trict	Town	County	Effective
UF	1	Chateaugay	Franklin	6-23-50
C	2	Chateaugay	Franklin	6-23-50
C	3	Chateaugay	Franklin	6-23-50
C	4	Chateaugay	Franklin	6-23-50
C	5	Chateaugay	Franklin	6-23-50
C	7	Chateaugay	Franklin	6-23-50
C	9	Chateaugay	Franklin	6-23-50
C	13	Chateaugay	Franklin	6-23-50
C	14	Chateaugay	Franklin	6-23-50
C	16	Chateaugay	Franklin	6-23-50
000000000000	17	Chateaugay	Franklin	6-23-50
C	6	Chateaugay	Franklin	6-23-50
		Clinton	Clinton	
C	10	Chateaugay	Franklin	6-23-50
		Burke	Franklin	
С	11	Chateaugay	Franklin	6-23-50
		Burke	Franklin	
C	12	Chateaugay	Franklin	6-23-50
		Clinton	Clinton	
C	15	Chateaugay	Franklin	6-23-50
		Bellmont	Franklin	
C	2	Burke	Franklin	6-23-50
C	6	Burke	Franklin	6-23-50
C	10	Burke	Franklin	6-23-50
C	13	Burke	Franklin	6-23-50
C	1	Burke	Franklin	6-23-50
_		Chateaugay	Franklin	
C	3	Burke	Franklin	6-23-50
		Chateaugay	Franklin	
C	14	Burke	Franklin	6-23-50
_		Chateaugay	Franklin	
C	1	Bellmont	Franklin	6-23-50

				Date
Dis	trict	Town	County	Effective
C	9	Bellmont	Franklin	6-23-50
C	8	Bellmont	Franklin	6-23-50
		Ellenburg	Clinton	
C	10	Bellmont	Franklin	6-23-50
		Chateaugay	Franklin	
C	12	Bellmont	Franklin	6-23-50
		Chateaugay	Franklin	
C	1	Clinton	Clinton	6-23-50
C C C	2	Clinton	Clinton	6-23-50
	4.	Clinton	Clinton	6-23-50
C	8	Clinton	Clinton	6-23-50
		Chateaugay	Franklin	
		Ellenburg	Clinton	

FORT COVINGTON SCHOOL DISTRICT No. 1 Address: Bombay Supervisory District No. 3 County: Franklin

School Referred to: BOMBAY-FORT COVINGTON CENTRAL SCHOOL

Date of Meeting: December 21, 1953
Date of Designation: November 23, 1953
Began Operating: School Year 1954-55

Vote: 705 For-155 Against-13 Blank or Void

Designation: Central School District No. 1 of the Towns of Fort Covington, Bombay, Westville, Bangor, Franklin County;

Brasher, St. Lawrence County

uibu	lices.			Date
Dist	rict	Town	County	Effective
UF	1	Fort Covington	Franklin	12-21-53
UF	ī	Bombay	Franklin	12-21-53
-	_	Fort Covington	Franklin	
C	2	Fort Covington	Franklin	12-21-53
Č	2 3	Fort Covington	Franklin	12-21-53
00000000	4	Fort Covington	Franklin	12-21-53
C	4 5 6 7	Fort Covington	Franklin	12-21-53
C	6	Fort Covington	Franklin	12-21-53
C	7	Fort Covington	Franklin	12-21-53
C	9	Fort Covington	Franklin	12-21-53
C	8	Fort Covington	Franklin	12-21-53
		Westville	Franklin	
C	10	Fort Covington	Franklin	12-21-5 3
		Bangor	Franklin	
		Westville	Franklin	
C	2	Bomba y	Franklin	12-21-53
000000	2 3	Bombay	Franklin	12-21-53
C	4	Bombay	Franklin	12-21-53
C	6 8 5	Bombay	Franklin	12-21-53
C	8	Bombay	Franklin	12-21-53
C	5	Bombay	Franklin	12-21-53
		Fort Covington	Franklin	
C	7	Bombay	Franklin	12-21-53
		Fort Covington	Franklin	10.07.50
C	2	Westville	Franklin	12-21-53
C	2 3 4 5	Westville	Franklin	12-21-53
C	4	Westville	Franklin	12-21-53
C	5	Westville	Franklin	12-21-53
C	6	Westville	Franklin	12-21-53
0000000	5	Brasher	St. Lawrence	12-21-53
C	9	Brasher	St. Lawrence	12-21-53

PROPOSED CENTRAL SCHOOL DISTRICT

MALONE, VILLAGE OF

MALONE SCHOOL DISTRICT No.

Address: Malone County: Franklin

Supervisory District No.

School Referred to:

Date of Meeting:

Date of Designation: Began Operating:

Vote .

Designation:

The Reorganization Plan provides for a central school district to embrace the following school districts:

10 6	шыға	ice the following school distri	cis:	Date
Dist	rict	Town	County	Effective .
IUF	23	Malone (Malone Village)	Franklin	- Д ссегос
ÜF	Ĭ	Bangor (North Bangor)	Franklin	
ŬF	$\tilde{16}$	Burke (Burke)	Franklin	
UF	ĩ	Constable (Constable)	Franklin	
	2	Malone (Malone 2)	Franklin	
000000000000000000000000000000000000000	2 3 5	Malone (Hutchins)	Franklin	
\mathbf{C}	5	Malone (Child)	Franklin	
\mathbf{C}	6	Malone (Malone 6)	Franklin	
\mathbf{C}	8	Malone (Malone 8)	Franklin	
\mathbf{C}	9	Malone (Mageean)	Franklin	
\mathbf{C}	10	Malone (Chasm Falls)	Franklin	
\mathbf{C}	12	Malone (Badore)	Franklin	
C	13	Malone (Whippleville)	Franklin	
\mathbf{C}	14	Malone (Malone 14)	Franklin	
C	16	Malone (Malone 16)	Franklin	
C	19	Malone (Malone 19)	Franklin	
C	20	Malone (Malone 20)	Franklin	
$\tilde{\mathbf{c}}$	22	Malone (Malone 22)	Frankli n	
$\tilde{\mathbf{c}}$	24	Malone (River Bend)	Franklin	
Č	25	Malone (Lake Titus)	Franklin	
Č	26	Malone (Malone 26)	Franklin	
C	1	Malone (Malone 1)	Franklin	
~		Constable	Franklin	
\mathbf{C}	4	Malone (Spencer)	Franklin	
		Westville	Franklin	
	_	Constable	Franklin	
\mathbf{C}	7	Malone (Malone 7)	Franklin	
	~ ~	Constable	Franklin	
\mathbf{C}	11	Malone (Malone 11)	Franklin	
	3 ~	Bangor	Franklin	
\mathbf{C}	15	Malone (Fay Corners)	Franklin	
C	1 #	Bangor	Franklin	
\mathbf{c}	17	Malone (Malone 17)	Franklin	

Date Effective

District		Town	County	Effective
2		Burke	Franklin	zycomo
\mathbf{C}	18	Malone (Hadley)	Franklin	
u	10	Constable	Franklin	
C	26	Malone (Malone 26)	Franklin	
$^{\rm C}_{ m C}$	$\tilde{2}\tilde{1}$	Malone (Malone 21)	Franklin	
u	~-	Bellmont	Franklin	
C	2	Bangor (Bangor 2)	Franklin	
č	8	Bangor (Fitzpatrick Corner)	Franklin	
č	ĭ	Westville (Downer)	Franklin	
č	8	Westville (Orton)	Franklin	
$\begin{array}{c} \mathbf{c} & \mathbf{c} & \mathbf{c} \\ \mathbf{c} & \mathbf{c} & \mathbf{c} \\ \mathbf{c} & \mathbf{c} \end{array}$	9	Westville (Pine Grove)	Franklin	
Č	7	Westville (Pelfershire)	Franklin	
~		Constable	Franklin	
C	2	Constable (Fleury)	Franklin	
Č	3	Constable (Cook)	Franklin	
Č	4	Constable (Irish Settlement)	Franklin	
Č	5	Constable (Line)	Franklin	
C	6	Constable (Hutchins)	Franklin	
C	4	Burke (Sun)	Franklin	
C	7	Burke (Burke 7)	Franklin	
C	9	Burke (Coveytown)	Franklin	
\mathbf{C}	11	Burke (Pikeville Road)	Franklin	
C	12	Burke (Mercer)	Franklin	
	15	Burke (Seventy)	Franklin	
\mathbf{C}	5	Burke (Hawks Hollow)	Franklin	
		Constable	Franklin	
C	8	Burke (Burke 8)	Franklin	
		Bellmont	Franklin	
\mathbf{C}	2	Bellmont (Bellmont 2)	Franklin	
C	4	Bellmont (Bellmont 4)	Franklin	
\mathbf{C}	13	Bellmont (Bellmont 13)	Franklin	
\mathbf{C}	3	Bellmont (Moody Hill)	Franklin	
_	_	Malone	Franklin	
\mathbf{c}	5	Bellmont (Owls Head)	Franklin	
~	_	Malone	Franklin	
\mathbf{C}	7	Bellmont (Bellmont 7)	Franklin	
	-	Malone	Franklin	
C	11	Bellmont (Bellmont 11)	Franklin	
•		Burke	Franklin	
C	4	Brandon (Skerry)	Franklin	
C	я.	Malone	Franklin	
C	1	Brandon (Valley)	Franklin	
		Malone	Franklin	
C	9	Bangor	Franklin Franklin	
u	2	Duane (Duane Corners)	Franklin	
C	3	Bellmont	Franklin Franklin	
U	3	Duane (Duane 3) Franklin	Franklin Franklin	
		Bellmont	Franklin Franklin	
		ренион	LTAUKUU	

MOIRA SCHOOL DISTRICT No. 1

Address: Brushton

Supervisory District No. 4

County: Franklin

School Referred to: BRUSHTON-MOIRA CENTRAL SCHOOL

Date of Meeting: December 21, 1956 Date of Designation: June 2, 1955 Began Operating: School Year 1956-57

Vote: 596 For-358 Against-23 Blank or Void

Designation: Central School District No. 1 of the Towns of Moira,

Bangor, Brandon, Dickinson, Franklin County; Brasher,

Lawrence, St. Lawrence County

				Date
Dist	rict	Town	County	Effective
UF	1	Moira	Franklin	12-21-56
ŬF	$\bar{2}$	Moira	Franklin	12-21-56
		Moira	Franklin	12-21-56
C	3 5	Moira	Franklin	12-21-56
C	6	Moira	Franklin	12-21-56
0000000	9	Moira	Franklin	12-21-56
C	10	Moira	Franklin	12-21-56
C	11	Moira	Franklin	12-21-56
C	4	Moira	Franklin	12-21-56
		Bangor	Franklin	
C	7	Moira	Franklin	12-21-56
		Brasher	St. Lawrence	
		Lawrence	St. Lawrence	
C	8	Moira	Franklin	12-21-56
		Brasher	St. Lawrence	
C	3	Bangor	Franklin	12-21-56
000000	4	Bangor	Franklin	12-21-56
C	5 6	Bangor	Franklin	12-21-56
C		Bangor	Franklin	12-21-56
C	9	Bangor	Franklin	12-21-56
C	7	Bangor	Franklin	12-21-56
		Moira	Franklin	
C	6	Brandon	Franklin	12-21-56
C	2	Brandon	Franklin	12-21-56
		Bangor	Franklin	
C	3	Brandon	Franklin	12-21-56
		Bangor	Franklin	
\mathbf{C}	5	Brandon	Franklin	12 -21-5 6
		Dickinson	Franklin	
C	1	Dickinson	Franklin	12-21-56
		Moira	Franklin	

Dis	trict	Town	County	Date Effective
C	2	Dickinson	Franklin	12-21-56
		Moira	Franklin	
C	7	Dickinson	Franklin	12-21-56
		Moira	Franklin	
C	10	Dickinson	Franklin	12-21-56
		Moira	Franklin	

PROPOSED CENTRAL SCHOOL DISTRICT

SARANAC LAKE SCHOOL DISTRICT No.

Address:

Supervisory District No.

County: Franklin

School Referred to:

Date of Meeting:

Date of Designation:

Began Operating:

Vote:

Designation:

The Reorganization Plan provides for a central school district to embrace the following school districts:

Distr	rict	Town	County	$egin{array}{c} Date \ \pmb{\it Effective} \end{array}$
IUF		Harrietstown (Saranac Lake		
IOX		Village)	Franklin	
UF	4	St. Armand (Bloomingdale)	Essex	
O.	30	Franklin	Franklin	
C	2	Harrietstown (Lake Colby)	Franklin	
u	_	Santa Clara	Franklin	
		St. Armand	Essex	
\mathbf{C}	3	Harrietstown (Lake Clear)	Franklin	
ď	•	Santa Clara	Franklin	
C	1	Brighton (Easy Street)	Franklin	
Č	$\hat{2}$	Brighton (Keyes Mills)	Franklin	
C C	4	Brighton (Gabriels)	Franklin	
_	_	Santa Clara	Franklin	
C	1	Franklin (Alder Brook)	Franklin	
C	2	Franklin (Loon Lake)	Franklin	
000000000	3	Franklin (Franklin 3)	Franklin	
\mathbf{C}	5	Franklin (Sorrel Street)	Franklin	
\mathbf{C}	3 5 7	Franklin (Upper Sugarbush)	Franklin	
\mathbf{C}	8	Franklin (Porter)	Franklin	
\mathbf{C}	9	Franklin (Vermontville)	Franklin	
\mathbf{C}	11	Franklin (Franklin 11)	Franklin	
\mathbf{C}	12	Franklin (Lower Sugarbush)	Franklin	
C	10	Franklin (Arnold)	Franklin	
		Black Brook	Essex	
\mathbf{C}	1	St. Armand (St. Armand)	Essex	
\mathbf{C}	3	St. Armand (Bloomingdale		
		Road)	Essex	
\mathbf{C}	5	North Elba (Ray Brook)	Essex	

WAVERLY SCHOOL DISTRICT No. 1

Supervisory District No. 4

Address: St. Regis Falls

County: Franklin

School Referred to: ST. REGIS FALLS CENTRAL SCHOOL

Date of Meeting: June 22, 1926

Date of Designation: September 7, 1926 Began Operating: School Year 1926-27

Vote: 112 For-30 Against-0 Blank or Void

Designation: Central School District No. 1 of the Towns of Waverly,

Dickinson, Franklin County

The original Central School District embraced the following school districts:

District	Town	County	$egin{array}{c} Date \ Effective \end{array}$
UF 1	Waverly	Franklin	9-7-26
C 11	Dickinson	Franklin	9-7 - 26

School districts have been annexed as follows:

20,1						
UF	8	Dickinson	Franklin	7-10-54		
UF	1	Santa Clara	Franklin	7 - 10 - 54		
C	3	Dickinson	Franklin	7 - 10 - 54		
C	4.	Dickinson	Franklin	7-10-54		
C	4.	Hopkinton	St. Lawrence	7-10-54		
		Lawrence	St. Lawrence			
		Dickinson	Franklin			
		Waverly	Franklin			
C	5	Hopkinton	St. Lawrence	7-22-54		
C	11	Lawrence	St. Lawrence	7-22-54		
		Hopkinton	St. Lawrence			
C	5	Dickinson	Franklin	10-2-54		
\mathbf{C}	9	Dickinson	Franklin	1-11-55		
	1	Lawrence	St. Lawrence	6-30-56		

SCHOOL DISTRICTS

OF

FULTON COUNTY

All boundary lines and school district numbers refer to existing conditions as of July 1, 1957.

Supervisory

District

Towns

Sole

Bleecker, Broadalbin, Caroga, Ephratah, Johnstown, Mayfield, Northampton, Oppenheim, Perth, Stratford; and Benson (Hamilton County)

BROADALBIN SCHOOL DISTRICT No. 1

Address: Broadalbin

Supervisory District Sole

County: Fulton

School Referred to: BROADALBIN CENTRAL SCHOOL

Date of Meeting: May 5, 1930 Date of Designation: June 7, 1930 Began Operating: School Year 1930-31

Vote: 124 For-1 Against-0 Blank or Void

Designation: Central School District No. 1 of the Towns of Broadalbin,

Mayfield, Perth, Fulton County; Providence, Saratoga

County

The original Central School District embraced the following school districts:

4100	. IQUB.			Date
Dist	rict	Town	County	Effective
UF	8	Broadalbin	\mathbf{Fulton}	6-7-30
		Mayfield	Fulton	
C	2	Broadalbin	\mathbf{Fulton}	6-7-30
C	5	Broadalbin	\mathbf{Fulton}	6-7-30
C	6	Broadalbin	Fulton	6-7-30
C	4	Broadalbin	\mathbf{Fulton}	6-7-30
_		Providence	Saratoga	
C	5	Broadalbin	Fulton	6-7-30
_		Providence	Saratoga	
C	3	Broadalbin	Fulton	6-7-30
~		Galway	Saratoga	
C	2	Mayfield	Fulton	6-7-30
~		Broadalbin	Fulton	
C	10	Mayfield	Fulton	6-7-30
		Perth	Fulton	
ν.				
Dist	ricts	have been annexed as follows:		
C	6	Northampton	Fulton	8-1-35
		Broadalbin	Fulton	
		Edinburg	Saratoga	
		Providence	Saratoga	
\mathbf{C}	10	Broadalbin	Fulton	10-1-45

CS	1	Broadalbin (Broadalbin)	Fulton
CS	1	Perth (Perth)	Fulton

PROPOSED ENLARGED CITY SCHOOL DISTRICT

GLOVERSVILLE, CITY OF

GLOVERSVILLE, CITY OF

Address: Gloversville

School Referred to:

County: Fulton

Date of Meeting:

Date of Designation:

Began Operating:

Vote:

Designation:

The Reorganization Plan provides for an enlarged city school district to embrace the following school districts: Date

				Date
Dis	trict	Town	County	$\pmb{\mathit{Effective}}$
Glo	versv	rille, City of	Fulton	
UF	1	Caroga (Wheelerville)	Fulton	
		Johnstown	Fulton	
C	3	Bleecker (Tannery)	Fulton	
C	4	Bleecker (Bleecker Center)	Fulton	
		Caroga	Fulton	
		Mayfield	Fulton	
\mathbf{C}	5	Johnstown (Berkshire)	Fulton	
C	13	Johnstown (North Main St. Ext	.) Fulton	
C	16	Johnstown (Washburn)	Fulton	
\mathbf{C}	17	Johnstown (West Bush)	Fulton	
\mathbf{C}	18	Johnstown (Meco)	Fulton	
\mathbf{C}	19	Johnstown (Pecks Park)	Fulton	

PROPOSED ENLARGED CITY SCHOOL DISTRICT

JOHNSTOWN, CITY OF

JOHNSTOWN, CITY OF

Address: Johnstown

County: Fulton

School Referred to:

Date of Meeting:

Date of Designation:

Began Operating:

Vote:

Designation:

The Reorganization Plan provides for an enlarged city school district to embrace the following school districts:

Date

				Due
Dis	trict	Town	County	Effective 1 4 1
Joh	unstor	wn, City of	Fulton	
C	1	Johnstown (Hales Mills)	Fulton	
\mathbf{C}	2	Johnstown (East Main St. Ext.)	Fulton	
C	4	Johnstown (Clipp Hill)	Fulton	
C	6	Johnstown (Cross Road)	Fulton	
\mathbf{C}	12	Johnstown (Scotch Bush)	Fulton	
C	21	Johnstown (Wemple)	Fulton	
\mathbf{C}	3	Johnstown (Albany Bush)	Fulton	
		Mohawk	Montgomery	7
\mathbf{C}	8	Johnstown (Sammonsville)	Fulton	
		Mohawk	Montgomery	7
C	10	Johnstown (Keck Center)	Fulton	
		Ephratah	Fulton	
\mathbf{C}	5	Ephratah (Caroga)	Fulton	
		Johnstown	Fulton	
\mathbf{C}	6	Ephratah (Rockwood)	Fulton	
		Johnstown	Fulton	

MAYFIELD SCHOOL DISTRICT No. 1

Address: Mayfield

Supervisory District Sole

County: Fulton

School Referred to: MAYFIELD CENTRAL SCHOOL

Date of Meeting: June 15, 1937 Date of Designation: June 23, 1937 Began Operating: School Year 1937-38

Vote: 442 For-140 Against-0 Blank or Void

Designation: Central School District No. 1 of the Towns of Mayfield,

Broadalbin, Northampton, Johnstown, Fulton County

The original Central School District embraced the following school districts:

			•	${\it Date}$
Dis	trict	Town	County	Effective
UF	6	Mayfield	Fulton	6-23-37
		Broadalbin	\mathbf{Fulton}	
		Northampton	Fulton	
C	4,	Mayfield _	Fulton	6-23-37
C	5	Mayfield	Fulton	6-23-37
C	7	Mayfield	\mathbf{Fulton}	6-23-37
C	8	Mayfield	Fulton	6-23-37
C	13	Mayfield	\mathbf{Fulton}	6-23-37
C	9	Mayfield	Fulton	6-23-37
		Northampton	Fulton	
C	14	Mayfield	Fulton	6-23-37
		Johnstown	Fulton	
C	15	Mayfield	Fulton	6-23-37
		Johnstown	Fulton	
C	14	Johnstown	Fulton	6-23-37
		Mayfield	\mathbf{Fulton}	
C	15	Johnstown	Fulton	6 -23-3 7
		Mayfield	\mathbf{Fulton}	

\mathbf{cs}	1	Mayfield (Mayfield)	Fulton
\mathbf{CS}	1	Northampton (Northville)	Fulton

NORTHAMPTON SCHOOL DISTRICT No. 1 Address: Northville

Supervisory District Sole County: Fulton

School Referred to: NORTHVILLE CENTRAL SCHOOL

Date of Meeting: April 30, 1928 Date of Designation: May 15, 1928 Began Operating: School Year 1928-29

Vote: 321 For-102 Against-0 Blank or Void

Designation: Central School District No. 1 of the Towns of Northamp-

ton, Mayfield, Fulton County; Edinburg, Saratoga County;

Hope, Hamilton County

The original Central School District embraced the following school districts:

				Date
Dist	trict	Town	County	${\it Effective}$
\mathbf{UF}	4,	Northampton	Fulton	5-15-28
C	2	Northampton	Fulton	5-15-28
C	3	Northampton	Fulton	5-15-28
C	7	Northampton	Fulton	5-15-28
C	8	Northampton	Fulton	5-15-28
C	9	Northampton	Fulton	5-15-28
C	1	Northampton	Fulton	5-15-28
		Edinburg	Saratoga	
		Hope	Hamilton	
C	5	Northampton	Fulton	5-15-28
		Edinburg	Saratoga	
C	12	Mayfield	Fulton	5-15-28
		Northampton	Fulton	
C	2	Hope	Hamilton	5-15-28
		Northampton	Fulton	- A- A-

School district has been annexed as follows:

1 Hamilton Benson 9-30-44

The Reorganization Plan provides for the addition of the following school districts:

\mathbf{C}	1	Edinburg (Edinburg)	Saratoga
		Day	Saratoga
		Northampton	Fulton
\mathbf{C}	5	Hope (Hope Falls)	Hamilton

\mathbf{CS}	1	Northampton (Northville)	Fulton
\mathbf{CS}	1	Mayfield (Mayfield)	Fulton

OPPENHEIM SCHOOL DISTRICT No. 1 Address: St. Johnsville

Supervisory District Sole

County: Fulton

School Referred to: OPPENHEIM-EPHRATAH CENTRAL SCHOOL

Date of Meeting: March 7, 1939

Date of Designation: March 21, 1939 Began Operating: School Year 1939-40

Vote: 320 For-236 Against-8 Blank or Void

Designation: Central School District No. 1 of the Towns of Oppenheim,

Ephratah, Stratford, Fulton County; St. Johnsville, Mont-

gomery County; Manheim, Herkimer County

The original Central School District embraced the following school districts:

				Date
Dis	trict	Town	County	Effective
С	8	Oppenheim	Fulton	3-21-39
C	9	Oppenheim	\mathbf{Fulton}	3-21-39
Ċ	10	Oppenheim	Fulton	3-21-39
C	11	Oppenheim	Fulton	3-21 -39
C	13	Oppenheim	Fulton	3-21-39
C	14	Oppenheim	Fulton	3-21-39
C	16	Oppenheim	Fulton	3-21-39
C	5	Oppenheim	Fulton	3-21-39
		St. Johnsville	Montgomery	
C	6	Oppenheim	Fulton	3-21-39
		St. Johnsville	Montgomery	
C	7	Oppenheim	Fulton	3-21 -39
		Manheim	Herkimer	
C	4	Ephratah	\mathbf{Fulton}	3-21-39
C	2	Ephratah	Fulton	3-21-39
		Stratford	Fulton	
С	3	Ephratah	Fulton	3-21-39
_		Oppenheim	Fulton	

School district has been annexed as follows:

C 4		
(Part of) Oppenheim	Fulton	8-15-42
St. Johnsville	Montgomery	

\mathbf{cs}	1	Oppenheim (Oppenheim-	
	_	Ephratah)	Fulton
\mathbf{CS}	1	Stratford (Stratford)	Fulton
CS	2	Manheim (Dolgeville)	Herkime r

PERTH SCHOOL DISTRICT No. 1

Address: Amsterdam

Supervisory District Sole

County: Fulton

School Referred to: PERTH CENTRAL SCHOOL

Date of Meeting: July 3, 1929

Date of Designation: July 20, 1929 Began Operating: School Year 1929-30

Vote: 98 For-9 Against-0 Blank or Void

Designation: Central School District No. 1 of the Towns of Perth, Johnstown, Broadalbin, Mayfield, Fulton County; Amsterdam, Montgomery County; Galway, Saratoga County

The original Central School District embraced the following school districts:

				Date
Dis	trict	Town	County	Effective
С	1	Perth	Fulton	7-20-29
		Johnstown	\mathbf{Fulton}	
С	2	Perth	\mathbf{Fulton}	7-20-29
C	8	Perth	Fulton	7-20-29
		Broadalbin	Fulton	
С	9	Perth	\mathbf{Fulton}	7-20-29
		Mayfield	Fulton	
		Broadalbin	\mathbf{Fulton}	
C	11	Perth	Fulton	7-20-29
		Mayfield	\mathbf{Fulton}	
C	9	Broadalbin	Fulton	7-20-29
		Perth	Fulton	
C	3	Perth	Fulton	7-20-29
		Amsterdam	Montgomery	
C	1	Broadalbin	Fulton	7-20-29
		Galway	Saratoga	
C	10	Amsterdam	Montgomery	7-20-29
		Perth	Fulton	

CS	1	Perth (Perth)	Fulton
\mathbf{CS}	1	Broadalbin (Broadalbin)	Fulton

STRATFORD SCHOOL DISTRICT No. 1

Address: Stratford

Supervisory District Sole

County: Fulton

School Referred to: STRATFORD CENTRAL SCHOOL

Date of Meeting: June 14, 1928
Date of Designation: July 16, 1928
Began Operating: School Year 1928-29
Vote: 58 For—21 Against—0 Blank or Void

Designation: Central School District No. 1 of the Towns of Stratford,

Oppenheim, Ephratah, Fulton County; Salisbury, Her-

kimer County

The original Central School District embraced the following school districts:

				Date
Dis	trict	Town	County	Effective
C	1	Stratford	Fulton	7-16-28
		Salisbury	Herkimer	
C	2	Stratford	Fulton	7-16-28
C C C	3	Stratford	\mathbf{Fulton}	7-16-28
С	9	Stratford	Fulton	7-16-28
C	4	Stratford	Fulton	7-16-28
		Oppenheim	\mathbf{Fulton}	
		Salisbury	Herkime r	
C	7	Stratford	Fulton	7-16-28
		Oppenheim	\mathbf{Fulton}	
		Ephratah	Fulton	
C	8	Salisbury	Herkimer	7-16-28
_		Stratford	\mathbf{Fulton}	
C	11	Salisbury	Herkimer	7-16-28

School districts have been annexed as follows:

C	4	Salisbury	Herkimer	2-10-42
C	9	Salisbury	Herkimer	6-30-42

The Reorganization Plan provides for the following central school combination:

CS	1	Stratford (Stratford)	Fulton
\mathbf{cs}	1	Oppenheim (Oppenheim-	
		Ephratah)	Fulton
CS	2	Manĥeim (Dolgeville)	Herkimer

Note: The following common school districts have been left for inclusion in CS 2 St. Johnsville (St. Johnsville), Montgomery County:

10	Ephratah (Ephratah)	Fulton
	Johnstown	Fulton
	Palatine	Montgomery
12	Ephratah (Edwards)	Fulton



SCHOOL DISTRICTS

\mathbf{OF}

GENESEE COUNTY

All boundary lines and school district numbers refer to existing conditions as of July 1, 1957.

Supervisory

District

Towns

Sole Alabama, Alexander, Batavia, Bergen, Bethany, Byron, Darien, Elba, Le Roy, Oakfield, Pavilion, Pembroke, Stafford

ALEXANDER SCHOOL DISTRICT No. 2

Address: Alexander

Supervisory District Sole

County: Genesee

School Referred to: ALEXANDER CENTRAL SCHOOL

Date of Meeting: June 11, 1937 Date of Designation: June 26, 1937 Began Operating: School Year 1937-38

Vote: 386 For-227 Against-0 Blank or Void

Designation: Central School District No. 2 of the Towns of Alexander, Batavia, Bethany, Darien, Genesee County; Attica, Ben-

nington, Middlebury, Wyoming County

The original Central School District embraced the following school districts:

				Date
Dist	rict	Town	County	Effective
UF	2	Alexander	Genesee	6-27-37
C	3	Alexander	Genesee	6-27-37
C	4	Alexander	Genesee	6-27 - 37
C	6	Alexander	Genesee	6-27-37
C C	10	Alexander	Genesee	6-27 - 37
C	5	Alexander	Genesee	6-27-37
		Batavia	Genesee	
C	7	Alexander	Genesee	6-27 - 37
		Bethany	Genesee	
C	8	Alexander	Genesee	6-27-37
		Bethany	Genesee	
C	9	Alexander	Genesee	6-27-37
		Darien	Genesee	
		Attica	\mathbf{W} yoming	
		Bennington	Wyoming	
C	6	Bethany	Genesee	6-27-37
C C C	7	Bethany	Genesee	6-27-37
C	11	Bethany	Genesee	6-27-37
C	4,	Bethany	Genesee	6-27-37
		Middlebury	$\mathbf{W}_{\mathbf{yoming}}$	
C	11	Darien	Genesee	6-27-37
C C C	12	Darien	Genesee	6-27-37
C	15	Darien	Genesee	6-27-37
C	3	Darien	Genesee	6-27-37
		Bennington	Wyoming	
C	14	Darien	Genesee	6-27-37
		Alexander	Genesee	

School districts have been annexed as follows:

С	1	Batavia	Genesee	10-1-46
		Bethany	Genesee	

Dis	trict	Town	County	Date Effective
C	12	Batavia	Genesee	9-1-48
		Alexander	Genesee	
C	4	Batavia, City & Town	Genesee	9 -1-4 8
		Bethany	Genesee	
		Alexander	Genesee	

CS	2	Alexander (Alexander)	$\mathbf{Genesee}$
CS	1	Attica (Attica)	Wyoming

ENLARGED CITY SCHOOL DISTRICT

BATAVIA, CITY OF

BATAVIA, CITY OF

Address: Batavia

County: Genesee

School Referred to: ENLARGED CITY SCHOOL DISTRICT OF THE CITY OF BATAVIA

Date of Meeting: June 25, 1957 Date of Designation: June 28, 1957 Began Operating: School Year 1957-58

Vote: 206 For-145 Against-8 Blank or Void

Designation: City School District of the City of Batavia

The original Central School District embraced the following school districts:

Dist	trict	Town	County	Date Effective
Bata	avia,	City of	Genesee	7-1-57
C	5	Batavia	Genesee	7-1-57
C	7	Batavia	Genesee	7-1-57
C	8	Batavia	Genesee	7-1-57
C	5	Stafford	Genesee	7-1-57
C	7	Stafford	Genesee	7-1-57
		Batavia	Gen esee	

BYRON SCHOOL DISTRICT No. 1

Address: Bergen

Supervisory District Sole

County: Genesee

School Referred to: BYRON BERGEN CENTRAL SCHOOL

Date of Meeting: June 20, 1951 Date of Designation: May 23, 1951 Began Operating: School Year 1951-52

Vote: 893 For-120 Against-3 Blank or Void

Designation: Central School District No. 1 of the Towns of Byron, Bergen, Stafford, Le Roy, Elba, Batavia, Genesee County;

Riga, Sweden, Monroe County; Clarendon, Orleans County

The original Central School District embraced the following school districts:

				Date
District		Town	County	Effective
UF	1	Byron	Genesee	6-20-51
UF	3	Byron	Genesee	6-20-51
		Stafford	Genesee	
		Elba	Genesee	
UF	7	Bergen	Genesee	6-20-51.
		Riga	Monroe	
C	2	Byron	Genesee	6-20-51
		Clarendon	Orleans	
C	5	Byron	Genesee	6-20-51
		Clarendon	Orleans	
		Elba	Genesee	
C	6	Byron	Genesee	6-20-51
		Eĺba	Genesee	
C	7	Byron	Genesee	6-20-51
		Bergen	Genesee	
C	4	Bergen	Genesee	6-20-51
C C	5	Bergen	Genesee	6-20.51
C	1	Bergen	Genesee	6-20-51
		Byron	Genesee	
		Clarendon	Orleans	
		Sweden	Monroe	
C	3	Bergen	Genesee	6- 2 0- 5 1
		Riga	Monroe	
C	6	Bergen	Genesee	6-20-51
		Byron	Genesee	
C	8	Bergen	Genesee	6-20-51
		Le Řoy	Genesee	
C	6	Riga	Monroe	6-20-51
C	9	Riga	Monroe	6-20-51
*C	2	Stafford	Genesee	6-20-51

^{*} By alteration of boundary, effective Sept. 17, 1951, all of the property in the Town of Stafford, formerly C2 Stafford, was transferred from CS 1 Byron to CS 1 Le Roy.

ective
20-51
20-51

ELBA SCHOOL DISTRICT No. 1

Supervisory District Sole

Address: Elba

County: Genesee

School Referred to: ELBA CENTRAL SCHOOL

Date of Meeting: June 9, 1937

Date of Designation: June 29, 1937 Began Operating: School Year 1937-38

Vote: 356 For-51 Against-0 Blank or Void

Designation: Central School District No. 1 of the Towns of Elba, Byron,

Stafford, Batavia, Oakfield, Genesee County

The original Central School District embraced the following school districts:

				Date
Dist	rict	Town	County	Effective
UF	1	Elba	Genesee	6-29-37
C	3	Elba	Genesee	6-29-37
C	4	Elba	Genesee	6-29-37
C	7	Elba	Genesee	6-29-37
C	8	Elba	Genesee	6-29-37
C	9	Elba	Genesee	6-29-37
C	10	Elba	Genesee	6-29-37
C	5	Elba	Genesee	6-29-37
		Byron	Genesee	
C	6	Eĺba	Genesee	6-29-37
		Batavia	Genesee	
		Stafford	Genesee	
С	3	Batavia	Genesee	6-29-37
		Elba	Genesee	
C	8	Oakfield	Genesee	6-29-37
		Elba	Genese e	

The Reorganization Plan provides for the following central school combination:

CS	1	Elba (Elba)	Genesee
40	_		~
CS	T	Oakfield (Oakfield-Alabama)	Genesee

Note: Part of CS 1 Oakfield, transferred to CS 1 Elba, effective August 9, 1952.

INDEPENDENT CENTRAL SCHOOL DISTRICT

LE ROY, VILLAGE OF

LE ROY SCHOOL DISTRICT No. 1 Address: Le Roy Independent Village Superintendency County: Genesee

School Referred to: LE ROY CENTRAL SCHOOL

Date of Meeting: June 16, 1949
Date of Designation: May 25, 1949
Began Operating: School Year 1949-50

Vote: 696 For-50 Against-0 Blank or Void

Designation: Central School District No. 1 of the Towns of Le Roy, Pavilion, Stafford, Genesee County; Caledonia, Livingston

County

The original Central School District embraced the following school districts:

				Date
Dis	trict	Town	County	Effective
IUI	7 1	Le Roy (Le Roy Village)	Genesee	6-16-49
C	3	Le Roy	Genesee	6-16-49
C	6	Le Roy	Genesee	6-16-49
C	10	Le Roy	Genesee	6-16-49
C	5	Le Roy	Genesee	6-16-49
		Pavilion	Genesee	
C	7	Le Roy	Genesee	6-16-49
		Caledonia	Livingston	
		Wheatland	Monroe	
C	8	Le Roy	Genesee	6-16-49
		Stafford	Genesee	
C	11	Le Roy	Genesee	6-16-49
		Pavilion	Genesee	
		Stafford	Genesee	

School districts have been annexed as follows:

C	1	Stafford	Genesee	7-1-49
C	3	Stafford	Genesee	8-31-51
		Le Roy	Genesee	
*C	2	Stafford	Genesee	9-17 - 51

ICS	1	Le Roy (Le Roy)	Genesee
CS	1	Pavilion (Pavilion)	Genesee

^{*} By alteration of boundary, effective Sept. 17, 1951, all of the property in the Town of Stafford, formerly C2 Stafford, was transferred from CS 1 Byron to CS 1 Le Roy.

OAKFIELD SCHOOL DISTRICT No. 1 Address: Oakfield

Supervisory District Sole County: Genesee

School Referred to: OAKFIELD-ALABAMA CENTRAL SCHOOL

Date of Meeting: June 23, 1949
Date of Designation: May 25, 1949
Began Operating: School Year 1949-50

Vote: 552 For-134 Against-0 Blank or Void

Designation: Central School District No. 1 of the Towns of Oakfield, Alabama, Batavia, Elba, Pembroke, Genesee County; Barre, Orleans County

The original Central School District embraced the following school districts:

aist	ricts:		•	Date
Dist	trict	Town	County	Effective
UF	1	Oakfield	Genesee	6-23-49
	3	Oakfield	Genesee	6-23-49
č	6	Oakfield	Genesee	6-23-49
C C C	2	Oakfield	Genesee	6-23-49
		Elba	Genesee	
C	4	Oakfield	Genesee	6-23-49
		Barre	Orleans	
C	5	Oakfield	Genesee	6-23-49
		Batavia	Genesee	
		Elba	Genesee	
C	7	Oakfield	Genesee	6-23-49
		Barre	Orleans	
C	2	Alabama	Genesee	6-23-49
CCCCCCC	3	Alabama	Genesee	6-23-49
C	4	Alabama	Genesee	6-23-49
C	8	Alabama	Genesee	6-23-49
C	9	Alabama	Genesee	6-23-49
C	12	Alabama	Genesee	6-23-49
C	11	Alabama	Genesee	6-23-49
		Pembroke	Genesee	
C	13	Alabama	Genesee	6-23-49
		Batavia	Genesee	
		Oakfield	Genesee	
		Pembroke	Genesee	
C	10	Batavia	Genesee	6 - 23 - 49

The Reorganization Plan provides for the following central school combination:

CS 1 Oakfield (Oakfield-Alabama) Genesee CS 1 Elba (Elba) Genesee

Note: Part of CS 1 Oakfield, transferred to CS 1 Elba, effective August 9, 1952.

PAVILION SCHOOL DISTRICT No. 1

Address: Pavilion

Supervisory District Sole

County: Genesee

School Referred to: PAVILION CENTRAL SCHOOL

Date of Meeting: October 28, 1935 Date of Designation: November 6, 1935 Began Operating: School Year 1936-37

Vote: 405 For-38 Against-2 Blank or Void

Designation: Central School District No. 1 of the Towns of Pavilion, Bethany, Genesee County; Covington, Middlebury, Wyoming County; York, Livingston County

The original Central School District embraced the following school districts:

				Date
Dist	rict	Town	County	Effective
\mathbf{UF}	2	Pavilion	Genesee	11-6-35
		Covington	\mathbf{W} yoming	
C	1	Pavilion	Genesee	11-6-35
C	5	Pavilion	Genesee	11-6-35
С	6	Pavilion	Genesee	11-6-35
0000000	7	Pavilion	Genesee	11-6-35
Ç	10	Pavilion	Genesee	11-6-35
Ç	11	Pavilion	Genesee	11-6-35
С	1	Bethany	Genesee	11-6-35
		Pavilion	Genesee	
		Middlebury	\mathbf{W} yoming	
С	8	Bethany	Genesee	11-6-35
_		Pavilion	$\underline{\mathbf{Genesee}}$	
Ç	6	Covington	\mathbf{W} yoming	11-6-35
С	3	Covington	Wyoming	11-6-35
_		Pavilion	Genesee	
C	5	Covington	Wyoming	11-6-35
_		York	Livingston	
C	4	York	Livingston	11-6-35
_		Pavilion	Genesee	
С	11	Middlebury	$\underline{\mathbf{W}}$ yoming	11-6-35
		Covington	$\mathbf{W}\mathbf{yoming}$	

School districts have been annexed as follows:

С	2	Bethany	Genesee	10-25-47
		Stafford	Genesee	
C	5	Bethany	Genesee	10-25-47
		Stafford	Genesee	
C	10	Bethany	Genesee	10-25-47
		Stafford	Genesee	
C	4	Stafford	Genesee	10-25-47
		Pavilion	Genesee	

Dis	trict	Town	County	Date Effective
С	8	Covington	Wyoming	11-20-47
Ċ	9	Pavilion	Genesee	10-6-53
		Le Roy	Genesee	
С	9	Bethany	Genesee	7-1-54
С	8	Pavilion	Genesee	6-30-57
_		Caledonia	Livingston	

CS	1	Pavilion (Pavilion)	Genesee
ICS	1	Le Roy (Le Roy)	Genesee

PEMBROKE SCHOOL DISTRICT No. 2

Address: Corfu

Supervisory District Sole

County: Genesee

School Referred to: CORFU-EAST PEMBROKE CENTRAL SCHOOL

Date of Meeting: September 7, 1938 Date of Designation: September 8, 1938 Began Operating: School Year 1939-40

Vote: 532 For-228 Against-2 Blank or Void

Designation: Central School District No. 2 of the Towns of Pembroke,

Darien, Batavia, Alexander, Genesee County

The original Central School District embraced the following school districts:

				Date
Dist	trict	Town	County	Effective
UF	. 7	Pembroke	Genesee	9-8-35
		Darien	Genesee	
\mathbf{UF}	9	Batavia	Genesee	9-8-35
		Pembroke	Genesee	
C	2	Pembroke	Genesee	9-8-35
\mathbf{C}	3	Pembrok e	Genesee	9-8-35
C	4	Pembroke	Genesee	9-8-35
C	5	Pembroke	Genesee	9-8-35
00000000000000	6	Pembroke	Genesee	9 - 8-35
C	8	Pembroke	Genesee	9 - 8-35
C	9	Pembroke	Genesee	9-8 - 35
C	10	Pembroke	Genesee	9-8-35
C	11	Pembroke	Genesee	9-8-35
C	6	Batavia	Genesee	9-8-35
C	11	Batavia	Genesee	9-8 - 35
C	6	Darien	Genesee	9-8-35
C	10	Darien	Genesee	9-8-35
C	16	Darien	Genesee	9-8-35
C	5	Darien	Genesee	9-8 - 35
		Pembroke	Genesee	
C	9	Darien	Genesee	9-8-35
		Alexander	Genesee	
		Batavia	Genesee	
		Pembroke	Genesee	

SCHOOL DISTRICTS

OF

GREENE COUNTY

All boundary lines and school district numbers refer to existing conditions as of July 1, 1957.

Supervisory

District

Towns

- Athens, Catskill, Coxsackie, New Baltimore 1
- Ashland, Cairo, Durham, Greenville, Halcott, Hunter, Jewett, 2 Lexington, Prattsville, Windham

CAIRO SCHOOL DISTRICT No. 1

Address: Cairo County: Greene

Supervisory District No. 2

School Referred to: CAIRO CENTRAL SCHOOL

Date of Meeting: April 10, 1931 Date of Designation: April 16, 1931 Began Operating: School Year 1931-32

Vote: 210 For-57 Against-0 Blank or Void

Designation: Central School District No. 1 of the Towns of Cairo,

Durham, Athens, Catskill, Coxsackie, Greenville, Greene

County

The original Central School District embraced the following school districts:

n.		m	C 1	Date
Dist	rict	Town	County	${\it Effective}$
UF	1	Cairo	Greene	4-16-31
C	2	Cairo	Greene	4-16-31
C	3	Cairo	Greene	4-16-31
C	5	Cairo	Greene	4-16-31
C	б	Cairo	Greene	4-16-31
CCCC	7	Cairo	Greene	4-16-31
C	8	Cairo	Greene	4-16-31
C	4	Cairo	Greene	4-16-31
		Durham	Greene	
C	9	Cairo	Greene	4-16-31
		Durh am	Greene	
C	10	Cairo	Greene	4-1 6-31
		Athens	Greene	
C	11	Cairo	Greene	4-16-31
		Catskill	Greene	
C	11	Greenville	Greene	4-1 6-31
		Coxsackie	Greene	
C	14	Greenville	Greene	4-16- 31
		Cairo	Greene	

\mathbf{cs}	1	Cairo (Cairo)	Greene
\mathbf{cs}	1	Durham (Durham)	Greene
CS	1	Greenville (Greenville)	Greene

PROPOSED CENTRAL SCHOOL DISTRICT

CATSKILL, VILLAGE OF

CATSKILL SCHOOL DISTRICT No.

Address: Catskill County: Greene

Supervisory District No.

School Referred to:

Date of Meeting:

Date of Designation:

Began Operating:

Vote:

Designation:

The Reorganization Plan provides for a central school district to embrace the following school districts:

				Duie
Distr	ict	Town	County	Effective
IUF	1	Catskill (Catskill Village)	Greene	
UF	3	Catskill (Rowena Memorial)	Greene	
C	2	Catskill (High Falls)	Greene	
C	4	Catskill (Old Kings Road)	Greene	
C	- 5	Catskill (Kaaterskill)	Greene	
C	6	Catskill (Athens Flats)	Greene	
C	7	Catskill (Remsen)	Greene	
C	8	Catskill (Lawrenceville)	Greene	
C	9	Catskill (Red Brick)	Greene	
C	11	Catskill (Jefferson Heights)	Greene	
C	12	Catskill (Alsen)	Greene	
C	13	Catskill (Bethel Ridge)	Greene	
C	15		Greene	
C	10	Catskill (Leeds)	Greene	
		Athens	Greene	
C	14	Catskill (Cairo Corners)	Greene	
		Cairo	Greene	
C	3	Athens (Frenchs Corner)	Greene	
€	5	Athens (Green Lake)	Greene	
C	7	Athens (Athens 7)	Greene	
		Catskill `	Greene	

COXSACKIE SCHOOL DISTRICT No. 1

Address: Coxsackie

Supervisory District No. 1

County: Greene

School Referred to: COXSACKIE-ATHENS CENTRAL SCHOOL

Date of Meeting: June 30, 1947 Date of Designation: June 17, 1947 Began Operating: School Year 1947-48

Vote: 458 For-203 Against-4 Blank or Void

Designation: Central School District No. 1 of the Towns of Coxsackie,

Athens, New Baltimore, Cairo, Greene County

The original Central School District embraced the following school districts:

				Date
Dist	rict	Town	County	$\it Effective$
UF	1	Coxsackie	Greene	6-30-47
UF	1	Athens	Greene	6-30-47
\mathbf{UF}	2	Athens	Greene	6-30-47
C	4	Coxsackie	Greene	6-30-47
CCC	5	Coxsackie	Greene	6-30-47
Ç	7	Coxsackie	Greene	6-30 -4 7
C	8	Coxsackie	Greene	6-30-47
C	3	Coxsackie	Greene	6-30-47
		Athens	Greene	
C	6	Coxsackie	Greene	6-30-47
_		Athens	Greene	
C	9	Coxsackie	Greene	6-30-47
_		Cairo	Greene	
C	4	Athens	Greene	6-30-47
_		Coxsackie	Greene	
C	6	Athens	Greene	6-30-47
_		Coxsackie	Greene	
C	2	New Baltimore	Greene	6-30-47
C	7	New Baltimore	Greene	6-30-47
C	3	New Baltimore	Greene	6-30-47
_		Coxsackie	Greene	
C	11	New Baltimore	Greene	6-30-47
		Coxsackie	Greene	

DURHAM SCHOOL DISTRICT No. 1

Address: Durham

Supervisory District No. 2

County: Greene

School Referred to: DURHAM CENTRAL SCHOOL

Date of Meeting: July 8, 1930 Date of Designation: July 19, 1930 Began Operating: School Year 1930-31

Vote: 151 For-12 Against-0 Blank or Void

Designation: Central School District No. 1 of the Towns of Durham, Cairo, Greenville, Greene County; Rensselaerville, Albany County; Conesville, Schoharie County

The original Central School District embraced the following school districts:

					Date
Dis	trict	Town		County	$\pmb{\mathit{Effective}}$
С	2	Durham		Greene	7-19-30
C	3	Durham		Greene	7-19-30
C	4	Durham		Greene	7-19-30
C	5	Durham		Greene	7-19-30
С	6	Durham		Greene	7-19-30
C	7	\mathbf{Durham}		Greene	7-19-30
C	8	Durham		Greene	7-19-30
C	11	Durham		Greene	7-19-30
C	12	Durham		Greene	7-19-30
C	10	Durham		Greene	7-19-30
		Rensselaerville		Alban y	
		Conesville		Schoharie	
C	14	Durham		Greene	7-19-30
		Greenville		Greene	
C	15	Durham		Greene	7-19-30
		Rensselaerville		Albany	
C	16	Durham		Greene	7-19-30
		Cairo	من السيد مرسوداً	Greene	

School district has been annexed as follows:

C	5	Rensselaerville	Albany	8-23-47

CS	1	Durham (Durham)	Greene
CS	1	Cairo (Cairo)	Greene
CS	1	Greenville (Greenville)	Greene

GREENVILLE SCHOOL DISTRICT No. 1

Address: Greenville

Supervisory District No. 2

County: Greene

School Referred to: GREENVILLE CENTRAL SCHOOL

Date of Meeting: April 29, 1930 Date of Designation: May 13, 1930 Began Operating: School Year 1930-31

Vote: 351 For-23 Against-0 Blank or Void

Designation: Central School District No. 1 of the Towns of Greenville,
Durham, Coxsackie, New Baltimore, Cairo, Greene
County; Coeymans, Westerlo, Rensselaerville, New Scot-

land, Albany County

The original Central School District embraced the following school districts:

				Date
Dis	trict	Town	County	Effective
UF	4,	Greenville	Greene	5-13-30
		Greenville	Greene	5-13-30
C C C C	3 5	Greenville	Greene	5-13-30
C	9	Greenville	Greene	5-13-30
C	12	Greenville	Greene	5-13-30
C	1	Greenville	Greene	5-13-30
		Durham	Greene	
C	7	Greenville	Greene	5-13-30
		Coxsackie	Greene	
		New Baltimore	Greene	
C	10	Greenville	Greene	5-13-30
		Coxsackie	Greene	
		New Baltimore	Greene	
C	15	Greenville	Greene	5-13-30
		Cairo	Greene	
C	5	New Baltimore	Greene	5-13-30
		Greenville	Greene	
_		Coeymans	Albany	
C	2	Greenville	Greene	5-13-30
		Cairo	Greene	
~	_	Durham	Greene	
C	8	Greenville	Greene	5-13-30
~		Westerlo	Albany	
C	13	Greenville	Greene	5 - 13 -3 0
_	_	Westerlo	Albany	
C	б	Greenville	Greene	5-13-30
		New Baltimore	Greene	
		Westerlo	Albany	
C	,	Coeymans	Albany	
C	1	Rensselaerville	Albany	5-13-30
		Durham	Greene	

Dis	trict	Town	County	Date Effective
С	1	Westerlo Greenville	Albany Greene	5-13-30
С	13	Coeymans Westerlo	Albany Albany	5-13-30
С	12	Westerlo New Scotland	Albany Albany	5-13-30
С	4	Rensselaerville	Albany	5-13-30
C	2	Westerlo	Albany	5-13-30
C	14	Westerlo	Albany	5-13-30
C	15	Westerlo	Albany	5-13-30
С	17	Westerlo	Albany	5-13-30

School districts have been annexed as follows:

Down				
С	5	Westerlo	Albany	9-30-44
C	4	New Baltimore	Greene	10-21-46
C	6	New Baltimore	Greene	6-10-48
		Coxsackie	Greene	
С	2	Coxsackie	Greene	7-20-48
C	3	Westerlo	Albany	8-4-48
		Rensselaerville	Albany	
С	13	Rensselaerville	Albany	6-23-49
		Westerlo	Albany	
UF	16	Rensselaerville	Albany	6-23-49
		Berne	Albany	
C	2	Rensselaerville	Albany	11-20-50
С	3	Rensselaerville	Albany	8-31-51
C	10	New Baltimore	Greene	10-22-52
		Coeymans	Albany	

CS	1	Greenville (Greenville)	Greene
CS	1	Cairo (Cairo)	Greene
CS	1	Durham (Durham)	Greene

HUNTER SCHOOL DISTRICT No. 1 . Address: Tannersville

Supervisory District No. 2

County: Greene

School Referred to: HUNTER-TANNERSVILLE CENTRAL SCHOOL

Date of Meeting: April 29, 1931 Date of Designation: June 11, 1931 Began Operating: School Year 1931-32

Vote: 415 For-341 Against-0 Blank or Void

Designation: Central School District No. 1 of the Towns of Hunter,

Jewett, Lexington, Greene County

The original Central School District embraced the following school districts:

Dist	rict	Town	County	Date F#cetive
				Effective
UF	2	Hunter	Greene	6-11-31
UF	4	Hunter	Greene	6-11-31
UF	8	Hunter	Greene	6-11-31
C	3	Hunter	Greene	6-11-31
C	6	Hunter	Greene	6-11-31
C	7	Hunter	Greene	6-11-31
C	9	Hunter	Greene	6-11-31
C	10	Hunter	Greene	6-11-31
C	1	Jewett	Greene	6-11-31
C	3	Jewett	Greene	6-11-31
C	8	Jewett	Greene	6-11-31
C	1	Lexington	Greene	6-11-31
C	3	Lexington	Greene	6-11-31
C	4	Lexington	Greene	6-11-31
C	7	Lexington	Greene	6-11-31
C	8	Lexington	Greene	6-11-31
C	11	Lexington	Greene	6-11-31
C	13	Lexington	Greene	6-11-31
C	1	Hunter	Greene	6-11-31
		Jewett	Greene	
C	2	Jewett	Greene	6-11-31
		Lexington	Greene	

The Reorganization Plan provides for the addition of the following school district:

C 6 Lexington (North Lexington) Greene

WINDHAM SCHOOL DISTRICT No. 1 Address: Windham

Supervisory District No. 2 County: Greene

School Referred to: WINDHAM-ASHLAND-JEWETT CENTRAL SCHOOL

Date of Meeting: June 16, 1931 Date of Designation: June 30, 1931 Began Operating: School Year 1931-32

Vote: 355 For-208 Against-0 Blank or Void

Designation: Central School District No. 1 of the Towns of Windham, Jewett, Lexington, Ashland, Durham, Greene County

The original Central School District embraced the following school districts:


				Date
Dist	rict	Town	County	Effective
\mathbf{UF}	3	Windham	Greene	6-30-31
C	2	Windham	Greene	6-30-31
	6	Windham	Greene	6-30-31
С	7	Windham	Greene	6-30-31
C	8	Windham	Greene	6 - 30-31
C	4	Jewett	Greene	6-30-31
C	6	Jewett	Greene	6-30-31
C	7	Jewett	Greene	6-30-31
00000000	1	Ashland	Greene	6-30-31
C	2	Ashland	Greene	6-30-31
C	1	Windham	Greene	6 - 30-31
		Durham	Greene	
C	4	Windham	Greene	6-30-31
		Jewett	Greene	
C	5	Windham	Greene	6-30-31
		Jewett	Greene	
C	5	Jewett	Greene	6-30-31
		Lexington	Greene	
C	4,	Ashland	Greene	6-30-31
		Windham	Greene	

School districts have been annexed as follows:

C	3	Ashland	Greene	6-1-44
C	б	Ashland	Greene	6-1-44
C	5	Ashland	Greene	6-1-44
		Pratteville	Greene	

Note: The following common school districts have been left for inclusion in CS 1 Middletown (Margaretville), Delaware County:

1	Halcott (West Settlement)	Greene
2	Halcott (Church)	Greene
3	Halcott (Halcott Center);	Greene
4	Halcott (Johnson Hollow)	Greene



SCHOOL DISTRICTS

OF

HAMILTON COUNTY

All boundary lines and school district numbers refer to existing conditions as of July 1, 1957.

Supervisory

District

Towns

Sole

Arietta, Hope, Indian Lake, Inlet, Lake Pleasant, Long Lake, Morehouse Wells.

(For Town of Benson, see Fulton County.)

INDIAN LAKE SCHOOL DISTRICT No. 1 Address: Indian Lake

Supervisory District Sole County: Hamilton

School Referred to: INDIAN LAKE CENTRAL SCHOOL

Date of Meeting: July 21, 1928
Date of Designation: July 31, 1928
Began Operating: School Year 1928-29
Vote: 86 For—0 Against—0 Blank or Void

Designation: Central School District No. 1 of the Town of Indian Lake,

Hamilton County

The original Central School District embraced the following school districts:

				Date
Dist	rict	Town	County	$\it Effective$
\mathbf{UF}	1	Indian Lake	Hamilton	7 - 31-28
C	3	Indian Lake	Hamilton	7-31-28
C	4	Indian Lake	Hamilton	7-31-28
С	5	Indian Lake	Hamilton	7-31-28
C	7	Indian Lake	Hamilton	7-31-28

School districts have been annexed as follows:

С	2	Indian Lake	Hamilton	5-1-29
C	6	Indian Lake	Hamilton	5-1-29
C	8	Indian Lake	Hamilton	5-1-29

The Reorganization Plan provides for the addition of the following school district:

UF	2	Long Lake (Raquette Lake)	Hamilton
		Arietta	Hamilton

LAKE PLEASANT SCHOOL DISTRICT No. 1 Address: Speculator

Supervisory District Sole County: Hamilton

School Referred to: LAKE PLEASANT CENTRAL SCHOOL

Date of Meeting: August 3, 1926

Date of Designation: September 7, 1926
Began Operating: School Year 1927-28
Vote: 31 For—0 Against—0 Blank or Void

Designation: Central School District No. 1 of the Town of Lake Pleas-

ant, Hamilton County

The original Central School District embraced the following school districts:

				Date
Dist	rict	Town	County	${\it Effective}$
C	1	Lake Pleasant	Hamilton	9-7-26
C	2	Lake Pleasant	Hamilton	9-7 - 26
C	3	Lake Pleasant	Hamilton	9-7-26
C	4	Lake Pleasant	Hamilton	9-7-26
C	5	Lake Pleasant	Hamilton	9-7-26

The Reorganization Plan provides for the addition of the following school district:

C 1 Arietta (Piseco) Hamilton

The Reorganization Plan provides for the following central school combination:

CS 1 Lake Pleasant (Lake Pleasant) Hamilton
CS 1 Wells (Wells) Hamilton

LONG LAKE SCHOOL DISTRICT No. 1

Address: Long Lake

Supervisory District Sole

County: Hamilton

County

Hamilton

Date

Effective |

4-22-48

School Referred to: LONG LAKE CENTRAL SCHOOL

Date of Meeting: April 22, 1948

Date of Designation: November 25, 1947 Began Operating: School Year 1948-49

Vote: 165 For-4 Against-1 Blank or Void

Designation: Central School District No. 1 of the Towns of Long Lake,

Arietta, Hamilton County

The original Central School District embraced the following school district:

District Town
UF 1 Long Lake

Arietta Hamilton

WELLS SCHOOL DISTRICT No. 1

Address: Wells

Supervisory District Sole

County: Hamilton

School Referred to: WELLS CENTRAL SCHOOL

Date of Meeting: June 5, 1926

Date of Designation: June 25, 1926 Began Operating: School Year 1926-27

Vote: 27 For-0 Against-0 Blank or Void

Designation: Central School District No. 1 of the Town of Wells, Hamil-

ton County

The original Central School District embraced the following school

district: District

IIF 2

DateTownCounty Effective . Wells Hamilton 6-25-26

School district has been annexed as follows:

3 Hope Hamilton

10-1-36

The Reorganization Plan provides for the following central school combination:

Wells (Wells) 1

Hamilton

Lake Pleasant (Lake Pleasant) Hamilton

Note: C 1 Inlet (Inlet) has been left for inclusion in the proposed central school of 1 Webb (Old Forge), Herkimer County.

Note: C 2 Morehouse (Hoffmeister) and C 3 Morehouse (Mountain Home) have been left for inclusion in CS 3 Newport (Poland), Herkimer County.

Note: C 5 Hope (Hope Falls) has been left for inclusion in CS 1 Northampton (Northville), Fulton County.



SCHOOL DISTRICTS

OF

HERKIMER COUNTY

All boundary lines and school district numbers refer to existing conditions as of July 1, 1957.

Supervisory District

Towns

- Columbia, Danube, Frankfort, German Flatts, Litchfield, Manheim, Stark, Warren, Winfield
- 2 Fairfield, Herkimer, Little Falls, Newport, Norway, Ohio, Russia, Salisbury, Schuyler, Webb

FAIRFIELD SCHOOL DISTRICT No. 2

Address: Middleville

Supervisory District No. 2

County: Herkimer

School Referred to: WEST CANADA VALLEY CENTRAL SCHOOL

Date of Meeting: June 16, 1938 Date of Designation: June 23, 1938 Began Operating: School Year 1938-39

Vote: 461 For-264 Against-0 Blank or Void

Designation: Central School District No. 2 of the Towns of Fairfield,

Newport, Norway, Schuyler, Herkimer, Herkimer County;

Deerfield, Oneida County

The original Central School District embraced the following school districts:

				Date
Dist	trict	Town	County	${\it Effective}$
UF	5	Fairfield	Herkimer	6-23-38
		Newport	Herkimer	
UF	1	Newport	Herkimer	6-23-38
C	6	Fairfield	Herkimer	6-23-38
000000	7	Fairfield	Herkimer	6-23-38
C	8	Fairfield	Herkimer	6-23-38
C	10	Fairfield	Herkimer	6-23-38
C	11	Fairfield	Herkimer	6-23-38
C	4	Fairfield	Herkimer	6-23-38
		Newport	Herkimer	
C	2	Fairfield	Herkimer	6-23-38
		Norway	Herkimer	
C	2	Newport	Herkimer	6-23-38
C	4	Newport	Herkimer	6-23-38
C	5*	Newport	Herkimer	6-23-38
		Deerfield	Oneida	
C	6	Newport	Herkimer	6-23-38
		Schuyler	Herkimer	
C C C	4	Norway	Herkimer	6-23 - 38
C	5	Norway	Herkimer	6-23-38
C .	1	Norway	Herkimer	6-23-38
		Newport	Herkimer	
_		Fairfield	Herkimer	
C	2	Norway	Herkimer	6-23-38
		Newport	Herkimer	
C C	9	Schuyler	Herkimer	6-23-38
C	7	Herkimer	Herkimer	6-2 3-38
_		Newport	Herkimer	
C	11	Herkimer	Herkimer	6-23-3 8
		Newport	Herkimer	

^{*} All property in town of Deerfield transferred to Newport Central School District by alteration of boundary, September 20, 1938.

School districts have been annexed as follows:

Distr	ict	Town	County	Date Effective
C	6	Herkimer	Herkimer	8-23-39
Č	8	Norway	Herkimer	10-1-42
Ċ	9	Norway	Herkimer	10-1-42
C	2			
(Par	t of)	Russia	Herkimer	6-30-43
Ċ	8	Schuyler	Herkime r	11-7-47

CS	2	Fairfield (West Canada Valley) Herkimer
CS	3	Newport (Poland)	Herkimer

INDEPENDENT CENTRAL SCHOOL DISTRICT

FRANKFORT, VILLAGE OF

FRANKFORT SCHOOL DISTRICT No. 2 Address: Frankfort Independent Village Superintendency County: Herkimer

School Referred to: FRANKFORT CENTRAL SCHOOL

Date of Meeting: April 30, 1954 Date of Designation: April 5, 1954 Began Operating: School Year 1954-55

Vote: 1,178 For-209 Against-28 Blank or Void

Designation: Central School District No. 2 of the Towns of Frankfort.

Schuyler, Herkimer County

The original Central School District embraced the following school districts:

				Date
District		Town	County	Effective
IUF	9	Frankfort (Frankfort Village)	Herkimer	4-30-54
C	2	Frankfort	Herkimer	4-30-54
C	3	Frankfort	Herkimer	4-30-54
C	5	Frankfort	Herkimer	4-30-54
C	6	Frankfort	Herkimer	4-30-54
C	7	Frankfort	Herkimer	4-30-54
C	8	Frankfort	Herkimer	4-30-54
C	12	Frankfort	Herkimer	4-30-54
C	2	Schuyler	Herkimer	4-30-54
C	3	Schuyler	Herkimer	4-30-54
C	4	Schuyler	Herkimer	4-30-54
С	10	Schuyler	Herkimer	4-30-54

School districts have been annexed as follows:

C		Frankfort	Herkimer	9-29-56
C	15	Frankfort	Herkimer	9-29-56

INDEPENDENT CENTRAL SCHOOL DISTRICT

ILION, VILLAGE OF

GERMAN FLATTS SCHOOL DISTRICT No. 1

Address: Ilion

Independent Village Superintendency

County: Herkimer

School Referred to: ILION CENTRAL SCHOOL

Date of Meeting: May 25, 1954
Date of Designation: May 5, 1954
Began Operating: School Year 1954-55

Vote: 1,316 For-63 Against-14 Blank or Void

Designation: Central School District No. 1 of the Towns of German

Flatts, Frankfort, Herkimer, Schuyler, Herkimer County

The original Central School District embraced the following school districts:

Distric	ct	Town	County	Effective
IUF	1	German Flatts (Ilion Village) Frankfort	Herkimer Herkimer	5-25-54
IUF	1	Frankfort German Flatts	Herkimer Herkimer	5-25-54
С	3	Herkimer Schuyler	Herkimer Herkimer	5-25-54

GERMAN FLATTS SCHOOL DISTRICT No. 2 Address: Mohawk

Supervisory District No. 1 County: Herkimer

School Referred to: MOHAWK CENTRAL SCHOOL

Date of Meeting: May 26, 1937 Date of Designation: June 4, 1937 Began Operating: School Year 1937-38

Vote: 363 For-264 Against-9 Blank or Void

Designation: Central School District No. 2 of the Towns of German

Flatts, Little Falls, Columbia, Herkimer County

The original Central School District embraced the following school districts:

				Date
Dist	rict	Town	County	Effective
UF	2	German Flatts	Herkimer	6-4-37
C	3	German Flatts	Herkimer	6-4-37
C	4	German Flatts	Herkimer	6-4-37
C C C	6	German Flatts	Herkimer	6-4-37
C	5	German Flatts	Herkimer	6-4-37
		Little Falls	$\mathbf{Herkimer}$	
C	9	German Flatts	$\mathbf{Herkimer}$	6-4-37
		Little Falls	Herkimer	
C	8	German Flatts	Herkimer	6-4-37
		Columbia	Herkimer	
C	б	Little Falls	$\mathbf{Herkimer}$	6-4-37
_		German Flatts	${f Herkimer}$	
C	7	Columbia	Herkimer	6-4-37
C	12	Columbia	${f Herkimer}$	6-4-37
C	8	Columbia	Herkimer	6-4-37
_		German Flatts	Herkimer	
C	10	Columbia	Herkimer	6-4-37
_		German Flatts	Herkimer	
C	11	Columbia	Herkimer	6-4-37
		German Flatts	Herkimer	

. . 1 . .

INDEPENDENT CENTRAL SCHOOL DISTRICT

HERKIMER, VILLAGE OF

HERKIMER SCHOOL DISTRICT No. 1

Address: Herkimer

Independent Village Superintendency

County: Herkimer

School Referred to: HERKIMER CENTRAL SCHOOL

Date of Meeting: June 2, 1955

Date of Designation: May 16, 1955 Began Operating: School Year 1955-56

Vote: 1,122 For-112 Against-19 Blank or Void

Designation: Central School District No. 1 of the Towns of Herkimer,

Little Falls, Herkimer County

The original Central School District embraced the following school districts: Date

5-2-55
6-2-55
5-2-55
6-2 - 55
6-2-55
5-2-5 5
5 -2- 55

LITTLE FALLS, CITY OF

LITTLE FALLS CITY SCHOOL DISTRICT Address: Little Falls

County: Herkimer

School Referred to: LITTLE FALLS CENTRAL SCHOOL

Date of Meeting: May 27, 1953 Date of Designation: May 6, 1953

City Superintendency

Began Operating: School Year 1953-54

Vote: 1,284 For-421 Against-2 Blank or Void

Designation: City School District of the City of Little Falls

The original Central School District embraced the following school districts:

				Date
	trict	Town	County	$\it Effective$
Litt	le Fall	ls, City of	Herkimer	5-27-53
C	1	Little Falls	Herkimer	5-27-53
		Herkimer	Herkimer	
C	3	Little Falls	Herkimer	5-27-53
		Danube	Herkimer	
C	4	Little Falls	Herkimer	5-27-53
		Danube	Herkimer	
C	7	Little Falls	Herkimer	5-27-53
		Fairfield	Herkimer	
CCCCC	2	Danube	Herkimer	5-27-53
Č	4,	Danube	Herkimer	5-27-53
C	5	Danube	Herkimer	5-27-53
C	9	Danube	Herkimer	5-27-53
C	10	Danube	Herkimer	5-27-53
		Little Falls	Herkimer	
_		Stark	Herkimer	
CCCC	6	Manheim	Herkimer	5-27 -53
Č	8	Manheim	Herkimer	5-27-53
Č	9	Manheim	Herkimer	5-27-53
C	4	Manheim	Herkimer	5-27-53
		Little Falls	Herkimer	
_	_	Fairfield	Herkimer	
C	1	Fairfield	Herkimer	5-27-53
		Herkimer	Herkimer	
~		Little Falls	Herkimer	
C	9	Fairfield	Herkimer	5-27-53
		Manheim	Herkimer	2 = 30

MANHEIM SCHOOL DISTRICT No. 2

Address: Dolgeville

Supervisory District No. 1

County: Herkimer

School Referred to: DOLGEVILLE CENTRAL SCHOOL

Date of Meeting: May 4, 1942
Date of Designation: July 24, 1942
Began Operating: School Year 1942-43

Vote: 436 For-52 Against-4 Blank or Void

Designation: Central School District No. 2 of the Towns of Manheim, Salisbury, Herkimer County; Oppenheim, Fulton County

The original Central School District embraced the following school districts:

			Date
rict	Town	County	$\it Effective$
2	Manheim	Herkimer	7-24-42
	Oppenheim	Fulton	
5	Manheim	Herkimer	7-24-42
2	Salisbury	Herkimer	7-24-42
3	Salisbury	Herkimer	7 - 24 - 42
5	Salisbury	Herkimer	7-24-42
7	Salisbury	Herkimer	7-24-4 2
10	Salisbury	Herkimer	7-24-42
1	Salisbury	Herkimer	7-24-4 2
	Manheim	Herkimer	
6	Salisbury	Herkimer	7-24-4 2
	Manheim	Herkimer	
	5 2 3 5 7 10 1	2 Manheim Oppenheim 5 Manheim 2 Salisbury 3 Salisbury 5 Salisbury 7 Salisbury 10 Salisbury 1 Salisbury Manheim 6 Salisbury	2 Manheim Oppenheim Fulton 5 Manheim Herkimer 2 Salisbury Herkimer 3 Salisbury Herkimer 7 Salisbury Herkimer 10 Salisbury Herkimer 1 Salisbury Herkimer 1 Salisbury Herkimer Herkimer Herkimer Herkimer Herkimer Herkimer Herkimer Herkimer Herkimer

CS	2	Manheim (Dolgeville)	Herkimer
CS	1	Oppenheim (Oppenheim-	
		Êphratah)	Fulton
CS	1	Stratford	Fulton

NEWPORT SCHOOL DISTRICT No. 3

Address: Poland

Supervisory District No. 2

County: Herkimer

School Referred to: POLAND CENTRAL SCHOOL

Date of Meeting: June 18, 1934

Date of Designation: June 28, 1934

Began Operating: School Year 1934-35

Vote: 469 For-147 Against-0 Blank or Void

Designation: Central School District No. 3 of the Towns of Newport, Russia, Norway, Ohio, Salisbury, Webb, Herkimer

County; Deerfield, Oneida County

The original Central School District embraced the following school districts:

	trict	Town	County	D ate Effective
UF	8	Newport	Herkimer	6-28-34
OI.	U	Russia	Herkimer	0-20-09
С	3	Newport	Herkimer	6-28-34
č	3	Norway	Herkimer	6-28-34
C C	3 7	Norway	Herkimer	
u	•	Ohio	Herkimer	6-28-34
С	1	Ohio	Herkimer	6 00 24
u	7	Salisbury	Herkimer Herkimer	6-28-34
С	5	Ohio		6 00 04
u	Э		Herkimer	6-28-34
C	0	Salisbury	Herkimer	6.00.04
Č	2 3	Ohio	Herkimer	6-28-34
C		Ohio	Herkimer	6-28-34
Č	4	Ohio	Herkimer	6-28-34
Č	8	Ohio	Herkimer	6-28-34
C	9	Ohio	Herkimer	6-28-34
_		\mathbf{W} ebb	Herkimer	
Č	5	Russia	Herkimer	6-28-34
C	6	Russia	Herkimer	6-28-34
Ç	7	Russia	Herkimer	6-28-34
CCCCCC	9	Russia	Herkimer	6-28-34
C	10	Russia	Herkimer	6-28-34
C	12	Russia	Herkimer	6-28-34
C	15	Russia	Herkimer	6 28-34
		Norway	Herkimer	
		Ohio	Herkimer	
C	10	Deerfield	Oneida	6-28-34
Sch	h loo.	stricts have been appeared as follows.		

School districts have been annexed as follows:

C C	11	Russia	Herkimer	12-1-34
(Pa	rt of)	Russia	Herkimer	6-30 -4 3

Distri	ict	Town	County	Date Effective
C	7	Deerfield	Oneida	4-2-45
Č	6	Ohio	Herkimer	10-1-45
Ü		Russia	Herkimer	
C	4	Deerfield	Oneida	9-25-48

The Reorganization Plan provides for the addition of the following school districts:

C 2 Morehouse (Hoffmeister) Hamilton C 3 Morehouse (Mountain Home) Hamilton

The Reorganization Plan provides for the following central school combination:

CS 3 Newport (Poland) Herkimer CS 2 Fairfield (West Canada Valley) Herkimer

STARK SCHOOL DISTRICT No. 1 Address: Van Hornesville

Supervisory District No. 1 County: Herkimer

School Referred to: VAN HORNESVILLE CENTRAL SCHOOL

Date of Meeting: May 1, 1931
Date of Designation: June 18, 1931
Began Operating: School Year 1931-32

Vote: 151 For-24 Against-0 Blank or Void

Designation: Central School District No. 1 of the Towns of Star, Little

Falls, Herkimer County; Minden, Montgomery County;

Springfield, Otsego County

The original Central School District embraced the following school districts:

	Date
t Town	County Effective
Stark	Herkimer $6-18-31$
	Herkimer 6-18-31
Stark	Herkimer 6-18-31
	Herkimer 6-18-31
' Stark	Herkimer 6-18-31
	Herkimer $6-18-31$
	Herkimer $6-18-31$
	Herkimer 6-18-31
_	Herkimer
	Herkimer 6-18-31
	Montgomery
	Otsego 6-18-31
Stark	Herkimer
	Stark

School districts have been annexed as follows:

С	5	Springfield	Otsego	7-1-32
C		Warren	Herkimer	
Č	4	Warren	Herkimer	8-15-32
C	5	Warren	Herkimer	8-15-32
C	1	Warren	Herkimer	10-1-32
		German Flatts	Herkimer	-0 - 02
C	11	Warren	Herkimer	9-15-32
		Columbia	Herkimer	7 10 02
С	7	Danube	Herkimer	10-15-36
		Stark	Herkimer	10-10-00
C	5	Little Falls	Herkimer	9-25-37
		German Flatts	Herkimer	, 200.
		Stark	Herkimer	
C	2	Warren	Herkimer	9-22-39
		German Flatts	Herkimer	<i>y-22-07</i>
C	3	Warren	Herkimer	9-26-40
				0 20

Distric	: Town	County	Effective .
CS CS	Stark (Van Hornesville) Springfield (Springfield) Richfield (Richfield Springs)	Herkimer Otsego Otsego	

PROPOSED CENTRAL SCHOOL DISTRICT

WEBB SCHOOL DISTRICT No.

Address:

Supervisory District No.

County: Herkimer

School Referred to:

Date of Meeting:

Date of Designation:

Began Operating:

Vote:

Designation:

The Reorganization Plan provides for a Central School District to embrace the following school districts:

District Town County Effective
UF 1 Webb (Town of Webb) Herkimer

C 1 Inlet (Inlet) Hamilton

WINFIELD SCHOOL DISTRICT No. 1

Address: West Winfield

Supervisory District No. 1 County: Herkimer

School Referred to: WEST WINFIELD CENTRAL SCHOOL

Date of Meeting: June 25, 1931
Date of Designation: July 25, 1931
Began Operating: School Year 1931-32

Vote: 144 For-16 Against-0 Blank or Void

Designation: Central School District No. 1 of the Towns of Winfield,

Litchfield, Columbia, Herkimer County; Plainfield, Richland, Exeter, Otsego County; Bridgewater, Paris, Oneida

County; Brookfield, Madison County

The original Central School District embraced the following school districts:

			•	Date
District		Town	County	Effective
UF	4	\mathbf{W} infield	Herkimer	7-25-31
		Bridgewater	Oneida	
UF	8	Plainfield	Otsego	7-25-31
		Brookfield	Madison	
C	2	Winfield	Herkimer	7-25-31
Ċ	2 5	Winfield	Herkimer	7-25-31
Č	6	Winfield	Herkimer	7-25-31
Č	7	Winfield	Herkimer	7 -25-31
Č	8	Litchfield	Herkimer	7-25-31
C	3	Plainfield	Otsego	7-25-31
00000000	4	Plainfield	Otsego	7- 25-31
C	9	Plainfield	Otsego	7-25-31
С	1	Winfield	Herkimer	7- 25-31
		Plainfield	Otsego	
С	3	Winfield	Herkimer	7-25-31
		Richland	Otsego	
С	9	Winfield	Herkimer	7 -25-31
		Litchfield	Herkimer	
		Columbia	Herkimer	
C	10	Winfield	Herkimer	7-25-31
		Columbia	Herkimer	
С	11	Winfield	Herkimer	7-25-31
		Litchfield	Herkimer	
С	1	Plainfield	Otsego	7-25-31
		Exeter	Otsego	
С	2	Plainfield	Otsego	7-25-31
		Richland	Otsego	
		Winfield	Herkimer	
С	11	Plainfield	Otsego	7-25-31
		Bridgewater	Oneida	
		Winfield	Herkimer	

		•		Date
Dist	rict	Town	County	$\it Effective$
C	6	Exeter	Otsego	7-25-31
		Plainfield	Otsego	
C	б	Richland	Otsego	7-25-31
		Plainfield	Otsego	
C	9	Bridgewater	Oneida	7-25-31
		Paris	Oneida	
		Winfield	Herkimer	
Sch	ool d	istricts have been anne	xed as follows:	
C	3	Columbia	Herkimer	7-1-38
C	4	Columbia	Herkimer	7-1-38
C	5	Richland	Herkimer	9-1-38
		\mathbf{W} infield	Herkime r	
		Columbia	Herkimer	
C	9	Litchfield	Herkimer	7-1-39
CCCC	5	Litchfield	Herkimer	7 - 1 - 40
C	7	Litchfield	Herkimer	7-1-40
C	2	Litchfield	Herkimer	8-15-42
		Frankfort	Herkimer	
C	6	Litchfield	Herkimer	11-15-42
		Frankfort	Herkimer	
C	7	Exeter	Otsego	9-15-44
C	1	Litchfield	Herkimer	10-1-45

\mathbf{CS}	1	Winfield (West Winfield)	Herkimer
\mathbf{CS}	12	Brookfield (Leonardsville)	Madison
\mathbf{CS}	1	Bridgewater (Bridgewater)	Oneida

Note: C 10 Ohio (North Lake) and Webb has been left for inclusion in CS 10 Forestport (Forestport), Oneida County.

Note: C 7 Schuyler (Schuyler 7) has been left for inclusion in CS 2 Whitestown (Whitesboro), Oneida County.

Note: C 8 Russia (Wheelertown), Ohio and Remsen (Oneida County), has been left for inclusion in CS 1 Remsen (Remsen), Oneida County.

SCHOOL DISTRICTS

OF

JEFFERSON COUNTY

All boundary lines and school district numbers refer to existing conditions as of July 1, 1957.

Supervisory

District

Towns

- 1 Champion, Le Ray, Lorraine, Rodman, Rutland, Watertown, Wilna, Worth
- 2 Alexandria, Antwerp, Orleans, Pamelia, Philadelphia, Theresa
- 3 Adams, Brownville, Cape Vincent, Clayton, Ellisburg, Henderson, Hounsfield, Lyme

ADAMS SCHOOL DISTRICT No. 1

Address: Adams Center

Supervisory District No. 3

County: Jefferson

School Referred to: ADAMS CENTER CENTRAL SCHOOL

Date of Meeting: December 8, 1925 Date of Designation: December 21, 1925 Began Operating: School Year 1926-27

Vote: 199 For-17 Against-0 Blank or Void

Designation: Central School District No. 1 of the Towns of Adams, Rodman, Jefferson County

The original Central School District embraced the following school districts:

Dist	rict	Town	County	Date Effective
UF C C C C	1 3 4 6 7 8	Adams Adams Adams Adams Adams Adams	Jefferson Jefferson Jefferson Jefferson Jefferson Jefferson	12-21-25 12-21-25 12-21-25 12-21-25 12-21-25 12-21-25
CCCC	9 10 1 6	Adams Adams Rodman Rodman	Jefferson Jefferson Jefferson Jefferson	12-21-25 12-21-25 12-21-25 12-21-25

School districts have been annexed as follows:

С	2	Adams Hounsfield	Jefferson Jefferson	9-15-31
C	6	Adams	Jefferson	9-10-37
C	2	Rodman	Jefferson	10-22-37
C	11	Watertown	Jefferson	12-5-37
C	8	Rodman	Jefferson	12-5-37
C	12	Watertown	Jefferson	12-5-37
C	4,	Watertown	Jefferson	11-13-52
_		Rodman	Jefferson	
C	5	Rodman	Jefferson	11-15-52
~	_	Pinckney	Lewis	
C	3	Rodman	Jefferson	7-1-53
C	4	Rodman	Jefferson	7-1-53
C	1	Rodman	Jefferson	7-1-53
_	_	Watertown	Jefferson	
C	8	Rutland	Jefferson	7-1-53
C	1	Watertown	Jefferson	7-1-53
^		Rutland	Jefferson	
C	3	Watertown	Jefferson	7-1-53
C	10	Watertown	Jefferson	7-8-53

The Reorganization Plan provides for the addition of the following school districts:

				Date
Dist	trict	Town	County	Effective
UF	3	Adams (Adams)	Jefferson	
		Ellisburg	Jefferson	
C	4	Adams (Lisk Bridge)	Jefferson	
		Lorraine	Jefferson	,
		Rodman	Jefferson	
C	3	Ellisburg (Giddingsville)	Jefferson	
C	3 3	Lorraine (Lorraine Village)	Jefferson	
C	2	Lorraine (Gould)	Jefferson	
		Rodman	Jefferson	
C	8	Lorraine (Waterville)	Jefferson	
		Worth	Jefferson	
C	11	Lorraine (Maple Grove)	Jefferson	
		Worth	Jefferson	
C	13	Lorraine (Oneil)	Jefferson	
		Worth	Jefferson	
C	10	Rodman (Tremains Corners)	Jefferson	
C	11	Rodman (Babbitts Corners)	Jefferson	
C	7	Rodman (Ross Corners)	Jefferson	
		Lorraine	Jefferson	
C	1	Worth (Worthville)	Jefferson	
C	$\frac{2}{3}$	Worth (Stears Corners)	Jefferson	
\mathbf{c}	3	Worth (Greenley)	Jefferson	
C C C C	4 5	Worth (Worth Center)	Jefferson	
	5	Worth (Diamond)	Jefferson	
\mathbf{c}	7	Worth (Seven by Nine)	Jefferson	

CS	1	Adams (Adams)	Jefferson
CS	1	Ellisburg (Mannsville Manor)	Jefferson
CS	2	Ellisburg (Belleville)	Jefferson
CS	8	Henderson (Henderson)	Jefferson

ALEXANDRIA SCHOOL DISTRICT No. 2 Address: Alexandria Bay Supervisory District No. 2 County: Jefferson

County; J

School Referred to: ALEXANDRIA CENTRAL SCHOOL

Date of Meeting: June 1, 1945

Date of Designation: April 30, 1945 Began Operating: School Year 1945-46

Vote: 356 For-183 Against-7 Blank or Void

Designation: Central School District No. 2 of the Town of Alexandria, Jefferson County

The original Central School District embraced the following school districts:

Dis	trict	Town	County	$egin{array}{c} Date \ Effective \end{array}$
\mathbf{UF}	5	Alexandria	Jefferson	6-1-45
C	2	Alexandria	Jefferson	6-1-45
C	3	Alexandria	$\operatorname{Jefferson}$	6-1-45
C	7	Alexandria	Jefferson	6-1-45
C	9	Alexandria	Jefferson	6-1-45
C	11	Alexandria	Jefferson	6-1-45
C	12	Alexandria	Jefferson	6-1-45
C	13	Alexandria	Jefferson	6-1-45
C	16	Alexandria	Jefferson	6-1-45
C	17	Alexandria	Jefferson	6-1-45
C	18	Alexandria	Jefferson	6-1-45
C	19	Alexandria	Jefferson	6 - 1 - 45
C	21	Alexandria	Jefferson	6-1-45

School district has been annexed as follows:

С	20	Alexandria Theresa Orleans	Jefferson Jefferson Jefferson	8-20-55

The Reorganization Plan provides for the addition of the following school districts:

UF	15	Alexandria (Redwood)	Jefferson
_	_	Theresa	Jefferson
C	1	Alexandria (Alexandria 1)	Jefferson
C	4	Alexandria (Schnaubers	g on our box
		Corners)	Jefferson
C	6	Alexandria (Alexandria 6)	Jefferson
C	14	Alexandria (Jewetts Corners)	Jefferson
C	23	Alexandria (Alexandria 23)	Jefferson
-		Hammond	
		mond	St. Lawrence

ANTWERP SCHOOL DISTRICT No. 1 Address: Philadelphia

Supervisory District No. 2 County: Jefferson

School Referred to: INDIAN RIVER CENTRAL SCHOOL

Date of Meeting: June 30, 1955 Date of Designation: June 6, 1955 Began Operating: School Year 1955-56

Vote: 656 For-458 Against-14 Blank or Void

Designation: Central School District No. 1 of the Towns of Antwerp, Theresa, Le Ray, Philadelphia, Pamelia, Alexander, Orleans, Jefferson County; Rossie, St. Lawrence County

The original Central School District embraced the following school districts:

				Date
Dist	rict	Town	County	Effective
UF	1	Antwerp	Jefferson	6-30-55
UF	3	Philadelphia	Jefferson	6-30-55
		Le Ray	Jefferson	
UF	1	Theresa	Jefferson	6-30-55
		Antwerp	Jefferson	
UF	3	Le Ray	Jefferson	6-30-55
C	2	Antwerp	Jefferson	6-30 - 55
C	3	Antwerp	Jefferson	6-30-55
C	4,	Antwerp	Jefferson	6-30-55
C	6	Antwerp	Jefferson	6-30-55
C	13	Antwerp	Jefferson	6-30-55
C	15	Antwerp	Jefferson	6-30-55
00000000	16	Antwerp	Jefferson	6-30-55
С	17	Antwerp	Jefferson	6-30-55
C	7	Antwerp	Jefferson	6-30-55
		Theresa	Jefferson	
		Rossie	St. Lawrence	
C	9	Antwerp	Jefferson	6-30-55
		Philadelphia	Jefferson	
C	12	Antwerp	Jefferson	6-30-55
_		Rossie	St. Lawrence	
C	19	Antwerp	Jefferson	6 - 30-55
_		Theresa	Jefferson	
Č	8	Philadelphia	Jefferson	6-30-55
C C C	9	Philadelphia	Jefferson	6-30-55
C	4	Philadelphia	Jefferson	6-30-55
_		Le Ray	Jefferson	
C	6	Philadelphia Philadelphia	Jefferson	6-30-55
_	_	Antwerp	Jefferson	
C	7	Philadelphia	Jefferson	6-30-55
~	_	Theresa	Jefferson	
C	5	Theresa	Jefferson	6 - 30-55

			Date
Dis	trict	Town County	Effective
С	б	Theresa Jefferson	6-30-55
C	12	Theresa Jefferson	6-30-55
С	2	Theresa Jefferson	6-30-55
		Alexandria Jefferson	
С	3	Theresa Jefferson	6-30-55
		Alexandria Jefferson	
C	4	Theresa Jefferson	6-30-55
		Antwerp Jefferson	
C	7	Theresa Jefferson	6-30-55
		Le Ray Jefferson	
C	8	Theresa Jefferson	6-30-55
		Rossie St. Lawrence	
C	13	Theresa Jefferson	6-30-55
		Philadelphia Jefferson	
		Le Ray Jefferson	
C	14	Theresa Jefferson	6-30-55
		Philadelphia Jefferson	
Č	_ 1	Le Ray Jefferson	6-30-55
Č	12	Le Ray Jefferson	6-30-55
Č	13	Le Ray Jefferson	6-30-55
00000	14	Le Ray Jefferson	6-30-55
C	2	Le Ray Jefferson	6-30-55
_	-	Pamelia Jefferson	
С	7	Le Ray Jefferson	6-30-55
_	10	Theresa Jefferson	
С	10	Le Ray Jefferson	6-30-55
		Theresa Jefferson	
C	1 6	Philadelphia Jefferson	
C	15	Le Ray Jefferson	6-30-55
С	10	Philadelphia Jefferson	
Č	10 3	Pamelia Jefferson	6-30-55
C	3	Pamelia Jefferson	6-30-55
С	9	Le Ray Jefferson	
U	9	Pamelia Jefferson Le Ray Jefferson	6-30-55
С	6		C 20 55
C	U		6-30-55
		Orleans Jefferson	

BROWNVILLE SCHOOL DISTRICT No. 1 Address: Brownville

Supervisory District No. 3 County: Jefferson

School Referred to: BROWNVILLE-GLEN PARK CENTRAL SCHOOL

Date of Meeting: May 20, 1941
Date of Designation: June 21, 1941
Began Operating: School Year 1941-42

Vote: 375 For-305 Against-10 Blank or Void

Designation: Central School District No. 1 of the Towns of Brownsville,

Pamelia, Hounsfield, Watertown, Jefferson County

The original Central School District embraced the following school districts:

				Date
Dis	trict	Town	County	Effective
C	1	Brownville	Jefferson	6.21.41
		Pamelia	Jefferson	
С	2	Brownville	Jefferson	6 - 21 - 41
		Pamelia	Jefferson	
C	3	Brownville	Jefferson	6-21-41
C	4	Brownville	Jefferson	6-21-41
C	6	Brownville	Jefferson	6 - 21 - 41
C	18	Brownville	Jefferson	6-21-41
C	1	Pamelia	Jefferson	6-21-41
$^{C}_{C}$	2	Pamelia	Jefferson	6-21-41
C	4	Pamelia .	Jefferson	6 - 21 - 41
C	5	Pamelia	Jefferson	6-21-41
C	7	Pamelia	Jefferson	6-21-41
C	8	Pamelia	Jefferson	6-21-41
C	11	Pamelia	Jefferson	6-21-41
C	15	Hounsfield	Jefferson	6-21-41
		Watertown	${f J}$ efferson	

School districts have been annexed as follows:

COLL	oor a	Hallicia make neem annexed as tomona	•	
UF	7	Brownville	Jefferson	8-4-54
C	8	Brownville	Jefferson	8-4-54
C	17	Brownville	Jefferson	8-4-54
C	9	Brownville	Jefferson	8-26-54
C	5	Brownville	Jefferson	8-31 -54
C	10	Brownville	Jefferson	8-31 -54
C	13	Brownville	Jefferson	8-31-54
C	11	Brownville	Jefferson	10-6-54
C	14	Brownville	Jefferson	10-6-54
		Lyme	Jefferson	

The Reorganization Plan provides for the addition of the following school districts:

C	$1\dot{2}$	Brownville (She	rwin Bay) Jefferson	ı
C	13	Hounsfield (Lod		ı

Distr	ict	Town	County	Effective
CS	1	Brownville (Brownville- Glen Park)	Jefferson	~ ,
CS	1	Hounsfield (Hounsfield)	Jefferson	

CAPE VINCENT SCHOOL DISTRICT No. 1 Address: Cape Vincent

Supervisory District No. 3 County: Jefferson

School Referred to: CAPE VINCENT CENTRAL SCHOOL

Date of Meeting: September 21, 1938 Date of Designation: September 23, 1938 Began Operating: School Year 1939-40

Vote: 435 For-199 Against-4 Blank or Void

Designation: Central School District No. 1 of the Towns of Cape Vincent, Clayton, Lyme, Jefferson County

The original Central School District embraced the following school districts:

				Date
Dist	trict	Town	County	Effective
UF	10	Cape Vincent	Jefferson	9-23-38
C	5	Cape Vincent	Jefferson	9-23-38
	6	Cape Vincent	Jefferson	9-23-38
C C C C C C C C C C	7	Cape Vincent	Jefferson	9-23-38
C	8	Cape Vincent	Jefferson	9-23-38
C	12	Cape Vincent	Jefferson	9-23-38
C	13	Cape Vincent	${f Jefferson}$	9-23-38
C	15	Cape Vincent	Jefferson	9-23-38
C	16	Cape Vincent	Jefferson	9-23 - 38
C	17	Cape Vincent	Jefferson	9-23-38
C	1	Cape Vincent	Jefferson	9 - 23-38
		Clayton	Jefferson	
C	14	Cape Vincent	Jefferson	9-23-38
		Clayton	Jefferson	
C	3	Cape Vincent	Jefferson	9-23-38
		Lyme_	Jefferson	
C	4	Cape Vincent	Jefferson	9-23-38
_		Lyme_	Jefferson	
C	9	Cape Vincent	Jefferson	9-23-38
_		Lyme_	Jefferson	
C	11	Cape Vincent	Jefferson	9-23-38
		Lyme	Jefferson	

CS	1	Cape Vincent (Cape Vincent)	Jefferson
\mathbf{cs}	1	Lyme (Lyme)	Jefferson

CLAYTON SCHOOL DISTRICT No. 1

Address: Clayton

Supervisory District No. 3

County: Jefferson

School Referred to: CLAYTON CENTRAL SCHOOL

Date of Meeting: September 22, 1938

Date of Designation: September 23, 1938

Began Operating: School Year 1939-40

Vote: 699 For-178 Against-8 Blank or Void

Designation: Central School District No. 1 of the Towns of Clayton, Cape Vincent, Brownville, Lyme, Orleans, Jefferson

County

The original Central School District embraced the following school districts:

n .				Date
Dist	trict	Town	County	${\it Effective}$
\mathbf{UF}	8	Clayton	Jefferson	9-23-38
C	1	Clayton	Jefferson	9-23-38
C	1 3 5	Clayton	Jefferson	9-23-38
C	5	Clayton	Jefferson	9-23-38
00000000000000000	6	Clayton	Jefferson	9-23-38
C	7	Clayton	Jefferson	9-23-38
C	9	Clayton	Jefferson	9-23-38
C	10	Clayton	Jefferson	9-23-38
C	11	Clayton	Jefferson	9-23-38
C	13	Clayton	Jefferson	9-23-38
C	14	Clayton	Jefferson	9-23-38
C	15	Clayton	Jefferson	9-23-38
C	16	Clayton	Jefferson	9-23-38
C	17	Clayton	Jefferson	9-23-38
C	2 1	Clayton	Jefferson	9-23-38
C	23	Clayton	Jefferson	9-23-38
C	24	Clayton	Jefferson	9-23-38
C	2	Clayton	Jefferson	9-23-38
_		Lyme	Jefferson	
C	4	Clayton	Jefferson	9-23-38
_		Brownville	$\mathbf{Jefferson}$	
C	22	Clayton	Jefferson	9-23-38
_		Orleans	Jefferson	
C	12	Clayton	Jefferson	9 -2 3-38
		Brownville	Jefferson	
_		Orleans	Jefferson	
C	19	Clayton	Jefferson	9-23-38
		Cape Vincent	Jefferson	
_	~ _	Lyme	Jefferson	
C	15	Orleans	Jefferson	9-23-38
		Clayton	Jefferson	

District	Town	County	Effective
$\begin{array}{ccc} \text{CS} & 1 \\ \text{CS} & 1 \end{array}$	Clayton (Clayton) Orleans (La Fargeville)	Jefferson Jefferson	

ELLISBURG SCHOOL DISTRICT No. 1

Address: Mannsville

Supervisory District No. 3

County: Jefferson

School Referred to: MANNSVILLE-MANOR CENTRAL SCHOOL

Date of Organization: June 12, 1929 Date of Designation: June 24, 1929 Began Operating: School Year 1929-30

Vote: 242 For-43 Against-0 Blank or Void

Designation: Central School District No. 1 of the Towns of Ellisburg, Lorraine, Jefferson County

The original Central School District embraced the following school districts:

Dis	trict	Town	County	Effective
UF	25	Ellisburg	Jefferson	6-24-29
C	1	Ellisburg	Jefferson	6-24-29
C	2	Ellisburg	Jefferson	6-24-29
C	6	Ellisburg	Jefferson	6-24-29
С	7	Ellisburg	Jefferson	6-24-29
C	23	Ellisburg	Jefferson	6-24-29
C	6	Ellisburg	Jefferson	6-24-29
		Lorraine	Jefferson	
C	27	Ellisburg	Jefferson	6-24-29
		Lorraine	Jefferson	
~ 1	1 74			

School districts have been annexed as follows:

C	5	Lorraine	Jefferson	8-27-48
C	9	Lorraine	Jefferson	9-18-50
C	12	Lorraine	Jefferson	8-23-57
C	17	Ellisburg	Jefferson	8-23-57

The Reorganization Plan provides for the addition of the following school districts:

\mathbf{C}	4	Lorraine (Lyman)	Jefferson
\mathbf{C}	7	Lorraine (Brown)	Jefferson
С	10	Boylston Lorraine (Haights Corners) Ellisburg	Jefferson Jefferson Jefferson

CS	1	Ellisburg (Mannsville Manor)	Jefferson
CS	2	Ellisburg (Belleville)	Jefferson
CS	8	Henderson (Henderson)	Jefferson
CS	1	Adams (Adams)	Jefferson

ELLISBURG SCHOOL DISTRICT No. 2 Address: Belleville Supervisory District No. 3

County: Jefferson

School Referred to: BELLEVILLE CENTRAL SCHOOL

Date of Meeting: April 30, 1931 Date of Designation: June 3, 1931 Began Operating: School Year 1931-32

Vote: 221 For-18 Against-0 Blank or Void

Designation: Central School District No. 2 of the Towns of Ellisburg, Henderson, Adams, Jefferson County

The original Central School District embraced the following school districts:

uısı	1015.			Date
Dist	rict	Town	County	Effective
UF	18	Ellisburg	Jefferson	6-3-31
С	9	Ellisburg	Jefferson	6-3-31
C	13	Ellisburg	Jefferson .	6-3 - 31
С	14	Ellisburg	Jefferson	6-3-31
C	19	Ellisburg	Jefferson	6-3-31
C	20	Ellisburg	Jefferson	6-3-31
C	21	Ellisburg	Jefferson	6-3-31
C	24	Ellisburg	Jefferson	6-3-31
C	26	Ellisburg	Jefferson	6-3-31
C	10	Ellisburg	Jefferson	6-3-31
		Henderson	Jefferson	
C	12	Henderson	Jefferson	6-3-31
		Ellisburg	Jefferson	
		Adams	J efferson	
C	4	Henderson	Jefferson	6-3-31

School districts have been annexed as follows:

C	3	Henderson	Jefferson	10-16-31
		Adams	Jefferson	
C	4,	Ellisburg	Jefferson	8-31-36
C	15	Ellisburg	Jefferson	9-25-36
C	22	Ellisburg	Jefferson	9-25-36
C	5	Ellisburg	Jefferson	5-11-39
C	16	Ellisburg	Jefferson	12-26-40
С	8	Ellisburg	Jefferson	9-20-43

CS	2	Ellisburg (Belleville)	Jefferson
CS	1	Ellisburg (Mannsville Manor)	Jefferson
CS	8	Henderson (Henderson)	Jefferson
CS	1	Adams (Adams)	Jefferson

HENDERSON SCHOOL DISTRICT No. 8

Address: Henderson

Supervisory District No. 3

County: Jefferson

School Referred to: HENDERSON CENTRAL SCHOOL

Date of Meeting: November 24, 1930
Date of Designation: December 22, 1930

Began Operating: School Year 1931-32

Vote: 183 For-15 Against-0 Blank or Void

Designation: Central School District No. 8 of the Towns of Henderson,

Ellisburg, Jefferson County

The original Central School District embraced the following school districts:

Dist	trict	Town	County	Date Effective
\mathbf{UF}	8	Henderson	Jefferson	12-22-30
C	5	Henderson	Jefferson	12-22-30
C	6	Henderson	Jefferson	12-22-30
C	7	Henderson	$\mathbf{Jefferson}$	12-22-30
C	9	Henderson	Jefferson	12-22-30
C	10	Henderson	Jefferson	12-22-30
C	11	Henderson	$_{ m Jefferson}$	12-22-30
C	1	Henderson	$\mathbf{Jefferson}$	12-22-30
		Ellisburg	Jefferson	
C	2	Henderson	Jefferson	12-22-30
		Ellisburg	Jefferson	

CS	8	Henderson (Henderson)	Jefferson
CS	1	Ellisburg (Mannsville Manor)	Jefferson
CS	2	Ellisburg (Belleville)	Jefferson
CS	1	Adams (Adams)	Jefferson

HOUNSFIELD SCHOOL DISTRICT No. 1 Address: Sackets Harbor

Supervisory District No. 3 County: Jefferson

School Referred to: HOUNSFIELD CENTRAL SCHOOL

Date of Meeting: June 28, 1938 Date of Designation: July 18, 1938 Began Operating: School Year 1938-39

Vote: 385 For-119 Against-0 Blank or Void

Designation: Central School District No. 1 of the Towns of Hounsfield, Adams, Henderson, Watertown, Jefferson County

The original Central School District embraced the following school districts:

				Date
Dist	trict	Town	County	Effective
UF	1	Hounsfield	Jefferson	7-18-38
Č	2	Hounsfield	Jefferson	7-18-38
Č	5	Hounsfield	Jefferson	7-18-3 8
C	6	Hounsfield	Jefferson	7-18-38
C	7	Hounsfield	Jefferson	7-18-38
C	8	Hounsfield	${f Jefferson}$	7-18-38
C	9	Hounsfield	Jefferson	7-18 - 38
C	11	Hounsfield	Jefferson	7-18-38
C	16	Hounsfield	Jefferson	7-18-38
		Henderson	$\mathbf{Jefferson}$	
С	4	Hounsfield	${f Jefferson}$	7-18-38
		Henderson	Jefferson	
		Adams	Jefferson	
C	14	Hounsfield	Jefferson	7-18-38
		Adams	Jefferson	
		Watertown	Jefferson	

School districts have been annexed as follows:

C	10	Hounsfield	Jefferson	9-19-39
č	12	Hounsfield	Jefferson	9-19-39
č	12	A-0	Jefferson	9-15-44
C	3	Hounsfield	•	,
C	5	Adams	Jefferson	10-10-57
		Henderson	Jefferson	

CS	1	Hounsfield (Hounsfield)	Jefferson
CS	1	Brownville (Brownville-	
		Glen Park)	Jefferson

LYME SCHOOL DISTRICT No. 1

Address: Chaumont

Supervisory District No. 3

County: Jefferson

School Referred to: LYME CENTRAL SCHOOL

Date of Meeting: June 23, 1942 Date of Designation: July 13, 1942 Began Operating: School Year 1942-43

Vote: 356 For-39 Against-0 Blank or Void

Designation: Central School District No. 1 of the Towns of Lyme, Clayton, Cape Vincent, Brownville, Jefferson County

The original Central School District embraced the following school districts:

Date				
Dist	rict	Town	County	Effective
UF	4	Lyme	Jefferson	7-13-42
UF	5	Lyme	Jefferson	7-13-42
	3	Lyme	Jefferson	7-13-42
CCCCCCCCC	6	Lyme	Jefferson	7-13-42
C	7	Lyme	Jefferson	7-13-42
C	8	Lyme	Jefferson	7-13-42
C	11	Lyme	Jefferson	7-13-42
C	12	Lyme	Jefferson	7-13-42
C	13	Lyme	Jefferson	7-13-42
C	14	Lyme	Jefferson	7-13-42
C	1	Lyme	Jefferson	7-13-42
_		Clayton	Jefferson	
C	9	Lyme_	$\mathbf{Jefferson}$	7-13-42
		Cape Vincent	Jefferson	
~		Clayton	Jefferson	
C	15	Lyme	Jefferson	7-13-42
^		Cape Vincent	Jefferson	
C	15	Brownville	Jefferson	7-13-42
		Lyme	Jefferson	
_		Clayton	Jefferson	
C	16	Brownville	Jefferson	7-13-42
		Lyme	Jefferson	

CS	1	Lyme (Lyme)	Jefferson
CS	1	Cape Vincent (Cape Vincent)	Jefferson

ORLEANS SCHOOL DISTRICT No. 1

Address: La Fargeville

Supervisory District No. 2

County: Jefferson

School Referred to: LA FARGEVILLE CENTRAL SCHOOL

Date of Meeting: January 5, 1942

Date of Designation: January 20, 1942 Began Operating: School Year 1942-43

Vote: 456 For-74 Against-0 Blank or Void

Designation: Central School District No. 1 of the Towns of Orleans, Clayton, Alexandria, Pamelia, Le Ray, Jefferson County

The original Central School District embraced the following school districts:

D				
Dist	rict	Town	County	Date Effective
UF	14	Orleans	Jefferson	1-20-42
	4	Orleans	Jefferson	1-20-42
č	5	Orleans	Jefferson	1-20-42
Č	6	Orleans	Jefferson	1-20-42
Č	9	Orleans	Jefferson	1-20-42
Č	10	Orleans	Jefferson	1-20-42
Č	13	Orleans	Jefferson	1-20-42
Č	16	Orleans	Jefferson	1-20-42
Č	17	Orleans	Jefferson	1.20-42
000000000	2	Orleans	Jefferson	1-20-42
		Alexandria	Jefferson	1 20 12
C	7	Orleans	Jefferson	1-20-42
		Alexandria	Jefferson	
C	8	Orleans	Jefferson	1-20-42
		Alexandria	Jefferson	
C	18	Orleans	Jefferson	1-20-42
		Alexandria	Jefferson	
C	19	Orleans	Jefferson	1-20-42
		Alexandria	Jefferson	
C	3	Orleans	Jefferson	1-20-42
		Clayton	Jefferson	
C	11	Orleans	Jefferson	1-20-42
_		Clayton	Jefferson	
C	12	Orleans	$\mathbf{Jefferson}$	1 - 20-42
_		Clayton	Jefferson	
C	1	Orleans	Jefferson	1-20-42
		Pamelia	Jefferson	
_		Le Ray	Jefferson	
C	18	Clayton	Jefferson	1-20-42
~		Orleans	Jefferson	
C	20	Clayton	Jefferson	1-20-42
		Orleans	Jefferson	

Dist C	rict 8	Town Alexandria Orleans	County Jefferson Jefferson	Date Effective 1-20-42	
Scho	School district has been annexed as follows:				
С	9	Theresa Orleans	Jefferson Jefferson	7-3-56	
The Reorganization Plan provides for the following central school combination:					
CS CS	1	Orleans (La Fargeville) Clayton (Clayton)	Jefferson Jefferson		

PROPOSED ENLARGED CITY SCHOOL DISTRICT

WATERTOWN, CITY OF

WATERTOWN, CITY OF

Address: Watertown County: Jefferson

School Referred to:

Date of Meeting:

Date of Designation:

Began Operating:

Vote:

Designation:

The Reorganization Plan provides for an enlarged city school district to embrace the following school districts:

				Date
Dist	trict	Town	County	Effective
Wa	tertov	vn, City of	Jefferson	
C	5	Watertown (Arsenal Street Rd.)	Jefferson	
\mathbf{C}	6	Watertown (Watertown Center)	Jefferson	
Č	8	Watertown (Ball)	Jefferson	
\mathbf{C}		Watertown (Ives Street)	Jefferson	
C	2	Watertown (Huntingtonville)	Jefferson	
		Rutland	Jefferson	
C	7	Watertown (East Watertown)	Jefferson	
		Rutland	Jefferson	
C	9	Watertown (Burville)	Jefferson	
-		Rutland	Jefferson	
C	2	Rutland (Rutland 2)	Jefferson	
Č	6	Le Ray (Le Ray 6)	Jefferson	
_	_	Pamelia	Jefferson	
C	9	Le Ray (Le Ray 9)	Jefferson	
_	_		_	

WILNA SCHOOL DISTRICT No. 1

Address: Carthage

Supervisory District No. 1

County: Jefferson

School Referred to: CARTHAGE CENTRAL SCHOOL

Date of Meeting: December 18, 1953

Date of Designation: November 16, 1953

Began Operating: School Year 1954-55

Vote: 868 For-127 Against-9 Blank or Void

Designation: Central School District No. 1 of the Towns of Wilna, Champion, Le Ray, Rutland, Jefferson County; Denmark,

Croghan, Diana, Lewis County

The original Central School District embraced the following school districts:

				Date
Dist	rict	Town	County	$\it Effective$
IUF	` 1	Wilna (Carthage Village)	Jefferson	12-18-53
\mathbf{UF}	4	Wilna	Jefferson	12-18-53
		Diana	Lewis	
UF	2	Champion	Jefferson	12-18-53
		Denmark	Lewis	
C	3 5	Wilna	Jefferson	12-18-53
C	5	Wilna	Jefferson	12-18-53
C	7	Wilna	Jefferson	12-18-53
C	8	Wilna	Jefferson	12-18-53
C	9	Wilna	Jefferson	12-18-53
00000000	13	Wilna	Jefferson	12-18-53
C	14	Wilna	Jefferson	12-18-53
C	10	Wilna	Jefferson	12-18-53
		Croghan	Lewis	
000000000	1	Champion	\cdot Jefferson	12-18-53
Ç	3	Champion	Jefferson	12-18-53
C	4 5	Champion	Jefferson	12-18-53
C	5	Champion	Jefferson	12-18-53
C	6	Champion	Jefferson	12-18-53
Č	7	Champion	Jefferson	12-18-53
Č	8	Champion	Jefferson	12-18-53
Č	12	Champion	Jefferson	12-18-53
C	9	Champion	Jefferson	12-18-53
^		Le Ray	Jefferson	
C	10	Champion	Jefferson	12-18-53
~		Rutland	Jefferson	
C	11	Champion	Jefferson	12-18-53
^		Denmark	Lewis	
C C	4,	Denmark	Lewis	12-18-53
Č	6	Denmark	Lewis	12-18-53
C	6	Croghan	Lewis	12-18-53

Dis	trict	Town	County	Date Effective
С	11	Croghan Wilna	Lewis Jefferson	12-18-53
С	14	Croghan Wilna	Lewis Jefferson	12-18-53
C	13	Croghan Diana	Lewis Lewis	12-18-53

School districts have been annexed as follows:

UF	7	Rutland Le Ray	Jefferson Jefferson	6-15-54
UF	16	Champion Le Ray	Jefferson Jefferson	6-30-54
С	9	Rutland Rutland	Jefferson Jefferson	7-1-54

The Reorganization Plan provides for the following central school combination:

CS	1	Wilna (Carthage)	Jefferson
\mathbf{CS}	1	Denmark (Copenhagen)	Lewis

Note: The following school district has been left for inclusion in CS 1 Sandy Creek (Sandy Creek), Oswego County:

C 12 Ellisburg (Hagan) Jefferson
Sandy Creek Oswego
Boylston Oswego



SCHOOL DISTRICTS

OF

LEWIS COUNTY

All boundary lines and school district numbers refer to existing conditions as of July 1, 1957.

Supervisory District

Towns

Sole

Croghan, Denmark, Diana, Greig, Harrisburg, High Market, Lewis, Leyden, Lowville, Lyonsdale, Martinsburg, Montague, New Bremen, Osceola, Pinckney, Turin, Watson, West Turin

DENMARK SCHOOL DISTRICT No. 1 Address: Copenhagen

Supervisory District Sole County: Lewis

School Referred to: COPENHAGEN CENTRAL SCHOOL

Date of Meeting: October 16, 1935 Date of Designation: October 25, 1935 Began Operating: School Year 1936-37

Vote: 456 For-69 Against-0 Blank or Void

Designation: Central School District No. 1 of the Towns of Denmark,

Harrisburg, Pinckney, Lewis County; Champion, Rutland,

Jefferson County

The original Central School District embraced the following school districts:

				Date
Dis	trict	Town	County	Effective
UF	1	Denmark	Lewis	10-25-35
		Harrisburg	Lewis	
C	7	Champion	Jefferson	10-25-35
		Denmark	Lewis	
С	15	Champion	Jefferson	10-25-35
		Denmark	Lewis	
С	8	Champion	Jefferson	10-25-35
		Rutland	Jefferson	
С	14	Champion	Jefferson	10-25-35
		Denmark	Lewis	
		Rutland	Jefferson	
Ç	5	Denmark	Lewis	10-25-35
000000	10	Denmark	Lewis	10-25-35
Č	1 3 7	Harrisburg	Lewis	10-25-35
Č	3	Harrisburg	Lewis	10-25-35
Č		Harrisburg	Lewis	10-25-35
C	11	Harrisburg	Lewis	10-25-35
_	_	Denmark	Lewis	
CCC	3	Pinckney	Lewis	10-25-35
Č	11	Pinckney	Lewis	10-25-35
C	7	Pinckney	Lewis	10-25-35
_	3.0	Harrisburg	Lewis	
C	12	Pinckney	Lewis	10-25-35
		Harrisburg	Lewis	
		Denmark	Lewis	

School districts have been annexed as follows:

CCCC	1	Rutland	Jefferson	7-1-53
	4	Rutland	Jefferson	7-1-53
	5	Rutland	Jefferson	7-1-53
	6	Rutland	Jefferson	7-1-53
C	10	Rutland	Jefferson	7-1-53

The Reorganization Plan provides for the addition of the following school districts:

Distr	ict	Town	County	Date Effective
C	4	Pinckney (Pinckney 4)	Lewis	
C	8	Pinckney (New Boston)	Lewis	

CS	1	Denmark (Copenhagen)	Lewis
CS	1	Wilna (Carthage)	Jefferson

DIANA SCHOOL DISTRICT No. 1

Address: Harrisville

Supervisory District Sole

County: Lewis

School Referred to: HARRISVILLE CENTRAL SCHOOL

Date of Meeting: June 24, 1941 Date of Designation: July 29, 1941 Began Operating: School Year 1941-42

Vote: 192 For-17 Against-1 Blank or Void

Redesignation: Central School District No. 1 of the Towns of Diana, (7-31-56) Croghan, Lewis County; Antwerp, Wilna, Jefferson

County; Pitcairn, Fowler, St. Lawrence County

The original Central School District embraced the following school districts:

			Date
rict	Town	County	Effective
6	Diana	Lewis	7-29-41
1	Diana	Lewis	7-29-41
2	Diana	Lewis	7-29-41
	Diana	Lewis	7-29-41
7	Diana	Lewis	7-29-41
8	Diana	Lewis	7-29-41
10	Diana	Lewis	7-29-41
11	Diana	Lewis	7-29-41
14	Diana	Lewis	7-29-41
12	Diana	Lewis	7-29-41
	Croghan	Lewis	
16	Diana	Lewis	7-29-41
	Croghan	Lewis	
17	Diana	Lewis	7-29-41
	Croghan	Lewis	
9	Diana	Lewis	7-29-41
	Antwerp	Jefferson	
	Wilna	Jefferson	
	6 1 2 3 7 8 10 11 14 12 16	6 Diana 1 Diana 2 Diana 3 Diana 7 Diana 8 Diana 10 Diana 11 Diana 11 Diana 12 Diana Croghan 16 Diana Croghan 17 Diana Croghan 17 Diana Croghan 9 Diana Antwerp	6 Diana Lewis 1 Diana Lewis 2 Diana Lewis 3 Diana Lewis 7 Diana Lewis 8 Diana Lewis 10 Diana Lewis 11 Diana Lewis 12 Diana Lewis 14 Diana Lewis 12 Diana Lewis 15 Diana Lewis 16 Diana Lewis 16 Diana Lewis 17 Diana Lewis 18 Croghan Lewis 19 Diana Lewis 19 Diana Lewis 10 Diana Lewis 11 Lewis 12 Diana Lewis 13 Diana Lewis 14 Diana Lewis 15 Diana Lewis 16 Diana Lewis 17 Diana Lewis 18 Diana Lewis 19 Diana Lewis 19 Diana Lewis 10 Diana Lewis 11 Diana Lewis 12 Diana Lewis 13 Diana Lewis 14 Diana Lewis 15 Diana Lewis 16 Diana Lewis 17 Diana Lewis 18 Diana Lewis 19 Diana Lewis

School districts have been annexed as follows:

C	7	Pitcairn	St. Lawrence	6-30-43
_		Diana	Lewis	
C	6	Pitcairn	St. Lawrence	7-17-50
C	8	Pitcairn	St. Lawrence	7-17-50
		Fowler	St. Lawrence	
C	4,	Pitcairn	St. Lawrence	8-31-51
C	3	Pitcairn	St. Lawrence	6-30-52
C	5	Pitcairn	St. Lawrence	8-13-53
C	2	Pitcairn	St. Lawrence	4-7-54

HIGH MARKET SCHOOL DISTRICT No. 2 Address: Constableville

Supervisory District Sole County: Lewis

School Referred to: CONSTABLEVILLE CENTRAL SCHOOL

Date of Meeting: July 14, 1930 Date of Designation: July 24, 1930 Began Operating: School Year 1930-31

Vote: 121 For-49 Against-1 Blank or Void

Designation: Central School District No. 2 of the Towns of High Market,

Leyden, West Turin, Lewis County

The original Central School District embraced the following school districts:

				Date
Dist	rict	Town	County	Effective
UF	7	West Turin	Lewis	7-24-30
Ċ	3	West Turin	Lewis	7-24-30
C	6	West Turin	Lewis	7-24-30
Č	1	High Market	Lewis	7-24-30
Č	2	High Market	Lewis	7-24-30
Ċ	3	High Market	Lewis	7-24-30
Č	6	High Market	Lewis	7-24-30
Č	7	High Market	Lewis	7-24-30
-		West Turin	Lewis	
C	8	West Turin	Lewis	7-24-30
-		High Market	Lewis	
С	3	Leyden	Lewis	7-24-30
_		West Turin	Lewis	
C	4	West Turin	Lewis	7-24-30
-	_	Leyden	Lewis	

School districts have been annexed as follows:

C	5	High Market	Lewis	1-1-31
Č		Leyden	Lewis	9-25-41

The Reorganization Plan provides for the addition of the following school district:

C	10	Turin (Welsh Hill)	Lewis
		West Turin	Lewis
		High Market	Lewis

CS	2	High Market (Constableville)	Lewis
CS	3	Leyden (Port Leyden)	Lewis
CS	8	Martinsburg (General Martin)	Lewis

LEWIS SCHOOL DISTRICT No. 1 Address: West Leyden

Supervisory District Sole County: Lewis

School Referred to: WEST LEYDEN CENTRAL SCHOOL

Date of Meeting: July 17, 1926

Date of Designation: September 16, 1926
Began Operating: School Year 1926-27
Vote: 58 For—1 Against—0 Blank or Void

Designation: Central School District No. 1 of the Towns of Lewis,

Leyden, West Turin, High Market, Lewis County; Ava,

Oneida County

The original Central School District embraced the following school districts:

ective 16-26
16-26
16-26
16-26
16-26
16-26
16-26
16-26
16-26
16-26
16-26

School districts have been annexed as follows:

C	1	Osceola	Lewis	9-25-41
C	5	Osceola	Lewis	9-25-41
C	4	Leyden	Lewis.	9-25-41
C	7	Leyden	Lewis	9-25-41
C	7	Osceola	Lewis	9-27-41
C	3	Ava	Oneida	6-30-57
C	5	Ava	Oneida	6-30-57
_		Lewis	Oneida	0 00 01
C	9	Lee	Oneida	6-30-57
C	12	Lee	Oneida	6-30-57
С	6	Lee	Oneida	6-30-57
_		Western	Oneida	0 00-01
C	8	Lee	Oneida	10-4-57
		Ava	Oneida	10 10.

The Reorganization Plan provides for the addition of the following school districts:

				Date
Dis	trict	Town	County	Effective
C	1	Ava (Ava Corners)	Oneida	
Č	2	Ava (Bates)	Oneida	
_		Lee	Oneida	
C	10	Lee (Stokes Hill)	Oneida	
Č	11	Lee (Stone Hopper)	Oneida	
Č	7	Western (McMullen)	Oneida	
Č	13	Western (Tripp)	Oneida	
Č	2	Western (Beartown)	Oneida	
_		Tee `	Oneida	

\mathbf{cs}	1	Lewis (West Leyden)	Lewis
CS	1	Boonville (Boonville)	Oneida
CS	1	Forestport (Forestport)	Oneida

LEYDEN SCHOOL DISTRICT No. 3

Address: Port Leyden

County

Supervisory District Sole

District Town

County: Lewis

Date

F. flections

School Referred to: PORT LEYDEN CENTRAL SCHOOL

Date of Meeting: June 19, 1935 Date of Designation: July 30, 1935 Began Operating: School Year 1935-36

Vote: 266 For—73 Against—0 Blank or Void

Designation: Central School District No. 3 of the Towns of Leyden, West Turin, Lyonsdale, Lewis County

The original Central School District embraced the following school districts:

DWILLE		1 Own	Country	Lijecuve
UF	5	Leyden	Lewis	7-30-35
		West Turin	Lewis	
		Lyonsdale	Lewis	
C	1	Leyden	Lewis	7-30-35
C	6	Leyden	Lewis	7-30-35
C	10	Leyden	Lewis	7-30-35
C	14	Leyden	Lewis	7-30-35
C	11	Leyden	Lewis	7-30-35
		West Turin	Lewis	
C	12	Leyden	Lewis	7-30-35
		Lyonsdale	Lewis	

School district has been annexed as follows:

C 2 Lyonsdale	Lewis	10-20-48
---------------	-------	----------

The Reorganization Plan provides for the addition of the following school districts:

UF	2	West Turin (Lyons Falls)	Lewis
C	1	West Turin (Collinsville)	Lewis
C	5	Lyonsdale (Lyonsdale)	Lewis
C	6	Lyonsdale (Pinney Settlement)	Lewis

CS	3	Leyden (Port Leyden)	Lewis
CS	2	High Market (Constableville)	Lewis
CS	8	Martinsburg (General Martin)	Lewis

LOWVILLE SCHOOL DISTRICT No. 1 Address: Lowville

Supervisory District Sole County: Lewis

School Referred to: LOWVILLE CENTRAL SCHOOL

Date of Meeting: June 25, 1952 Date of Designation: June 6, 1952 Began Operating: School Year 1952-53

Vote: 982 For-363 Against-2 Blank or Void

Designation: Central School District No. 1 of the Towns of Lowville, Denmark, Martinsburg, Harrisburg, Montague, Watson, Pinckney, Turin, New Bremen, Greig, Lewis County

The original Central School District embraced the following school districts:

				Date
District		Town	County	${\it Effective}$
UF	2	Lowville	Lewis	6-25-52
		Martinsburg	Lewis	
UF	16	Denmark	Lewis	6-25-52
	3	Lowville	Lewis	6-25-52
C C C	4	Lowville	Lewis	6-25-52
C	9	Lowville	Lewis	6-25-52
C	6.	Lowville	Lewis	6-25-52
		Martinsburg	Lewis	
C	5	Lowville	Lewis	6-25-52
		Harrisburg	Lewis	
		Denmark	Lewis	
C	7	Lowville	Lewis	6-25-52
		Harrisburg	Lewis	
С	3	Denmark	Lewis	6-25-52
C	8	Denmark	Lewis	6-25-52
C	9	Denmark	Lewis	6-25-52
00000	13	Denmark	Lewis	6-25-52
C	12	Denmark	Lewis	6-25-52
		Lowville	Lewis	
CCCCC	2	Martinsburg	Lewis	. 6-25-52
С	3 5	Martinsburg	Lewis	6-25-52
С	5	Martinsburg	Lewis	6-25-52
С	6	Martinsburg	Lewis	6-25-52
С	10	Martinsburg	Lewis	6-25-52
		Turin	Lewis	
		High Market	Lewis	
C	11	Martinsburg	Lewis	6-25-52
C	15	Martinsburg	Lewis	6-25-52
CCCC	16	Martinsburg	Lewis	6-25-52
C	1	Martinsburg	Lewis	6-25-52
		Turin	Lewis	

				Date
Dist	trict	Town	County	$\it Effective$
C	4	Martinsburg	Lewis	6-25-52
		Lowville	Lewis	
С	14	Martinsburg	Lewis	6-25-52
		Lowville	Lewis	
C	2	Harrisburg	Lewis	6-25-52
C	4	Harrisburg	Lewis	6-25-52
000000	5	Harrisburg	Lewis	6-25-52
C	8	Harrisburg	Lewis	6-25-52
C	9	Harrisburg	Lewis	6-25-52
C	6	Harrisburg	Lewis	6-25-52
		Pinckney	Lewis	
C	10	Harrisburg	Lewis	6-25-52
		Pinckney	Lewis	
CCCC	2 3	Montague ·	Lewis	6-25-52
С	3	Montague	Lewis	6-25-52
С	4	Montague	Lewis	6-25-52
C	6	Montague	Lewis	6-25-52
С	9	Montague	Lewis	6-25-52
_	_	High Market	Lewis	
Č	1	Watson	Lewis	6-25-52
Č	2	Watson	Lewis	6-25-52
000000	3 5 6	Watson	Lewis	6-25-52
Č	5	Watson	Lewis	6-25-52
Č	6	Watson	Lewis	6-25-52
C	8	Watson	Lewis	6-25-52
_	_	Greig	Lewis	
C C C	9	Pinckney	Lewis	6-25-52
Č	4	Turin	Lewis	6-25-52
C	5	New Bremen	Lewis	6-25-52
		Watson	Lewis	
School districts have been annexed as follows:				
C .	1	Pinckney	Lewis	10-5-55
		Worth	Lewis	20000
C	2	Pinckney	Lewis	9-4-56
		Rodman	Jefferson	2 2 00
			, J J	

MARTINSBURG SCHOOL DISTRICT No. 8 Address: Glenfield

Supervisory District Sole County: Lewis

School Referred to: GENERAL MARTIN CENTRAL SCHOOL

Date of Meeting: July 22, 1929 Date of Designation: July 31, 1929 Began Operating: School Year 1929-30

Vote: 170 For-69 Against-0 Blank or Void

Designation: Central School District No. 8 of the Towns of Martins-

burg, Greig, Turin, Lewis County

The original Central School District embraced the following school districts:

Dist	rict	Town	County	Date Effective
UF	8	Martinsburg	Lewis	7-31-29
		Greig	Lewis	
C	1	Greig	Lewis	7-31-29
C	3	Greig	Lewis	7-31-29
C	4.	Greig	Lewis	7-31-29
C	7	Turin	Lewis	7-31-29
C.	8	Turin	Lewis	7-31-29

School districts have been annexed as follows:

С	7	Martinsburg	Lewis	9-9-31
Č	ģ	Watson	Lewis	4-13-39
č			Lewis	8-20-42
C	5	Turin		0-20-42
		West Turin	Lewis	
С	2	Grei g	Lewis	3-24-47
		Lyonsdale	Lewis	
UF	9	Turin	Lewis	6-24-47
		West Turin	Lewis	
C	9	Martinsburg	Lewis	6-12-50
C C	3	Turin	Lewis	9-30-50
C	1	Turin	Lewis	11-10-50
		High Market	Lewis	
		Martinsburg	Lewis	
C	12	Martinsburg	Lewis	12 - 2 - 53
C	3	Lyonsdale	Lewis	7-7-56
		Greig	Lewis	

The Reorganization Plan provides for the addition of the following school district:

C 6 Turin (Burdicks Crossing) Lewis

Dist	rict	Town	County	Effective
CS	8	Martinsburg (General Martin)	Lewis	~
CS	2	High Market (Constableville)	Lewis	
CS	3	Leyden (Port Leyden)	Lewis	

NEW BREMEN SCHOOL DISTRICT No. 1 Address: Beaver Falls Supervisory District Sole County: Lewis

School Referred to: BEAVER FALLS CENTRAL SCHOOL

Date of Meeting: June 29, 1945

Date of Designation: June 8, 1945

Regan Operating: School Year 1945-46

Vote: 497 For-272 Against-15 Blank or Void

Designation: Central School District No. 1 of the Towns of New

Bremen, Croghan, Watson, Lewis County

The original Central School District embraced the following school districts:

				Date
Dis	trict	Town	County	Effective
UF	7	New Bremen	Lewis	6-29-45
		Croghan	Lewis	
С	1	New Bremen	Lewis	6-29-45
C	2 3	New Bremen	Lewis	6-29-45
000000000		New Bremen	Lewis	6-29-45
С	4	New Bremen	Lewis	6-29-45
С	6	New Bremen	Lewis	6-29-45
C	11	New Bremen	Lewis	6-29-45
С	12	New Bremen	Lewis	6-29-45
С	13	New Bremen	Lewis	6-29-45
С	8	New Bremen	Lewis	6-29-45
		Watson	Lewis	
С	10	New Bremen	Lewis	6-29-45
		Croghan	Lewis	
00000000000000	2 3 4 5 7	Croghan	Lewis	6-29-45
С	3	Croghan	Lewis	6-29-45
С	4	Croghan	Lewis	6-29-45
Ç	5	Croghan	Lewis	6-29-45
Ç		Croghan	Lewis	6-29-45
Č	9	Croghan	Lewis	6-29-45
C	10	Croghan	Lewis	6-29-45
C	15	Croghan	Lewis	6-29-45
Č	16	Croghan	Lewis	6-29-45
Č	18	Croghan	Lewis	6-29-45
Č	20	Croghan	Lewis	6-29-45
Č	21	Croghan	Lewis	6-29-45
Č	22	Croghan	Lewis	6-29-45
C	1	Croghan	Lewis	6-29 -4 5
~		New Bremen	Lewis	
С	8	Croghan	Lewis	6-29-45
^		New Bremen	Lewis	
C	10	Watson	Lewis	6-29-45
		New Bremen	Lewis	



SCHOOL DISTRICTS

OF

LIVINGSTON COUNTY

All boundary lines and school district numbers refer to existing conditions as of July 1, 1957.

Supervisory

District

Towns

- 1 Avon, Caledonia, Geneseo, Groveland, Leicester, Mount Morris, Portage, York
- Conesus, Lima, Livonia, North Dansville, Nunda, Ossian, Sparta, Springwater, West Sparta; Dansville, Wayland, (Steuben County)

AVON SCHOOL DISTRICT No. 1

Address: Avon

Supervisory District No. 1

County: Livingston

School Referred to: AVON CENTRAL SCHOOL

Date of Meeting: June 28, 1943 Date of Designation: July 12, 1943 Began Operating: School Year 1943-44

Vote: 334 For-45 Against-1 Blank or Void

Designation: Central School District No. 1 of the Towns of Avon, Lima, Livingston County

The original Central School District embraced the following school districts:

Dist	rict	Town	County	Date Effective
UF	1	$\mathbf{A}\mathbf{von}$	Livingston	7-12-43
C	2	$\mathbf{A}\mathbf{von}$	Livingston	7-12-43
C	3	$\mathbf{A}\mathbf{von}$	Livingston	7-12-43
C	4	${f Avon}$	Livingston	7-12-43
C	5	Avon	Livingston	7-12-43
C	6	Avon	Livingston	7-12-43
C	9	\mathbf{Avon}	Livingston	7-12-43
	10	$\mathbf{A}\mathbf{von}$	Livingston	7-12-43
C	11	$\mathbf{A}\mathbf{von}$	Livingston	7-12-43
C	7	\mathbf{Avon}	Livingston	7-12-43
		Lima	Livingston	

School districts have been annexed as follows:

C	6 3	Rush Caledonia York	Monroe Livingston Livingston	9-15-44 8-4-49
---	--------	---------------------------	------------------------------------	-------------------

The Reorganization Plan provides for the addition of the following school districts:

\mathbf{UF}	9	Lima (Lima)	Livingston
C	1	Lima (Doran Road)	Livingston
C	3	Lima (Lima 3)	Livingston
C	7	Lima (Lima 7)	Livingston
		Avon	Livingston

CALEDONIA SCHOOL DISTRICT No. 1

Address: Caledonia

Supervisory District No. 1

County: Livingston

School Referred to: CALEDONIA-MUMFORD CENTRAL SCHOOL

Date of Meeting: June 23, 1950
Date of Designation: June 7, 1950
Began Operating: School Year 1950-51

Vote: 798 For-181 Against-2 Blank or Void

Designation: Central School District No. 1 of the Towns of Caledonia,

Livingston County; Wheatland, Riga, Monroe County;

Pavilion, Le Roy, Genesee County

The original Central School District embraced the following school districts:

				Duic
Dist	ric t	Town	County	Effective
UF	5	Caledonia	Livingston	6-23-50
UF	8	Wheatland	\mathbf{Monroe}	
-		Caledonia	Livingston	
С	2	Caledonia	Livingston	6-23-50
Č	б	Caledonia	Livingston	6-23-50
C C	9	Caledonia	Livingston	6-23 - 50
C	1	Caledonia	Livingston	6-23 -5 0
_		Pavilion	Genesee	
С	б	Wheatland	Monroe	6-23-50
Ċ	7	Wheatland	Monroe	6-23-50
C	2	Wheatland	Monroe	6 - 23-50
		Le Roy	Genesee	
С	9	Wheatland	Monroe	6 - 23- 5 0
		Riga	\mathbf{Monroe}	

School district has been annexed as follows:

C	5	Chili	Monroe	7-1-53
~		Riga	${f Monroe}$	
		Riga Wheatland	Monroe	

GENESEO SCHOOL DISTRICT No. 1

Address: Geneseo

Supervisory District No. 1

County: Livingston

School Referred to: GENESEO CENTRAL SCHOOL

Date of Meeting: May 19, 1947 Date of Designation: April 23, 1947 Began Operating: School Year 1947-48

Vote: 354 For-95 Against-1 Blank or Void

Designation: Central School District No. 1 of the Towns of Geneseo,

Groveland, Sparta, West Sparta, Livingston County

The original Central School District embraced the following school districts:

Dist	trict	Town	County	$egin{array}{c} Date \ Effective \end{array}$
UF	5	Geneseo	Livingston	5-19-47
ŬF	4	Groveland	Livingston	5-19-47
-	-	Sparta	Livingston	J-19-4 <i>(</i>
		West Sparta	Livingston	
С	1	Geneseo	Livingsion	5 10 45
č	_		Livingston	5 - 19- 47
C	4	Geneseo	Livingston	5-19-47
C	6	Geneseo	Livingston	5-19-47
C	7	Geneseo Livingston		5-19-47
CCCC	8	Geneseo	Livingston	5.19.47
С	9	Geneseo	Livingston	5-19-47
C	10	Geneseo	Livingston	5-19-47
C	2	Groveland	Livingston	5.19-47
Č C	2 3 5	Groveland	Livingston	5-19-47
C	5	Groveland	Livingston	5-19-47
C	6	Groveland	Livingston	
C	ī	Groveland	Livingston	5-19-47
ď	-	_	Livingston	5-19-47
C	0	Geneseo	Livingston	
C	8	Groveland	Livingston	5-19-47
		Geneseo	Livingston	

CS	1	Geneseo (Geneseo)	Livingston
\mathbf{CS}	1	Mount Morris (Mount Morris)	Livingston
CS	1	York (York)	Livingston

LIVONIA SCHOOL DISTRICT No. 1

Address: Livonia

Supervisory District No. 2

County: Livingston

School Referred to: LIVONIA CENTRAL SCHOOL

Date of Meeting: September 19, 1938 Date of Designation: September 20, 1938 Began Operating: School Year 1939-40

Vote: 402 For-327 Against-11 Blank or Void

Designation: Central School District No. 1 of the Towns of Livonia,

Conesus, Avon, Lima, Geneseo, Livingston County

The original Central School District embraced the following school districts:

				Date
Dist	trict	Town	County	Effective
UF	9	Livonia	Livingston	9-20-38
С	1	Livonia	Livingston	9-20-38
С	2	Livonia	Livingston	9-20-38
С	2 3 5	Livonia	Livingston	9-20-38
С		Livonia	Livingston	9-20-38
00000	6	Livonia	Livingston	9-20-38
C	7	Livonia	Livingston	9-20-38
С	8	Livonia	Livingston	9-20-38
C	10	Livonia	Livingston	9-20-38
		Conesus	Livingston	
C	11	Livonia	Livingston	9-20-38
		Conesus	Livingston	
C	1	Conesus	Livingston	9-20-38
С	2	Conesus	Livingston	9-20-38
CCCC	6	Conesus	Livingston	9-20-38
С	8	Conesus	Livingston	9-20-38
		Livonia	Livingston	
С	12	$\mathbf{A}\mathbf{von}$	Livingston	9-20-38
		Lima	Livingston	7
		Livonia	Livingston	
C	2	Geneseo	Livingston	9-20-38
		Livonia	Livingston	
C	3	Geneseo	Livingston	9-20-38
		Livonia	Livingston	

School districts have been annexed as follows:

С	5	Conesus	Livingston	10-21-46
С	7	Groveland Conesus Springwater	Livingston Livingston Livingston	10-10-57

The Reorganization Plan provides for the addition of the following school districts:

Distr	rict	Town	County	$egin{array}{c} Date \ Effective \end{array}$
\mathbf{UF}	4	Conesus (Conesus Center)	Livingston	
UF	4	Livonia (Hemlock)	Livingston	
		Canadice	Ontario	
C	3	Conesus (Calabogue)	Livingston	6-30-58
\mathbf{C}	6	Lima (Poplar Hill)	Livingston	
C	2	Lima (Plank Road)	Livingston	
		Livonia	Livingston	
C	4	Lima (Lima 4)	Livingston	
		Livonia	Livingston	
		Richmond	Ontario	

MOUNT MORRIS SCHOOL DISTRICT No. 1 Address: Mount Morris

Supervisory District No. 1 County: Livingston

School Referred to: MOUNT MORRIS CENTRAL SCHOOL

Date of Meeting: October 8, 1952

Date of Designation: August 27, 1952 Began Operating: School Year 1953-54

Vote: 505 For-276 Against-0 Blank or Void

Designation: Central School District No. 1 of the Towns of Mount

Morris, Groveland, West Sparta, Leicester, Livingston

County

The original Central School District embraced the following school districts:

Dist	rict	Town	County	Date Effective
UF	1	Mount Morris	Livingston	10-8-52
Č	2	Mount Morris	Livingston	10-8-52
Č	3	Mount Morris	Livingston	10-8-52
Č	7	Mount Morris	Livingston	10-8 - 52
C	8	Mount Morris	Livingston	10-8-52
C	7	Groveland	Livingston	10-8-52
		Mount Morris	Livingston	
		West Sparta	Livingston	
C	7	Leicester	Livingston	10-8-52

\mathbf{CS}	1	Mount Morris (Mount Morris)	Livingston
CS	1	Geneseo (Geneseo)	Livingston
CS	1	York (York)	Livingston

INDEPENDENT CENTRAL SCHOOL DISTRICT

DANSVILLE, VILLAGE OF

NORTH DANSVILLE SCHOOL DISTRICT No. 1 Address: Dansville

Independent Village Superintendency County: Livingston

School Referred to: DANSVILLE CENTRAL SCHOOL

Date of Meeting: December 21, 1925 Date of Designation: January 19, 1926 Began Operating: School Year 1926-27

Vote: 121 For-93 Against-0 Blank or Void

Designation: Central School District No. 1 of the Towns of North Dansville, West Sparta, Livingston County; Dansville,

Steuben County

The original Central School District embraced the following school districts:

Dist	trict	Town	County	Date Effective
UF	1	North Dansville	Livingston	1-19-26
C	1	West Sparta	Livingston	1-19-26
C	11	West Sparta	Livingston	1-19-26
C	2	Dansville	Steuben	1-19-26

School districts have been annexed as follows:

C	3	Ossian	Livingston	8-11-37
C	12	Dansville	Steuben	11-28-38
C	6	West Sparta	Livingston	9-23-39
C	3	Sparta	Livingston	10-15-39
		West Sparta	Livingston	10 10 05
Č	15	Dansville	Steuben	10-15-39
C	8	Sparta	Livingston	7-1-40
C	2	West Sparta	Livingston	10-7-41
C	10	Ossian	Livingston	10-14-41
*C	4	West Sparta	Livingston	7-13-42
	rt of)	Mount Morris	Livingston	1,10-47
C	10	West Sparta	Livingston	9.1.44
С	5	Dansville	Steuben	10-16-44
С	9	Dansville	Steuben	11-15-44
C	10	Dansville	Steuben	11-15-44
C	9	Ossian		
Č	9		Livingston	10-1-45
U	9	Sparta	Livingston	11-30-45
		Springwater	Livingston	

^{*} Part of this district was transferred from CS 1 Nunda (Nunda) by alteration of boundary, effective July 13, 1942.

Dia	trict	Town	C to	Date
			County	Effective
С	5	North Dansville	Livingston	8-31-46
		Sparta	Livingston	
		$ ilde{ ext{W}}$ ayland	Steuben	
C	12	West Sparta	Livingston	10-21-46
С	9	West Sparta	Livingston	3-20-48
C	7	West Sparta	Livingston	8-23-48
0000000	2 7 5	Sparta	Livingston	8-23-48
C	7	Sparta	Livingston	8-23-48
C		Ossian	Livingston	8-23-48
C	1	Ossian	Livingston	10-23-50
C	4	Ossian	Livingston	10-23-50
С	7	Ossian	Livingston	10-23-50
		Nunda	Livingston	
C C	8	West Sparta	Livingston	10-31-50
С	4	Sparta	Livingston	8-31-51
		Ŵest Sparta	Livingston	00101
С	5	Sparta	Livingston	11-15-51
		Groveland	Livingston	
C	1	Sparta	Livingston	9-3-54
C	9	Conesus	Livingston	1-11-55

The Reorganization Plan provides for the addition of the following school districts:

C	2	Ossian (Ossian 2)	Livingston
\mathbf{c}	3	West Sparta (Kysorville)	Livingston

NUNDA SCHOOL DISTRICT No. 1

Address: Nunda

Supervisory District No. 2

County: Livingston

School Referred to: NUNDA CENTRAL SCHOOL

Date of Meeting: August 9, 1938

Date of Designation: August 16, 1938 Began Operating: School Year 1939-40

Vote: 669 For-228 Against-8 Blank or Void

Designation: Central School District No. 1 of the Towns of Nunda,

West Sparta, Mount Morris, Portage, Livingston County

The original Central School District embraced the following school districts:

				Date
Dist	rict	Town	County	Effective
UF	1	Nunda	Livingston	8-16-38
C	3	Nunda	Livingston	8-16-38
C	4	Nunda	Livingston	8-16-38
0000000	4, 5 8	Nunda	Livingston	8-16-38
C		Nunda	Livingston	8-16-38
C	9	Nunda	Livingston	8-16-38
C	10	Nunda	Livingston	8-16-38
C	2	Nunda	Livingston	8-16-38
		West Sparta	Livingston	
C	11	Nunda	Livingston	8-16-38
		Mount Morris	Livingston	
C C	$\frac{2}{1}$	Portage	Livingston	8-16-38
C	1	Portage	Livingston	8-16-38
_		Mount Morris	Livingston	
000000	4	Mount Morris	Livingston	8-16 - 38
Č	5	Mount Morris	Livingston	8-16-38
Č	6	Mount Morris	Livingston	8-16-38
Č	9	Mount Morris	Livingston	8-16-38
Č	13	Mount Morris	Livingston	8-16-38
C	11	Mount Morris	Livingston	8-16-38
^		Nunda	Livingston	
C	12	Mount Morris	Livingston	8-16-38
		Nunda	Livingston	
**		Portage	Livingston	
*C	4	West Sparta	Livingston	8-16-38
	-	Mount Morris	Livingston	
С	5	West Sparta	Livingston	8-16-38
		Nunda -	Livingston	

^{*} Part of this district was transferred to CS 1 North Dansville (Dansville) by alteration of boundary, effective July 13, 1942.

The Reorganization Plan provides for the addition of the following school district:

Date
District Town County Effective

C 3 Genesee Falls (Portageville) Wyoming

The Reorganization Plan provides for the following central school combination:

CS 1 Nunda (Nunda) Livingston
CS 12 Nunda (Dalton) Livingston

NUNDA SCHOOL DISTRICT No. 12

Address: Dalton

Supervisory District No. 2

County: Livingston

School Referred to: DALTON CENTRAL SCHOOL

Date of Meeting: November 4, 1937 Date of Designation: November 9, 1937 Began Operating: School Year 1938-39

Vote: 339 For-115 Against-0 Blank or Void

Designation: Central School District No. 12 of the Towns of Nunda,

Portage, Livingston County; Grove, Granger, Allegany

County; Genesee Falls, Wyoming County

The original Central School District embraced the following school districts:

				Date
Dis	trict	Town	County	Effective
UF	12	Nunda	Livingston	Ĩ1-9-37
		Portage	Livingston	
C	6	Nunda	Livingston	11-9-37
C	7	Nunda	Livingston	11-9-37
		Grove	Allegany	
C	8	Portage	Livingston	11-9-37
C	9	Portage	Livingston	11-9-37
CCCCC	11	Portage	Livingston	11-9-37
C	12	Portage	Livingston	11-9-37
C	4	Portage	Livingston	11-9-37
		Nunda	Livingston	
		Granger	Allegany	
~	_	Grove	Allegany	
C	6	Portage	Livingston	11-9-37
_		Genesee Falls	Wyoming	
C	10	Portage	Livingston	11-9-37
~		Granger	Allegany	
C	1	Grove	Allegany	11-9-37
Č	2	Grove	Allegany	11-9-37
Č	3	Grove	Allegany	11-9-37
Č	5	Grove	Allegany	11-9-37
C C C C	2 3 5 2 3	Granger	Allegany	11-9-37
Ċ	3	Granger	Allegany	11-9-37
		Grove	Allegany	

\mathbf{cs}	12	Nunda (Dalton)	Livingston
CS	1	Nunda (Nunda)	Livingston
	_	- (TIMMUA)	Livingston

YORK SCHOOL DISTRICT No. 1

Address: Retsof

Supervisory District No. 1

County: Livingston

School Referred to: YORK CENTRAL SCHOOL

Date of Meeting: December 23, 1937 Date of Designation: January 6, 1938 Began Operating: School Year 1938-39

Vote: 297 For-152 Against-0 Blank or Void

Designation: Central School District No. 1 of the Towns of York,

Leicester, Caledonia, Livingston County

The original Central School District embraced the following school districts:

			Date
rict	Town	County	Effective
7	York	Livingston	1-6-38
	Leicester	Livingston	
1	York	Livingston	1-6-38
3	\mathbf{York}	Livingston	1-6-38
6	\mathbf{York}	Livingston	1-6-38
8	\mathbf{York}	Livingston	1-6-38
9	\mathbf{York}	Livingston	1-6-38
10	\mathbf{Y} ork	Livingston	1-6-38
12		Livingston	1-6-38
11	York	Livingston	1-6-38
	Leicester	Livingston	
2		Livingston	1-6-38
	Caledonia	Livingston	
4	Leicester	Livingston	1-6-38
	York	Livingston	
	1 3 6 8 9 10 12 11	7 York Leicester 1 York 3 York 6 York 8 York 9 York 10 York 12 York 11 York Leicester 2 York Caledonia	7 York Livingston Leicester Livingston 1 York Livingston 3 York Livingston 6 York Livingston 8 York Livingston 9 York Livingston 10 York Livingston 12 York Livingston 11 York Livingston Leicester Livingston 2 York Livingston Caledonia Livingston 4 Leicester Livingston

School districts have been annexed as follows:

UF	3	Leicester	Livingston	8-15-45
UF	5	Leicester	Livingston	8-15-45
C	6	Leicester	Livingston	8-15-45
		Perry	Wyoming	
С	8	Leicester	Livingston	8-15-45
		Geneseo	Livingston	
C	10	Leicester	Livingston	8-15-45
		Perry	Wyoming	

\mathbf{cs}	1	York (York)	Livingston
\mathbf{cs}	1	Geneseo (Geneseo)	Livingston
CS	1	Mount Morris (Mount Morris)	



SCHOOL DISTRICTS

OF

MADISON COUNTY

All boundary lines and school district numbers refer to existing conditions as of July 1, 1957.

Supervisory

District

Towns

- Cazenovia, Fenner, Lenox, Lincoln, Oneida, Smithfield, Stockbridge, Sullivan
- 2 Brookfield, DeRuyter, Eaton, Georgetown, Hamilton, Lebanon, Madison, Nelson

BROOKFIELD SCHOOL DISTRICT No. 9

Address: Brookfield

Supervisory District No. 2

County: Madison

School Referred to: BROOKFIELD CENTRAL SCHOOL

Date of Meeting: December 10, 1928
Date of Designation: January 10, 1929
Began Operating: School Year 1929-30
Vote: 59 For—1 Against—0 Blank or Void

Designation: Central School District No. 9 of the Town of Brookfield,

Madison County

The original Central School District embraced the following school districts:

Dist UF C C C C C	9 16 17 22 24 27	Town Brookfield Brookfield Brookfield Brookfield Brookfield Brookfield	County Madison Madison Madison Madison Madison Madison Madison	Date Effective 1-10-29 1-10-29 1-10-29 1-10-29 1-10-29
Sch	ool di	stricts have been annexed as follows:	~	
C C C C C	15 3 18 21 14 19	Brookfield Brookfield Bridgewater Sangerfield Brookfield Brookfield Brookfield Brookfield Brookfield Hamilton	Madison Madison Oneida Oneida Madison Madison Madison Madison Madison	1-15-31 9-25-31 12-1-31 10-15-35 10-1-37 9-1-38
UF (Par C	5 rt of) 2	Brookfield Brookfield	Madison Madison	11-5-38 8-9-39
С	10	Columbus Brookfield	Chenango Madison	9-2-40

The Reorganization Plan provides for the addition of the following school district:

C	7	Brookfield (Cole Hill)	Madison
		Madison	Madison
		Hamilton	Madison

CS 9 Brookfield (Brookfield)	Madison
CS 1 Sangerfield (Waterville)	Oneida

BROOKFIELD SCHOOL DISTRICT No. 12 Address: Leonardsville

Supervisory District No. 2 County: Madison

School Referred to: LEONARDSVILLE CENTRAL SCHOOL

Date of Meeting: June 27, 1931 Date of Designation: July 15, 1931 Began Operating: School Year 1931-32

Vote: 100 For-9 Against-0 Blank or Void

Designation: Central School District No. 12 of the Towns of Brookfield,

Madison County; Plainfield, Otsego County

The original Central School District embraced the following school districts: Date

Dis	tric t	Town	County	Effective .
UF	12	Brookfield	Madison	7-15-31
C	20	Brookfield	Madison	7-15-31
č	23	Brookfield	Madison	7-15-31
Č	28	Brookfield	Madison	7-15-31
č	5	Plainfield	Otsego	7-15-31
_		Edmeston	Otsego	
C	7	Plainfield	Otsego	7-15-31
_		Edmeston	Otsego	
C	10	Plainfield	Otsego	7-15-31
Sch	nool d	istrict has been annexed as follows:		

C 6 Plainfield	Otsego	12-25-31
----------------	--------	----------

\mathbf{CS}	12	Brookfield (Leonardsville)	Madison
CS	1	Bridgewater (Bridgewater)	Oneida
CS	1	Winfield (West Winfield)	Herkimer

CAZENOVIA SCHOOL DISTRICT No. 1

Address: Cazenovia

Supervisory District No. 1

County: Madison

School Referred to: CAZENOVIA CENTRAL SCHOOL

Date of Meeting: July 24, 1929 Date of Designation: July 31, 1929 Began Operating: School Year 1929-30

Vote: 384 For-7 Against-3 Blank or Void

Designation: Central School District No. 1 of the Towns of Cazenovia,

Fenner, Nelson, Madison County

The original Central School District embraced the following school districts:

Dist	rict	Town	County	$egin{array}{c} Date \ Effective \end{array}$
UF	10	Cazenovia	Madison	7-31-29
C	2	Cazenovia	Madison	7-31-29
C	6	Cazenovia	Madison	7-31-29
C	7	Cazenovia	Madison	7-31-29
C	8	Cazenovia	Madison	7-31-29
C	9	Cazenovia	Madison	7-31-29
C	1	Cazenovia	${f Madison}$	7-31-29
		Fenner	Madison	
C	1	Nelson	${f Madison}$	7-31-29
C	4	Nelson	$\mathbf{Madison}$	7-31-29
		Cazenovia	Madison	
С	3	Fenner	$\mathbf{Madison}$	7-31-29

School districts have been annexed as follows:

C	7	Nelson	Madison	8-31-31
C	8	Fenner	Madison	10-15-31
		Cazenovia	Madison	20 20 01
\mathbf{UF}	1	Nelson	Madison	8-15-33
		Georgetown	Madison	0 20 00
C	2	Pompey	Onondaga	10-15-33
		Cazenovia	Madison	10 10 00
C	19	Pompey	Onondaga	10-15-33
		Cazenovia	Madison	10 10 00
С	20	Pompey	Onondaga	12-31-35
\mathbf{UF}	1	Fenner	Madison	8-14-37
		Sullivan	Madison	0 2 2 0 1
		Lincoln	Madison	
C	8	Nelson	Madison	8-15-38
C	2	Fenner	Madison	9-30-40
C	7	Cazenovia	Madison	11-30-40
C C C	5	Fenner	Madison	8-30-41
C	4	Fenner	Madison	9-13-41
			THEMISON	2-10- 11 7

Dis	trict	Town	County	Date Effective
С	5	Cazenovia	Madison	9-13-41
		Pompey	Onondaga	
С	6	Cazenovia	Madison	9-13-41
		Nelson	Madison	
C	4	Cazenovia	Madison	12-15-41
		Sullivan	Madison	
C	10	Pompey	Onondaga	7-5-43
UF	2	Cazenovia	Madison	7-1-44
_	_	Nelson	Madison	
C	8	Cazenovia	Madison	7-1-44

DE RUYTER SCHOOL DISTRICT No. 1

Address: De Ruyter

Supervisory District No. 2

County: Madison

School Referred to: DE RUYTER CENTRAL SCHOOL

Date of Meeting: June 17, 1931

Date of Designation: June 30, 1931

Began Operating: School Year 1931-32

Vote: 307 For-65 Against-0 Blank or Void

Designation: Central School District No. 1 of the Towns of De Ruyter,

Georgetown, Cazenovia, Nelson, Madison County; Otselic, Lincklaen, Chenango County; Cuyler, Cortland

County

C

11

Fabius

Cuyler

The original Central School District embraced the following school districts:

Dist	trict	Town	County	Da te Effective
UF	1	De Ruyter	-	**
O.F	1	Cuyler	Madison	6-30-31
		Lincklaen	Cortland	
C	9		Chenango	< 00 or
č	2 3	De Ruyter	Madison	6-30-31
00000000000000		De Ruyter	Madison	6-30-31
č	$\frac{4}{1}$	De Ruyter	Madison	6-30-31
Č		Lincklaen	Chenango	6-30-31
Č	2 6	Lincklaen	Chenango	6-30-31
Č		Lincklaen	Chenango	6-30-31
č	8	Lincklaen	Chenango	6-30-31
Č	10	Lincklaen	Chenango	6-30-31
Ċ	1	Cuyler	Cortland	6-30-31
Č	6	Cuyler	Cortland	6-30-31
Č	7	Cuyler	Cortland	6-30-31
Č	9	Cuyler	Cortland	6-30-31
Ċ	12	Cuyler	Cortland	6-30-31
C	5	De Ruyter	Madison	6-30-31
^		Georgetown	Madison	
C	6	De Ruyter	Madison	6-30-31
		Georgetown	Madison	
		Cazenovia	Madison	
_		Nelson	Madison	
C	4	Georgetown	Madison	6-30-31
		Otselic	Chenango	0 00 01
Scho	ool di	strict has been annexed as follows:		

Onondaga

Cortland

7-1-44

The Reorganization Plan provides for the following central school combination:

Distr CS	ict	Town De Ruyter (De Ruyter)	County Madison	Effective
CS	6	Truxton (Truxton)	Cortland	

EATON SCHOOL DISTRICT No. 1

Supervisory District No. 2

Address: Morrisville
County: Madison

School Referred to: MORRISVILLE EATON CENTRAL SCHOOL

Date of Meeting: May 2, 1935

Date of Designation: June 18, 1935 Began Operating: School Year 1935-36

Vote: 511 For-252 Against-0 Blank or Void

Designation: Central School District No. 1 of the Towns of Eaton, Nelson, Lebanon, Fenner, Smithfield, Stockbridge, Madi-

son County

The original Central School District embraced the following school districts:

		_		Date
Dist	trict	Town	County	Effective
${f UF}$	2	Eaton	Madison	6-18-35
\mathbf{UF}	3	Eaton	Madison	6-18-35
\mathbf{UF}	8	Eaton	Madison	6-18-35
C	4	Eaton	Madison	6-18-35
		Nelson	$\mathbf{Madison}$	
C	6	Eaton	Madison	6-18-35
_		Nelson	Madison	
C	14	Eaton	Madison	6-18-35
~	_	Nelson	Madison	
CCCCC	5	Eaton	Madison	6-18-35
Č	7	Eaton	Madison	6-18-35
Č	12	Eaton	Madison	6-1 8-35
Č	15	Eaton	Madison	6-18-35
C	11	Eaton	Madison	6-18-35
0	0	Lebanon	Madison	
CCCC	2 5	Nelson	Madison	6-18-35
Č		Nelson	Madison	6-18-35
č	6 3	Nelson	Madison	6-18-35
C	3	Nelson	Madison	6-18-35
		Eaton	Madison	
		Fenner	Madison	
С	4	Smithfield	Madison	
C	4,	Smithfield	Madison	6-18-35
		Eaton	Madison	
		Stockbridge	Madison	

School districts have been annexed as follows:

UF C C	1 5 6	Smithfield Smithfield Smithfield Lincoln	Madison Madison Madison Madison	9-10-38 9-20-38 10-16-44
		ZALICOIII	(VIAdison	

Dist	rict	Town	County	Date Effective
C	3	Fenner	Madison	11-20-46
С	6	Smithfield Fenner	Madison Madison	7-25-57
u	Ü	Smithfield	Madison	. 2001

GEORGETOWN SCHOOL DISTRICT No. 1 Address: Georgetown

Supervisory District No. 2 County: Madison

School Referred to: GEORGETOWN CENTRAL SCHOOL

Date of Meeting: December 13, 1927 Date of Designation: January 6, 1928 Began Operating: School Year 1928-29

Vote: Unanimous for proposition

Designation: Central School District No. 1 of the Towns of George-

town, Eaton, Nelson, Madison County

The original Central School District embraced the following school districts:

Dist UF C	trict 1 16	Town Georgetown Eaton Nelson	County Madison Madison Madison	Date Effective 1-6-28 1-6-28
Sch	ool d	istricts have been annexed as follows:		
С	2	Georgetown	Madison	8-15-29
C	4	Nelson	Madison	12-1-41
		Georgetown	Madison	
С	1	Lebanon	Madison	9-21-40

The Reorganization Plan provides for the following central school combination:

9-21-49

\mathbf{CS}	1	Georgetown (Georgetown)	Madison
CS	1	Otselic (South Otselic)	Chenango

HAMILTON SCHOOL DISTRICT No. 1 Address: Hamilton

Supervisory District No. 2 County: Madison

School Referred to: HAMILTON CENTRAL SCHOOL

Date of Meeting: July 9, 1926

Date of Designation: August 10, 1926
Began Operating: School Year 1926-27
Vote: 64 For—2 Against—0 Blank or Void

Designation: Central School District No. 1 of the Towns of Hamilton,

Eaton, Madison, Madison County

The original Central School District embraced the following school district:

Distri	ict	Town	County	Date Effective
UF	1	Hamilton	Madison	8-10-26
-		Eaton	Madison	
		Madison	Madison	

School districts have been annexed as follows:

C	11	Hamilton	Madison	8-20-31
č	6	Hamilton	Madison	12-15-34
č	4.	Lebanon	Madison	2-1-35
Č	$\tilde{3}$	Lebanon	Madison	8-10-37
č	10	Hamilton	Madison	11-30-40
U	10	Brookfield	Madison	

The Reorganization Plan provides for the addition of the following school districts:

C	9	Hamilton	(East Hamilton)	Madison
\mathbf{C}	15	Hamilton	(Black)	Madison
		Madison		Madison

The Reorganization Plan provides for the following central school combination:

CS	1	Hamilton	(Hamilton)	Madison
CS	$\overline{2}$	Hamilton		Madison

HAMILTON SCHOOL DISTRICT No. 2

Address: Earlville

Supervisory District No. 2

County: Madison

School Referred to: EARLVILLE CENTRAL SCHOOL

Date of Meeting: June 25, 1929

Date of Designation: September 3, 1929 Began Operating: School Year 1929-30

Vote: 269 For-37 Against-0 Blank or Void

Designation: Central School District No. 2 of the Towns of Hamilton,

Lebanon, Madison County; Sherburne, Smyrna, Che-

nango County

The original Central School District embraced the following school districts:

Dist	trict	Town	County	$egin{array}{c} Date \ Effective \end{array}$
UF	2	Hamilton	Madison	9-3-29
C	8	Lebanon	$\mathbf{Madison}$	9-3-29
C	12	Hamilton	Madison	9-3-29
C	1	Smyrna	Chenango	9-3-29
0	0	Sherburne	Chenango	
C	3	Sherburne	Chenango	9-3-29

School districts have been annexed as follows:

C	7	Lebanon	Madison	12-1-31
C	7	Smyrna	Chenango	9.1.31
C	6	Lebanon	Madison	8-1-37
C	2	Lebanon	Madison	8-1-37
UF	3	Hamilton	Madison	11-28-37

The Reorganization Plan provides for the following central school combination:

CS	2	Hamilton	(Earlville)	Madison
CS	1		(Hamilton)	Madison

INDEPENDENT CENTRAL SCHOOL DISTRICT

CANASTOTA, VILLAGE OF

LENOX SCHOOL DISTRICT No. 1

Address: Canastota

Independent Village Superintendency .

County: Madison

School Referred to: CANASTOTA CENTRAL SCHOOL

Date of Meeting: June 23, 1949
Date of Designation: June 1, 1949
Began Operating: School Year 1949-50

Vote: 882 For-95 Against-2 Blank or Void

Redesignation: Central School District No. 1 of the Towns of Lenox, (2-27-57) Lincoln, Fenner, Sullivan, Smithfield, and City of

Oneida, Madison County

				Date
Distr	ict	Town	County	$\it Effective$
IUF	9	Lenox (Canastota Village)	Madison	6-23-49
	•	Lincoln	Madison	
С	1	Lenox	Madison	6-23-49
č	$\bar{2}$	Lenox	Madison	6-23-49
č	2 3	Lenox	Madison	6-23-49
C	4	Lenox	Madison	6-23-49
č	6	Lenox	Madison	6-23-49
ŭ	Ü	Sullivan	Madison	
C	7	Lenox	Madison	6-23-49
٠	•	Oneida	Madison	
С	10	Lenox	Madison	6-23-49
,		Lincoln	Madison	
C	5	Lincoln	$\mathbf{Madison}$	6-23-49
C C	2	Lincoln	Madison	6-23-49
_	. —	Lenox	Madison	
С	1	Lincoln	Madison	6-23-49
ŭ	_	Fenner	Madison	
C	7	Fenner	Madison	6-23-49
Č	7	Smithfield	$\mathbf{Madison}$	6-23-49
_	•	Lincoln	$\mathbf{Madison}$	
		Fenner	Madison	
C	20	Sullivan	Madison	6-23-49
_		Lenox	$\mathbf{Madison}$	

MADISON SCHOOL DISTRICT No. 1 Address: Madison

Supervisory District No. 2 County: Madison

School Referred to: MADISON CENTRAL SCHOOL

Date of Meeting: December 20, 1930 Date of Designation: January 23, 1931 Began Operating: School Year 1931-32

Vote: 265 For-53 Against-0 Blank or Void

Designation: Central School District No. 1 of the Towns of Madison,

Eaton, Madison County; Augusta, Oneida County

The original Central School District embraced the following school districts:

Dist	rict	Town	County	Date Effective
UF	1	Madison	Madison	1-23-31
С	2	Madison	Madison	1-23-31
C	3	Madison	Madison	1-23-31
C	5	Madison	Madison	1-23-31
C	8	Madison	Madison	1-23-31
C	11	Madison	Madison	1-23-31
\mathbf{c}	13	Madison	Madison	1-23-31
C	10	Madison	$\mathbf{Madison}$	1-23-31
		Eaton	Madison	
C	12	Madison	Madison	1-23-31
		Augusta	Oneida	0 02

School districts have been annexed as follows:

C	3	Stockbridge	Madison	7-10-41
C	5	Augusta	Oneida -	2-15-46
\mathbf{UF}	1	Augusta	Oneida	7-1-46
UF	4	Augusta	Oneida	7-1-46
C	13	Augusta	Oneida	8-15-47
C	14	Augusta	Oneida	8-15-47
		Vernon	Oneida	0.70.31
C	11	Augusta	Oneida	6-30-57
		Stockbridge	Madison	0 00 0.
C	8	Augusta	Oneida	8-29-57
		Madison	Madison	0 2501

The Reorganization Plan provides for the addition of the following school districts:

\mathbf{UF}	7	Augusta (Oriskany Falls)	Oneida
		Marshall	Oneida
		Sangerfield	Oneida
		Madison	Madison

		-	_	Date
Dis	trict	Town	County	Effective
C	2	Augusta (McMillans Corners)	Oneida	
_		Vernon	Oneida	
		Kirkland	Oneida	
C	6	Augusta (Augusta 6)	Oneida	
_		Marshall	Oneida	
C	10	Augusta (Augusta 10)	Oneida	
_		Marshall	Oneida	

ENLARGED CITY SCHOOL DISTRICT

ONEIDA, CITY OF

ONEIDA, CITY OF

Address: Oneida

County: Madison

School Referred to: ONEIDA ENLARGED CITY SCHOOL DISTRICT

Date of Meeting: June 29, 1955

Date of Designation: July 19, 1955
Began Operating: School Year 1955-56

Vote: 680 For-469 Against-23 Blank or Void

Designation: City School District of the City of Oneida

The original Enlarged City School District embraced the following school districts:

50410	JO1 W			n
Dist	rict	Town	$Count\gamma$	Date Ffactive
	_		_	Effective
		City of	Madison	7-1-55
Č	1	City of Oneida	Madison	7-1-55
Č	2	City of Oneida	Madison	7-1-55
C C C	6	City of Oneida	Madison	7-1-55
C	3	City of Oneida	Madison	7-1-55
		Lenox	Madison	
		Verona	Oneida	
C	7	City of Oneida	Madison	7-1-55
		Lincoln	Madison	
C	11	Verona	Oneida	7-1-55
C	12	Verona	Oneida	7-1-55
		Vernon	Oneida	1-1-00
UF	8	Vernon	Oneida	7-1-55
		City of Sherrill	Oneida	. 1-00
		City of Oneida	Madison	
C	5	Lenox	Madison	7-1-55
		Verona	Oneida	
C	8	Lenox	Madison	7-1-55
		Lincoln	Madison	. 1 00
		City of Oneida	Madison	
C	4	Lincoln	Madison	7-1-55
		Lenox	Madison	1-1-00
		City of Oneida	Madison	
		one, or orioida	Madison	

STOCKBRIDGE SCHOOL DISTRICT No. 1 Address: Munnsville Supervisory District No. 1 County: Madison

School Referred to: STOCKBRIDGE VALLEY CENTRAL SCHOOL

Date of Meeting: November 29, 1927 Date of Designation: December 8, 1927 Began Operating: School Year 1928-29

District

Town

Stockbridge

Vote: 267 For-41 Against-0 Blank or Void

Redesignation: Central School District No. 1 of the Towns of Stock-(8-19-57) bridge, Smithfield, Eaton, Lincoln, City of Oneida, Madison County, Vernon, Augusta, Oneida County

The original Central School District embraced the following school districts:

Date

Effective.

12-8-27

10007

County

Madison

Madian

		Stockbridge	Madison	12-8-27
Č	2 8	Stockbridge	Madison	12-8-27
CCCC	12	Stockbridge	Madison	12-3-27
Č	6	Stockbridge	Madison	12-8-27
_		Smithfield	Madison	
С	10	Stockbridge	Madison	12-8-27
		Smithfield	Madison	
C	14	Stockbridge	Madison	12-8-27
		Smithfield	Madison	
Sch	ool di	stricts have been annexed as follows:		
С	7	Stockbridge	Madison	9-15-30
Č	13	Stockbridge	Madison	12-10-30
J	10	Oneida	Madison	
С	4.	Stockbridge	Madison	9-10-30
_	-	Oneida	Madison	
		Vernon	Oneida	
С	5	Stockbridge	Madison	8-6-43
		Vernon	Oneida	
C	10	Eaton	Madison	9-1-44
		Stockbridge	Madison	
C	15	Stockbridge	Madison	9-1-44
		Lincoln	Madison	
		Oneida	Madison	707.45
С	2	Smithfield	Madison	10-1-45
_		Stockbridge	Madison	70 4 40
C	9	Stockbridge	Madison	10-4-48
		Augusta	Oneida	
^	_	Vernon	Oneida	0.00.50
C	3	Lincoln	Madison	9-20-50
		Smithfield	Madison	

SULLIVAN SCHOOL DISTRICT No. 1

Address: Chittenango

Supervisory District No. 1

County: Madison

School Referred to: CHITTENANGO CENTRAL SCHOOL

Date of Meeting: June 30, 1949
Date of Designation: June 7, 1949
Began Operating: School Year 1949-50

Vote: 584 For-171 Against-0 Blank or Void

Designation: Central School District No. 1 of the Towns of Sullivan,

Cazenovia, Lenox, Lincoln, Madison County; Manlius.

Cicero, Onondaga County

				Date
Dist	rict	Town	County	Effective
UF	2	Sullivan	Madison	6-30-49
С	1	Sullivan	Madison	6-30-49
С		Sullivan	Madison	6-30-49
С	3 5	Sullivan	Madison	6-30-49
C	6	Sullivan	Madison	6-30-49
C	7	Sullivan	Madison	6-30-49
C	9	Sullivan	Madison	6-30-49
C	10	Sullivan	Madison	6-30-49
0000000000000	12	Sullivan	Madison	6-30-49
C	13	Sullivan	Madison	6-30-49
C	15	Sullivan	Madison	6-30-49
C	17	Sullivan	Madison	6-30-49
C	19	Sullivan	Madison	6-30-49
C	4	Sullivan	Madison	6-30-49
		Lenox	Madison	
		Lincoln	Madison	
C	11	Sullivan	Madison	6-30-49
_		Сісето	Onondaga	
C	16	Sullivan	Madison	6-30-49
_		Lenox	Madison	
C	18	Sullivan	Madison	6-30-49
_		Lenox	Madison	
C	3	Cazenovia	Madison	6-30-49
_		Sullivan	Madison	
C	14	Manlius	Onondaga	6-30-49
		Sullivan	Madison	

Note: C 8 Sullivan (Pine Plains) has been left for inclusion in proposed CS 1 DeWitt (East Syracuse), Onondaga County.

SCHOOL DISTRICTS

OF

MONROE COUNTY

All boundary lines and school district numbers refer to existing conditions as of July 1, 1957.

Supervisory District

Towns

- Brighton, Henrietta, Irondequoit, Mendon, Penfield, Perinton, Pittsford, Rush, Webster
- 2 Chili, Clarkson, Gates, Greece, Hamlin, Ogden, Parma, Riga, Sweden, Wheatland

INDEPENDENT UNION FREE SCHOOL

BRIGHTON SCHOOL DISTRICT No. 1
Independent Village Superintendency

Address: Brighton
County: Monroe

BRIGHTON, VILLAGE OF

The Reorganization Plan provides for the addition of the following school district:

District Town County Effective
UF 2 Brighton (Edmunds) Monroe
Henrietta Monroe

410

GATES SCHOOL DISTRICT No. 1

Address: Rochester

Supervisory District No. 2

County: Monroe

School Referred to: GATES CHILI CENTRAL SCHOOL

Date of Meeting: December 8, 1955

Date of Designation: November 17, 1955 Began Operating: School Year 1956-57

Vote: 1,680 For-111 Against-4 Blank or Void

Designation: Central School District No. 1 of the Towns of Gates, Chili,

Monroe County

Dist	rict	Town	County	Effective .
UF	4	Gates	Monroe	12-8-55
UF	7	Gates	Monroe	12-8-55
UF	1	Gates	Monroe	12-8-55
		Chili	Monroe	
С	2	Chili	Monroe	12-8-55
C	5	Gates	Monroe	12-8-55
C	11	Chili	Monroe	12-8-55
		Gates	Monroe	

GREECE SCHOOL DISTRICT No. 1

Address: Greece

Supervisory District No. 2

County: Monroe

School Referred to: GREECE CENTRAL SCHOOL

Date of Meeting: March 21, 1928 Date of Designation: May 9, 1928 Began Operating: School Year 1928-29

Vote: 131 For-66 Against-0 Blank or Void

Designation: Central School District No. 1 of the Town of Greece,

Monroe County

Dis	tric t	Town	County	Date Effective			
C C	3 11 16	Greece Greece	Monroe Monroe Monroe	5-9-28 5-9-28 5-9-28			
Sch	School districts have been annexed as follows:						

C 9 Greece	Monroe	10-13-47
C 5 Greece	Monroe	6-30-55
UF 15 Greece	Monroe	6-30-55

Note: Part of Common School Districts No. 4, No. 8 and No. 10 of the Town of Greece were annexed to Rochester City. The part remaining outside of the City is generally known as "tax free area."

IRONDEQUOIT SCHOOL DISTRICT No. 1

Address: Rochester

Supervisory District No. 1

County: Monroe

School Referred to: EAST IRONDEQUOIT CENTRAL SCHOOL

Date of Meeting: May 9, 1956
Date of Designation: May 18, 1954

Began Operating: School Year 1956-57

Vote: 3,638 For-3,287 Against-209 Blank or Void

Designation: Central School District No. 1 of the Town of Irondequoit,

Monroe County

District	Town	County	Effective
UF 1	Irondequoit	Monroe	5-9-56
C 2	Irondequoit	Monroe	5-9-56
C 5	Irondequoit	Monroe	5-9-56

INDEPENDENT CENTRAL SCHOOL DISTRICT

IRONDEQUOIT, VILLAGE OF

IRONDEQUOIT SCHOOL DISTRICT No. 3 Address: Rochester

Independent Village Superintendency

County: Monroe

School Referred to: IRONDEQUOIT CENTRAL SCHOOL

Date of Meeting: June 19, 1953 Date of Designation: June 4, 1953 Began Operating: School Year 1953-54

Vote: 2,264 For-230 Against-47 Blank or Void

Designation: Central School District No. 3 of the Town of Irondequoit. Monroe County

District	Town	County	Date Effective
IUF 3	Irondequoit (Irondequoit Village)	Monroe	6-19-53
C 4	Irondequoit	Monroe	6-19-53

MENDON SCHOOL DISTRICT No. 1

Address: Honeoye Falls

Supervisory District No. 1

County: Monroe

School Referred to: HONEOYE CENTRAL SCHOOL

Date of Meeting: June 29, 1949
Date of Designation: June 1, 1949
Began Operating: School Year 1949-50

Vote: 544 For-164 Against-5 Blank or Void

Designation: Central School District No. 1 of the Towns of Mendon,

Henrietta, Rush, Monroe County; Lima, Avon, Livingston

County; West Bloomfield, Victor, Ontario County

				Date
Dist	rict	Town	County	${\it Effective}$
UF	17	Mendon	Monroe	6-29-49
Č	2	Mendon	Monroe	6-29-49
č	3	Mendon	Monroe	6-29-49
0000000000	4	Mendon	Monroe	6-29-49
Č	6	Mendon	Monroe	6-29-49
Č	7	Mendon	Monroe	6-29-49
Č	9	Mendon	Monroe	6-29-49
Č	10	Mendon	Monroe	6-29-49
Č	11	Mendon	Monroe	6-29-49
Č	15	Mendon	Monroe	6-29-49
Č	16	Mendon	Monroe	6-29-49
C	1	Mendon	Monroe	6-29-49
		Henrietta	Monroe	
		Rush	Monroe	
C	12	Mendon	Monroe	6-29-49
		Rush	Monroe	
C	14	Mendon	Monroe	6-29-49
		Victor	Ontario	
C	8	Lima	Livingston	6-29-49
		Avon	Livingston	
		Mendon	Monroe	
C	8	Avon	Livingston	6-29-49
		Lima	Livingston	
		Rush	Monroe	
C	5	Lima	Livingston	6-29-49
	-	Mendon	Monroe	
		West Bloomfield	Ontario	
C	1	West Bloomfield	Ontario	6-29-49

OGDEN SCHOOL DISTRICT No. 1

Address: Spencerport

Supervisory District No. 2

County: Monroe

School Referred to: SPENCERPORT CENTRAL SCHOOL

Date of Meeting: June 17, 1949 Date of Designation: May 20, 1949 Began Operating: School Year 1949-50

Vote: 449 For-87 Against-0 Blank or Void

Designation: Central School District No. 1 of the Towns of Ogden.

Gates, Greece, Parma, Monroe County

Dis	trict	Town	County	$Date \ Effective$
C	1	Ogden	Monroe	6-17-49
CCCCC	2	Ogden	Monroe	6-17-49
C	4 , 5	Ogden	Monroe	6-17-49
C	5	Ogden	Monroe	6-17-49
C	12	Ogden	Monroe	6-17-49
C	13	Ogden	Monroe	6-17-49
		Parma	Monroe	0 21 27
C	3	Ogden	Monroe	6-17-49
		Gates	Monroe	0 1. 25
		Greece	Monroe	
C C C	3	Parma	Monroe	6-17-49
C	8	Parma	Monroe	6-17-49
C	13	Parma	Monroe	6-17-49
		Greece	Monroe	° 2. 25
_		Ogden	Monroe	
C	2	Gates	Monroe	6-17-49
_		Ogden	Monroe	V 2.1 22
C	12	Greece	Monroe	6-17-49
		Gates	Monroe	
		Ogden	 Monroe	

PARMA SCHOOL DISTRICT No. 1

Address: Hilton

Supervisory District No. 2

County: Monroe

School Referred to: HILTON CENTRAL SCHOOL DISTRICT

Date of Meeting: June 7, 1949 Date of Designation: May 3, 1949 Began Operating: School Year 1949-50

Vote: 723 For-392 Against-2 Blank or Void

Designation: Central School District No. 1 of the Towns of Parma,

Hamlin, Clarkson, Greece, Monroe County

n:	trict	Town	County	Effective
22				
UF	4	Parma	Monroe	6-7-49
		Hamlin	Monroe	
_	_	Clarkson	Monroe	
C	1	Parma	Monroe	6-7-49
C	2 5	Parma	Monroe	6-7-49
0000000		Parma	Monroe	6-7-49
С	9	Parma	Monroe	6-7-49
С	10	Parma	Monroe	6-7-49
С	11	Parma	\mathbf{Monroe}	6-7-49
С	7	Parma	Monroe	6-7-49
		Hamlin	Monroe	
С	12	Parma	Monroe	6-7-49
		Hamlin	Monroe	
С	14	Parma	\mathbf{Monroe}	6-7-4 9
		Greece	Monroe	
С	11	Hamlin	Monroe	6-7-49
C	5	Hamlin	Monroe	6-7 -4 9
		Clarkson	Monroe	
C	7	Hamlin	Monroe	6-7-49
-		Clarkson	Monroe	
С	10	Clarkson	Monroe	6-7-49
		Parma	Monroe	
C	7	Greece	Monroe	6-7-49
C	6	Greece	Monroe	6-7-49
_		Parma	Monroe	
C	13	Greece	Monroe	6-7-49
~	20	Parma	Monroe	0 . 2
		- 0-110	111011100	
Sch	ool d	istrict has been annexed as follows:		

C	14	Hamlin	Monroe	9-29-56

PENFIELD SCHOOL DISTRICT No. 1

Address: Penfield

Supervisory District No. 1

County: Monroe

School Referred to: PENFIELD CENTRAL SCHOOL

Date of Meeting: June 24, 1948
Date of Designation: May 25, 1948
Began Operating: School Year 1948-49

Vote: 207 For-55 Against-2 Blank or Void

Redesignation: Central School District No. 1 of the Towns of Penfield, (7-9-54) Perinton, Brighton, Monroe County; Walworth, Mace.

don, Wayne County

The original Central School District embraced the following school districts:

Dist	rict	Town	County	$egin{array}{c} Date \ Effective \end{array}$
UF	1	Penfield	Monroe	6-24-48
		Perinton	Monroe	0 2 2 30
C	2	Penfield	Monroe	6-24-48
C	3	Penfield	Monroe	6-24-48
C	5	Penfield	Monroe	6-24-48
С	8	Penfield	Monroe	6-24-48
С	7	Penfield	Monroe	6-24-48
		Perinton	Monroe	
C	12	Walworth	\mathbf{W} ayne	6-24-48
		Macedon	Wayne	
		Perinton	Monroe	
		Penfield	Monroe	
C I	1 1			

School district has been annexed as follows:

UF	7	Brighton Penfield	Monroe Monroe	7-1-54
		x omitora	Monroe	

INDEPENDENT CENTRAL SCHOOL DISTRICT

FAIRPORT, VILLAGE OF

PERINTON SCHOOL DISTRICT No. 1 Address: Fairport

Independent Village Superintendency County: Monroe

School Referred to: FAIRPORT CENTRAL SCHOOL

Date of Meeting: April 30, 1951 Date of Designation: April 11, 1951 Began Operating: School Year 1951-52

Vote: 653 For-450 Against-2 Blank or Void

Designation: Central School District No. 1 of the Town of Perinton, Monroe County

				Date
District		Town	County	Effective
IUF	9	Perinton (Fairport Village)	Monroe	4-30-51
C	2	Perinton	\mathbf{Monroe}	4- 30-51
Ċ	3	Perinton	Monroe	4- 30-51
Č	4	Perinton	Monroe	4-30-51
Č	5	Perinton	Monroe	4- 30-51
Č	6	Perinton	Monroe	4-30-51
Č	8	Perinton	Monroe	4-30-51
Č	10	Perinton	Monroe	4-30-51
č	$\overline{12}$	Perinton	Monroe	4-30-51
*C	11	Perinton	Monroe	4-30-51
	t of)	Macedon	Wayne	
(2 00-	,	Victor	Ontario	
		Farmington	Ontario	

^{*} Divided among CS 1 Fairport (Monroe County), CS 1 Victor (Ontario County) and CS 1 Palmyra (Wayne County).

PITTSFORD SCHOOL DISTRICT No. 1

Address: Pittsford

Supervisory District No. 1

County: Monroe

School Referred to: PITTSFORD CENTRAL SCHOOL

Date of Meeting: October 23, 1946

Date of Designation: September 30, 1946 Began Operating: School Year 1947-48

Vote: 575 For-147 Against-0 Blank or Void

Designation: Central School District No. 1 of the Towns of Pittsford,

Perinton, Mendon, Henrietta, Monroe County; Victor,

Ontario County

The original Central School District embraced the following school districts:

- .		_		Date
Dis	trict	Town	County	Effective
$\mathbf{U}\mathbf{F}$	6	Pittsford	Monroe	10-23-46
C	1	Pittsford	Monroe	10-23-46
C	4	Pittsford	Monroe	10-23-46
C	5	Pittsford	Monroe	10-23-46
C	8	Pittsford	Monroe	10-23-46
		Mendon	Monroe	
C	2	Pittsford	Monroe	10-23-46
		Mendon	Monroe	
C	3	Pittsford	Monroe	10-23-46
		Perinton	Monroe	
C	9	Pittsford	Monroe	10-23-46
		Perinton	Monroe	
C	7	Pittsford	Monroe	10-23-46
_		Henrietta	Monroe	
C	1	Perinton Perinton	Monroe	10-23-46
C	13	Mendon	Monroe	10-23-46
		Pittsford	Monroe	
		Victor	Ontario	

School district has been annexed as follows:

С	6	Brighton Pittsford Penfield	Monroe Monroe Monroe	6-26-57
			191()111.00	

RIGA SCHOOL DISTRICT No. 1

Address: Churchville

Supervisory District No. 2

County: Monroe

School Referred to: CHURCHVILLE-CHILI CENTRAL SCHOOL

Date of Meeting: June 14, 1950
Date of Designation: May 23, 1950
Began Operating: School Year 1950-51

Vote: 656 For-158 Against-1 Blank or Void

Designation: Central School District No. 1 of the Towns of Riga, Ogden,

Chili, Sweden, Monroe County

District Town County Effective UF 4 Riga Monroe 6-14-50 Ogden Monroe Monroe 6-14-50 C 1 Riga Monroe 6-14-50 C 2 Riga Monroe 6-14-50 C 3 Riga Monroe 6-14-50 C 10 Riga Monroe 6-14-50 C 7 Ogden Monroe 6-14-50 C 10 Ogden Monroe 6-14-50 C 14 Ogden Monroe 6-14-50 C 1 Chili Monroe 6-14-50 C 8 Chili Monroe 6-14-50 C 7 Chili Monroe 6-14-50 C 8 Chili Monroe 6-14-50 C 6 Chili Monroe 6-14-50 C 6 Chili Monroe 6-14-50 <t< th=""><th></th><th></th><th></th><th></th><th>Date</th></t<>					Date
Ogden Monroe Sweden Monroe C 1 Riga Monroe 6-14-50 C 2 Riga Monroe 6-14-50 C 8 Riga Monroe 6-14-50 C 10 Riga Monroe 6-14-50 C 7 Ogden Monroe 6-14-50 C 6 Ogden Monroe 6-14-50 C 10 Ogden Monroe 6-14-50 Riga Monroe 6-14-50 Monroe 6-14-50 C 1 Chili Monroe 6-14-50 C 8 Chili Monroe 6-14-50 Riga Monroe 6-14-50 Monroe 6-14-50 C 6 Chili Monroe 6-14-50 Riga Monroe 6-14-50 Monroe 6-14-50	Dist	rict	Town	County	Effective
Ogden Monroe Sweden Monroe C 1 Riga Monroe 6-14-50 C 2 Riga Monroe 6-14-50 C 8 Riga Monroe 6-14-50 C 10 Riga Monroe 6-14-50 C 7 Ogden Monroe 6-14-50 C 6 Ogden Monroe 6-14-50 C 10 Ogden Monroe 6-14-50 Riga Monroe 6-14-50 Monroe 6-14-50 C 1 Chili Monroe 6-14-50 C 8 Chili Monroe 6-14-50 Riga Monroe 6-14-50 Monroe 6-14-50 C 6 Chili Monroe 6-14-50 Riga Monroe 6-14-50 Monroe 6-14-50	TIF	4.	Riga	Monroe	6-14-50
Sweden	0.2	_	Ogden		
C 1 Riga Monroe 6-14-50 C 2 Riga Monroe 6-14-50 C 8 Riga Monroe 6-14-50 C 10 Riga Monroe 6-14-50 C 7 Ogden Monroe 6-14-50 C 6 Ogden Monroe 6-14-50 C 10 Ogden Monroe 6-14-50 Riga Monroe 6-14-50 Monroe 6-14-50 C 1 Chili Monroe 6-14-50 C 8 Chili Monroe 6-14-50 Riga Monroe 6-14-50 Monroe 6-14-50 C 6 Chili Monroe 6-14-50 Riga Monroe 6-14-50 Monroe 6-14-50			Sweden	Monroe	
C 2 Riga Monroe 6-14-50 C 8 Riga Monroe 6-14-50 C 10 Riga Monroe 6-14-50 C 5 Riga Monroe 6-14-50 C 7 Ogden Monroe 6-14-50 C 10 Ogden Monroe 6-14-50 Riga Monroe 6-14-50 Sweden Monroe 6-14-50 C 1 Chili Monroe 6-14-50 C 8 Chili Monroe 6-14-50 Riga Monroe 6-14-50 Monroe 6-14-50 Riga Monroe 6-14-50 Monroe 6-14-50	C	1			6-14-50
C 8 Riga Monroe 6-14-50 C 10 Riga Monroe 6-14-50 C 5 Riga Monroe 6-14-50 C 7 Ogden Monroe 6-14-50 C 10 Ogden Monroe 6-14-50 Riga Monroe 6-14-50 Sweden Monroe 6-14-50 C 1 Chili Monroe 6-14-50 C 8 Chili Monroe 6-14-50 C 7 Chili Monroe 6-14-50 Riga Monroe 6-14-50 Riga Monroe 6-14-50			Riga		6-14-50
Chili Monroe	č	8	Riga		6-14-50
Chili Monroe	č		Riga	Monroe	6-14-50
Chili Monroe	č			Monroe	6-14-50
Chili Monroe	č	7	Ogden		6-14-50
Chili Monroe	Č		Ogden		6-14-50
C 10 Ogden Riga Monroe Monroe 6-14-50 Monroe C 14 Ogden Monroe Monroe 6-14-50 Monroe C 1 Chili Monroe G-14-50 Monroe C 8 Chili Monroe G-14-50 Monroe C 7 Chili Monroe G-14-50 Monroe C 6 Chili Monroe Monroe Riga Monroe Monroe	_	•		Monroe	
Riga Monroe	C	10		Monroe	6-14-50
C 14 Ogden Monroe 6-14-50	_			Monroe	
Sweden Monroe	C	14	Ogden	${f Monroe}$	6-14-50
C 8 Chili Monroe 6-14-50 C 7 Chili Monroe 6-14-50 Riga Monroe C 6 Chili Monroe 6-14-50 Riga Monroe 6-14-50 Riga Monroe	_			Monroe	
Riga Monroe C 6 Chili Monroe 6-14-50 Riga Monroe	С	1	Chili	Monroe	6-14-50
Riga Monroe C 6 Chili Monroe 6-14-50 Riga Monroe	Ċ		Chili		6-14-50
Riga Monroe C 6 Chili Monroe 6-14-50 Riga Monroe	С	7		Monroe	6-14-50
C 6 Chili Monroe 6-14-50 Riga Monroe	•				
	С	6	Chili	Monroe	6-14-50
			Riga		
Ogden Monroe			Ogden	Monroe	

CITY SCHOOL DISTRICT

ROCHESTER, CITY OF

CENTRAL SCHOOL DISTRICT

RUSH SCHOOL DISTRICT No. 1

Address: Henrietta

Supervisory District No. 1

County: Monroe

School Referred to: RUSH-HENRIETTA CENTRAL SCHOOL

Date of Meeting: November 14, 1946 Date of Designation: October 2, 1946 Began Operating: School Year 1947-48

Vote: 516 For-115 Against-0 Blank or Void

Designation: Central School District No. 1 of the Towns of Rush. Henrietta, Pittsford, Brighton, Monroe County

The original Central School District embraced the following school districts:

				Date
	trict	Town	County	Effective
\mathbf{UF}	10	\mathbf{Rush}	Monroe	1Ĩ-14-46
		Henrietta	Monroe	
\mathbf{UF}	5	Henrietta	Monroe	11-14-46
C	4	Rush	Monroe	11-14-46
C	7	Rush	Monroe	11-14-46
C	9 1	Rush	Monroe	11-14-46
C	1	Rush	Monroe	11-14-46
		Henrietta	Monroe	
C	2	Rush	Monroe	11-14-46
		Henrietta	Monroe	22 22 20
C	6	Henrietta	Monroe	11-14-46
CCCCC	7	Henrietta	Monroe	11-14-46
C	8	Henrietta	Monroe	11-14-46
C	9	Henrietta	Monroe	11-14-46
C	1	Henrietta	Monroe	11-14-46
		Pittsford	Monroe	11-13-10
		Brighton	Monroe	
C	2	Henrietta	Monroe	11-14-46
		Pittsford	Monroe	11-14-40
C	3	Henrietta	Monroe	11-14-46
		Pittsford	Monroe	11-13-30
C	10	Henrietta	Monroe	11-14-46
		Brighton	Monroe	11-13-40
			1,1011100	
Sch	ool di	stricts have been annexed as follows:		
C	4	Henrietta	Monroe	10-6-54
C	4	Brighton	Monroe	4-20-55

Monroe

Monroe

4-20-55

Henrietta

SWEDEN SCHOOL DISTRICT No. 1

Address: Brockport

Supervisory District No. 2

County: Monroe

School Referred to: BROCKPORT CENTRAL SCHOOL

Date of Meeting: July 19, 1927

Date of Designation: August 17, 1927 Began Operating: School Year 1927-28

Vote: 968 For-386 Against-0 Blank or Void

Designation: Central School District No. 1 of the Towns of Sweden, Ogden, Parma, Clarkson, Monroe County; Clarendon,

Murray, Orleans County

				Date
Dist	trict	Town	County	Effective
UF	9	Sweden	Monroe	8-17-27
		Clarkson	Monroe	
С	1	Sweden	Monroe	8-17-27
С	2	Sweden	Monroe	8-17-27
CCCC	2 6	Sweden	Monroe	8-17-27
C	4	Sweden	Monroe	8-17-27
		Ogden	Monroe	
		Bergen	Genesee	
С	5	Sweden	Monroe	8-17-27
		Ogden	Monroe	
С	1	Clarkson	Monroe	8-17-27
С		Clarkson	Monroe	8-17-27
0000000	2 3 4	Clarkson	Monroe	8-17-27
С	4	Clarkson	Monroe	8-17-27
C	7	Clarkson	Monroe	8-17-27
C	8	Clarkson	Monroe	8-17-27
C	6	Clarkson	Monroe	8-17-27
		Parma	Monroe	
C	11	Ogden	Monroe	8-17-27
		Sweden	Monroe	
		Parma	Monroe	
C	3	Sweden	Monroe	8-17-27
		Clarendon	Orleans	
C	7	Sweden	Monroe	8-17-27
		Clarendon	Orleans	
C	8	Sweden	Monroe	8-17-27
		Clarendon	Orleans	
C	9	Sweden	Monroe	8-17-27
		Clarendon	Orleans	
		Clarkson	Monroe	
		Murray	Orleans	

The Reorganization Plan provides for the addition of the following school districts:

Dis	trict	Town .	County	Date Effec t ive
C	4	Hamlin (Moscow)	Monroe	
C	6	Hamlin (Hamlin Center)	Monroe	
		Clarkson	Monroe	
C	10	Hamlin (Olive Branch)	Monroe	6-30-58
		Clarkson	Monroe	

WEBSTER SCHOOL DISTRICT No. 1 Address: Webster

Supervisory District No. 1 County: Monroe

School Referred to: WEBSTER CENTRAL SCHOOL

Date of Meeting: May 26, 1948
Date of Designation: April 27, 1948
Began Operating: School Year 1948-49

Vote: 874 For-85 Against-0 Blank or Void

Designation: Central School District No. 1 of the Towns of Webster,

Penfield, Monroe County; Walworth, Ontario, Wayne

County

				Duic
Dis	trict	Town	County	Effective
UF	1	Webster	Monroe	5-26-48
-		Penfield	Monroe	
С	2	Webster	Monroe	5-26-48
Č	3	Webster	Monroe	5-26-48
Č	4	Webster	Monroe	5-26 - 48
Č	6	$\mathbf{W}_{\mathbf{e}}$ bster	Monroe	5-26 -4 8
	7	Webster	Monroe	5-26-48
C C C	8	Webster	Monroe	5-26-48
Ċ	9	Webster	Monroe	5-26-48
C	5	Webster	Monroe	5-26-48
		Penfield	Monroe	
		Ontario	\mathbf{W} ayne	
		Walworth	Wayne	
С	6	Penfield	Monroe	5-26 - 48
С	9	Penfield	Monroe	5-26-48
С	10	Penfield	Monroe	5-26-48
С	11	Penfield	Monroe	5-26-48
C	13	Penfield	Monroe	5-26-48
		Walworth	Wayne	

WHEATLAND SCHOOL DISTRICT No. 1 Address: Scottsville

Supervisory District No. 2 County: Monroe

School Referred to: WHEATLAND-CHILI CENTRAL SCHOOL

Date of Meeting: June 30, 1954
Date of Designation: June 10, 1954
Began Operating: School Year 1954-55

Vote: 525 For-158 Against-4 Blank or Void

Designation: Central School District No. 1 of the Towns of Wheatland, Chili, Monroe County; Caledonia, Livingston County

				Date	
Dis	trict	Town	County	$\it Effective$	
UF	1	Wheatland	Monroe	6-30-54	
		Chili	Monroe		
C	3	Wheatland	Monroe	6-30-54	
Ċ	5	Wheatland	Monroe	6-30-54	
C	4	Wheatland	Monroe	6-30-54	
		Caledonia	Livingston		
С	3	\mathbf{Chili}	Monroe	6-30-54	
C	4	Chili	Monroe	6-30-54	
C	10	Chili	Monroe	6-30-54	
School district has been annexed as follows:					
С	9	Chili Brighton	Monroe Monroe	10-10-55	

SCHOOL DISTRICTS

OF

MONTGOMERY COUNTY

All boundary lines and school district numbers refer to existing conditions as of July 1, 1957.

Supervisory District

Towns

- 1 Canajoharie, Minden, Palatine, Root, St. Johnsville
- 2 Amsterdam, Charleston, Florida, Glen, Mohawk

PROPOSED ENLARGED CITY SCHOOL DISTRICT

AMSTERDAM, CITY OF

AMSTERDAM, CITY OF

Address: Amsterdam County: Montgomery

School Referred to:
Date of Meeting:
Date of Designation:
Began Operating:
Vote:
Designation:

The Reorganization Plan provides for an enlarged city school district to embrace the following school districts:

		· ·	ν
nic	trict	Town	Date County Effective
		am, City of	Montgomery
	12	Amsterdam (Fort Johnson)	Montgomery
CCCCCCC	1	Amsterdam (Swart Hill)	Montgomery
C	2	Amsterdam (Cranesville)	Montgomery
\mathbf{C}	6	Amsterdam (Mannys Corners)	Montgomery
\mathbf{C}	8	Amsterdam (Crans Hollow)	Montgomery
C	9	Amsterdam (Harrowers)	Montgomery
C	11	Amsterdam (Collins Corners)	Montgomery
\mathbf{C}	4	Amsterdam (Hammondtown)	Montgomery
		Perth	Fulton
		Charlton	Saratoga
\mathbf{C}	5	Amsterdam (Hagaman)	Montgomery
		Perth	Fulton
C	7	Amsterdam (Lutheran Church)	Montgomery
		Perth	Fulton
		Mohawk	Montgomery
C	1	Mohawk (Tribes Hill)	Montgomery
-	_	Amsterdam	Montgomery
C	2	Florida (Yankee Hill)	Montgomery
Č	3	Florida (Beldens Corners)	Montgomery
Ē	4	Florida (Kline)	Montgomery
$\begin{smallmatrix}\mathbf{C}&\mathbf{C}&\mathbf{C}&\mathbf{C}&\mathbf{C}&\mathbf{C}&\mathbf{C}&\mathbf{C}&$	5	Florida (Bulls Head)	Montgomery
Č	7	Florida (Minaville)	Montgomery
č	8	Florida (Snooks Corners)	Montgomery
č	9	Florida (DeNise)	Montgomery
č	ıí	Florida (Gray)	Montgomery
č	$\hat{1}\hat{3}$	Florida (Fort Hunter)	Montgomery
č	ĩ	Florida (Scotch Bush)	Montgomery
-	•	Duanesburg	Montgomery
C	5	Glenville (Greens Corners)	Schenectady
U	J	Amsterdam	Schenectady
		Amore: Cattl	Montgome ry

CANAJOHARIE SCHOOL DISTRICT No. 1

Supervisory District No. 1

Address: Canajoharie
County: Montgomery

School Referred to: CANAJOHARIE CENTRAL SCHOOL

Date of Meeting: June 28, 1944
Date of Designation: June 5, 1944
Began Operating: School Year 1944-45

Vote: 281 For-123 Against-0 Blank or Void

Designation: Central School District No. 1 of the Towns of Canajoharie, Palatine, Root, Minden, Charleston, Mohawk, Montgomery County; Carlisle, Sharon, Schoharie County

		_		Date
Dist	rict	Town	County	Effective
UF	7	Canajoharie	Montgomery	6-28-44
UF	8	Canajoharie	Montgomery	6-28-44
UF	2	Palatine	Montgomery	6-28-44
C	1	Canajoharie	Montgomery	6-28-44
С	2	Canajoharie	Montgomery	6-28-44
ccccc	3	Canajoharie	Montgomery	
C	9	Canajoharie	Montgomery	6-28-44
C	10	Canajoharie	Montgomery	6-28-44
C	4	Canajoharie	Montgomery	6-28-44
		Root	Montgomery	
С	5	Canajoharie	Montgomery	6-28-44
		Root	Montgomery	
C	13	Canajoharie	Montgomery	6-28-44
		Minden	Montgomery	
C	14	Canajoharie	Montgomery	6-28-44
		Minden	Montgomery	
C C C	1	Palatine	Montgomery	6-28-44
C	10	Palatine	Montgomery	
С	5	Palatine	Montgomery	6-28-44
		Mohawk	Montgomery	
C	12	Palatine	Montgomery	6-28-44
_		Mohawk	Montgomery	
CCCCCC	2	Root	Montgomery	6-28-44
Ç	4	Root	Montgomery	6-28-44
Ç	5	Root	Montgomery	6-28-44
Ç	8	Root	Montgomery	
Ç	11	Root	Montgomery	6-28-44
С	1	Root	Montgomery	6-28-44
_		Canajoharie	Montgomery	
С	9	Root	Montgomery	6-28-44
		Charleston	Montgomery	-
		Carlisle	Schoharie	

District	Town	County	Date Effective
C 12	Root Canajoharie	Montgomery Montgomery	6-28-44
C 13	Sharon Root Charleston	Schoharie Montgomery Montgomery	6-28-44

The Reorganization Plan provides for the addition of the following school district:

C	10	Root (Bonesteel)	Montgomery
		Carlisle	Schoharie

GLEN SCHOOL DISTRICT No. 1

Supervisory District No. 2

Address: Fonda County: Montgomery

School Referred to: FONDA-FULTONVILLE CENTRAL SCHOOL

Date of Meeting: June 29, 1953

Date of Designation: June 10, 1953 Began Operating: School Year 1953-54

Vote: 527 For-510 Against-21 Blank or Void

Designation: Central School District No. 1 of the Towns of Glen, Mohawk, Charleston, Root, Palatine, Montgomery

County; Carlisle, Esperance, Schoharie County; Johns-

town, Fulton County

				Date
Dist	rict	Town	County	Effective
UF	4	Glen	Montgomery	6-29-53
\mathbf{UF}	6	Mohawk	Montgomery	6-29-53
C	1	Glen	Montgomery	6-29-53
000000	5	Glen	Montgomery	6-29-53
C	б	Glen	Montgomery	6-29-53
C	8	Glen	Montgomery	6-29-53
C	9	Glen	Montgomery	6-29-53
C	2	Glen	Montgomery	6-29-53
		Charleston	Montgomery	
C	7	Glen	Montgomery	6-29-53
		Charleston	Montgomery	
С	3	Glen	Montgomery	6-29-53
		Root	Montgomery	
C C C C	2	Mohawk	Montgomery	6-29-53
C	4.	Mohawk	Montgomery	6-29-53
С	5	Mohawk	Montgomery	6-29-53
C	10	Mohawk	Montgomery	6-29-53
C	11	Mohawk	Montgomery	6-29-53
		Palatine	Montgomery	
C C	12	Mohawk	Montgomery	6-29-53
С	7	Mohawk	Montgomery	6-29-5 3
		Johnsto wn	Fulton	
C	9	Mohawk	Montgomery	6-29-53
		Palatine	Montgomery	
C	2	Charleston	Montgomery	6-29-53
Ç	7	Charleston	Montgomery	6-29-53
C	8	Charleston	Montgomery	6-29-53
C	10	Charleston	Montgomery	6-29-53
С	1	Charleston	Montgomery	6-29-53
		Root	Montgomery	

				Date
Dist	trict	Town	County	$\it Effective$
С	4	Charleston Carlisle Esperance	Montgomery Schoharie Schoharie	6-29-53
С	5	Charleston Esperance	Montgomery Schoharie	6-29-53
С	9	Charleston Glen	Montgomery Montgomery	6-29-53
C	3	Root	Montgomery	6-29-53
С	6	Root Glen	Montgomery Montgomery	6-29-53

MINDEN SCHOOL DISTRICT No. 1

Supervisory District No. 1

Address: Fort Plain
County: Montgomery

School Referred to: FORT PLAIN CENTRAL SCHOOL

Date of Meeting: June 28, 1951
Date of Designation: June 8, 1951
Began Operating: School Year 1951-52

Vote: 562 For-463 Against-5 Blank or Void

Designation: Central School District No. 1 of the Towns of Minden,

Palatine, Canajoharie, Montgomery County; Danube,

Herkimer County; Ephratah, Fulton County

GIDE				Date
Dist	rict	Town	County	Effective
UF	14	Minden	Montgomery	6-28-51
-		Canajoharie	Montgomery	
UF	3	Palatine	Montgomery	6-28-51
C	3	Minden	Montgomery	6-28-51
C	4	Minden	Montgomery	6-28-51
C	7	Minden	Montgomery	
C	10	Minden	Montgomery	6-28-51
		Canajoharie	Montgomery	
C	11	Minden	Montgomery	6-28-51
C	12	Minden	Montgomery	6-28-51
C	15	Minden	Montgomery	
C	17	Minden	Montgomery	
C	5	Minden	Montgomery	6 <i>-</i> 28-51
		Danube	Herkimer	
C	6	Minden	Montgomery	`6-28-51
		Danube	Herkimer	
C	4	Palatine	Montgomery	6-28-51
C	6	Palatine	Montgomery	
C C C	8	Palatine	Montgomery	
C	7	Palatine	Montgomery	6-28-51
		Ephratah	Fulton	
C	8	Danube	Herkimer	6-28-51
		Minden	Montgomery	

ST. JOHNSVILLE SCHOOL DISTRICT No. 2 Address: St. Johnsville

Supervisory District No. 1

County: Montgomery

School Referred to: ST. JOHNSVILLE CENTRAL SCHOOL

Date of Meeting: April 30, 1942 Date of Designation: August 31, 1942 Began Operating: School Year 1942-43

Vote: 409 For-77 Against-10 Blank or Void

Designation: Central School District No. 2 of the Towns of St. Johnsville, Palatine, Minden, Montgomery County; Oppenheim, Ephratah, Fulton County; Manheim, Herkimer County

The original Central School District embraced the following school districts:

			Date
District	Town	County	Effective
UF 2	St. Johnsville	Montgomery	8-31-42
C 3	St. Johnsville	Montgomery	8-31-42
C 7	St. Johnsville	Montgomery	8-31-42
C 8	St. Johnsville	Montgomery	8-31-42
	Palatine	Montgomery	
	Oppenheim	Fulton	
	Ephratah	Fulton	
$egin{array}{ccc} C & 1 \\ C & 2 \\ \end{array}$	Minden	Montgomery	8-31-42
C 2	Minden	Montgomery	8-31-42
C 11	Palatine	Montgomery	8-31-42
_	St. Johnsville	Montgomery	
C 1	Manheim	Herkimer	8-31-42
_	St. Johnsville	Montgomery	
C 4	Oppenheim	Fulton	8-31- 42
(Part of)		Montgomery	
CS 1	Oppenheim	Fulton	8-31 -42
(Part of)	Ephratah	Fulton	
	Stratford	Fulton	
	St. Johnsville	Montgomery	
	Manheim	Herkimer	


School districts have been annexed as follows:

C	1	Danube	Herkimer	.9-15-44
C	3	Danube	Herkimer	8-1-45

The Reorganization Plan provides for the addition of the following school districts:

District	Town	County Effective
C 10	Ephratah (Ephratah)	Fulton
u	Johnstown (Fulton
	Palatine	Montgomery
C 12	Ephratah (Edwards)	Fulton

Note: C 10 Florida (Millers Corners) has been left for inclusion in CS 1 Duanesburg, Schenectady County.



SCHOOL DISTRICTS

\mathbf{OF}

NASSAU COUNTY

All boundary lines and school district numbers refer to existing conditions as of July 1, 1957.

Supervisory District

Towns

- North Hempstead, Oyster Bay 1
- Hempstead 2

HEMPSTEAD SCHOOL DISTRICT No. 10 Independent Village Superintendency

Address: Baldwin

County: Nassau

BALDWIN, VILLAGE OF

INDEPENDENT UNION FREE SCHOOL DISTRICT

HEMPSTEAD SCHOOL DISTRICT No. 3 Address: East Meadow Independent Village Superintendency County: Nassau

EAST MEADOW, VILLAGE OF

INDEPENDENT UNION FREE SCHOOL DISTRICT

HEMPSTEAD SCHOOL DISTRICT No. 19 Address: East Rockaway Independent Village Superintendency County: Nassau

EAST ROCKAWAY, VILLAGE OF

INDEPENDENT UNION FREE SCHOOL DISTRICT

OYSTER BAY SCHOOL DISTRICT No. 22 Address: Farmingdale Independent Village Superintendency County: Nassau

FARMINGDALE, VILLAGE OF

(Towns of Oyster Bay, Nassau County and Babylon, Suffolk County)

HEMPSTEAD SCHOOL DISTRICT No. 9 Independent Village Superintendency

Address: Freeport County: Nassau

FREEPORT, VILLAGE OF

The Reorganization Plan provides for the following combination:

> Date Effective

District HIF

Town

County Hempstead (Freeport Village)

Nassau

Hempstead (Roosevelt)

Nassau

INDEPENDENT UNION FREE SCHOOL DISTRICT

HEMPSTEAD SCHOOL DISTRICT No. 18 Independent Village Superintendency

Address: Garden City County: Nassau

GARDEN CITY, VILLAGE OF

CITY SCHOOL DISTRICT

Address: Glen Cove

County: Nassau

GLEN COVE, CITY OF

INDEPENDENT UNION FREE SCHOOL DISTRICT

NORTH HEMPSTEAD SCHOOL DISTRICT No. 7

Address: Great Neck

Independent Village Superintendency

County: Nassau

GREAT NECK, VILLAGE OF

HEMPSTEAD SCHOOL DISTRICT No. 1
Independent Village Superintendency

Address: Hempstead County: Nassau

HEMPSTEAD, VILLAGE OF

INDEPENDENT UNION FREE SCHOOL DISTRICT

OYSTER BAY SCHOOL DISTRICT No. 17
Independent Village Superintendency

Address: Hicksville

County: Nassau

HICKSVILLE, VILLAGE OF

INDEPENDENT UNION FREE SCHOOL DISTRICT

HEMPSTEAD SCHOOL DISTRICT No. 15
Independent Village Superintendency

Address: Lawrence County: Nassau

LAWRENCE, VILLAGE OF

INDEPENDENT UNION FREE SCHOOL DISTRICT

HEMPSTEAD SCHOOL DISTRICT No. 5
Independent Village Superintendency

Address: Levittown

County: Nassau

LEVITTOWN, VILLAGE OF

CITY SCHOOL DISTRICT

Address: Long Beach County: Nassau

LONG BEACH, CITY OF

INDEPENDENT UNION FREE SCHOOL DISTRICT

HEMPSTEAD SCHOOL DISTRICT No. 20 Independent Village Superintendency

Address: Lynbrook County: Nassau

LYNBROOK, VILLAGE OF

INDEPENDENT UNION FREE SCHOOL DISTRICT

HEMPSTEAD SCHOOL DISTRICT No. 12 Independent Village Superintendency

Address: Malverne County: Nassau

MALVERNE, VILLAGE OF

INDEPENDENT UNION FREE SCHOOL DISTRICT

NORTH HEMPSTEAD DISTRICT No. 6
Independent Village Superintendency

Address: Manhasset County: Nassau

MANHASSET, VILLAGE OF

OYSTER BAY SCHOOL DISTRICT No. 23 Address: Massapequa Independent Village Superintendency County: Nassau

MASSAPEQUA, VILLAGE OF

INDEPENDENT UNION FREE SCHOOL DISTRICT

NORTH HEMPSTEAD SCHOOL DISTRICT No. 10 Address: Mineola Independent Village Superintendency County: Nassau

MINEOLA, VILLAGE OF

INDEPENDENT UNION FREE SCHOOL DISTRICT

HEMPSTEAD SCHOOL DISTRICT No. 11 Address: Oceanside Independent Village Superintendency County: Nassau

OCEANSIDE, VILLAGE OF

The Reorganization Plan provides for the following combination:

Date
District Town County Effective
IUF 11 Hempstead (Oceanside Village) Nassau

C 31 Hempstead (Island Park) Nassau

NORTH HEMPSTEAD SCHOOL DISTRICT No. 4

Address: Port Washington

Independent Village Superintendency

County: Nassau

PORT WASHINGTON, VILLAGE OF

INDEPENDENT UNION FREE SCHOOL DISTRICT

HEMPSTEAD SCHOOL DISTRICT No. 21 Address: Rockville Centre Independent Village Superintendency County: Nassau

ROCKVILLE CENTRE, VILLAGE OF

INDEPENDENT UNION FREE SCHOOL DISTRICT

NORTH HEMPSTEAD SCHOOL DISTRICT No. 3 Address: Roslyn Independent Village Superintendency County: Nassau

ROSLYN, VILLAGE OF

INDEPENDENT UNION FREE SCHOOL DISTRICT

HEMPSTEAD SCHOOL DISTRICT No. 2
Independent Village Superintendency

Address: Uniondale County: Nassau

UNIONDALE, VILLAGE OF

NORTH HEMPSTEAD SCHOOL DISTRICT No. 1

Address: Westbury

Independent Village Superintendency

County: Nassau

WESTBURY, VILLAGE OF

INDEPENDENT UNION FREE SCHOOL DISTRICT

HEMPSTEAD SCHOOL DISTRICT No. 27 Address: West Hempstead Independent Village Superintendency County: Nassau

WEST HEMPSTEAD, VILLAGE OF

INDEPENDENT UNION FREE SCHOOL DISTRICT
HEMPSTEAD SCHOOL DISTRICT No. 14
Independent Village Superintendency
County: Nassau

WOODMERE, VILLAGE OF

UNION FREE SCHOOL DISTRICTS

THE FOLLOWING ARE GROWING RAPIDLY. THE REORGANIZATION PLAN PROVIDES THAT THE STATUS OF EACH SHOULD BE LEFT FOR FUTURE DETERMINATION TO SEE IF THE NUMBER OF PUPILS BECOMES SUFFICIENT AND RESOURCES ARE AVAILABLE FOR A SATISFACTORY K-12 PROGRAM.

Dist	rict	Town	County
UF	2	North Hempstead (East Williston)	Nassau
ŪF	9	North Hempstead (Williston Park)	Nassau
UF	11	North Hempstead (Carle Place)	Nassau
UF	15	Oyster Bay (Jericho)	Nassau
UF	18	Oyster Bay (Plainedge)	Nassau
UF	21	Oyster Bay (Bethpage)	Nassau
UF	б	Hempstead (Seaford)	Nassau
\mathbf{UF}	23	Hempstead (Wantagh)	Nassau
UF	26	Hempstead (Island Trees)	Nassau

CENTRAL HIGH SCHOOL DISTRICTS

HEMPSTEAD SCHOOL DISTRICT No. 1 VALLEY STREAM CENTRAL HIGH SCHOOL

District	Town	County	$egin{array}{c} Date \ Effective \end{array}$
UF 13	Hempstead	Nassau	5-5-25
UF 24	Hempstead	Nassau	5-5-25
UF 30	Hempstead	Nassau	10-21-25

HEMPSTEAD SCHOOL DISTRICT No. 2

SEWANHAKA CENTRAL HIGH SCHOOL

		Date
Town	County	Effective
Hempstead	Nassau	6-1-26
	Nassau	6-1-26
	Nassau	6-1-26
	Nassau	
North Hempstead	Nassau	6-1-26
Hempstead	Nassau	
	Hempstead Hempstead Hempstead North Hempstead North Hempstead	Hempstead Nassau Hempstead Nassau Hempstead Nassau North Hempstead Nassau North Hempstead Nassau North Hempstead Nassau

HEMPSTEAD SCHOOL DISTRICT No. 3

WELLINGTON C. MEPHAM CENTRAL HIGH SCHOOL

District	Town	County	Date Effective
UF 4	Hempstead	Nassau	9-25-34
UF 7	Hempstead	Nassau	9-25-34
UF 25	Hempstead	Nassau	9-25-34
UF 29	Hempstead	Nassau	9-25-34

The Reorganization Plan provides that the above Central High School Districts and their component districts should be left for more study with a view to single unit of administration.

INDEPENDENT CENTRAL SCHOOL DISTRICT

OYSTER BAY SCHOOL DISTRICT No. 2 Address: Syosset

Independent Village Superintendency County: Nassau

School Referred to: LOCUST GROVE-SYOSSET-WOODBURY CENTRAL SCHOOL

Date of Meeting: June 22, 1954
Date of Designation: May 27, 1954
Began Operating: School Year 1954-55

Vote: 1,084 For-50 Against-15 Blank or Void

Designation: Central School District No. 2 of the Town of Oyster Bay,

Nassau County

District	Town	County	Effective
UF 12	Oyster Bay	Nassau	6-22-54
UF 13	Oyster Bay	Nassau	6 - 22-5 4
UF 14	Oyster Bay	Nassau	6 -22-54

OYSTER BAY SCHOOL DISTRICT No. 3 Address: Locust Valley

Supervisory District No. 1 County: Nassau

School Referred to: LOCUST VALLEY CENTRAL SCHOOL

Date of Meeting: May 4, 1957

Date of Designation: March 29, 1957

Began Operating:*

Vote: 1,864 For-519 Against-39 Blank or Void

Designation: Central School District No. 3 of the Town of Oyster Bay,

Nassau County

Dist	rict	Town	County	Date Effective
\mathbf{UF}	3	Oyster Bay	Nassau	5-4-57
\mathbf{UF}	4	Oyster Bay	Nassau	5-4-57
\mathbf{UF}	6	Oyster Bay	Nassau	5-4-57

^{*} This Centralization is presently being contested in two separate court proceedings. There is a stay order in effect which will stop all further operations after election of "Board."